# NOTICE

This scan only represents the application as filed. The information contained herein meets the requirements of K.A.R. 5-3-1 or K.A.R. 5-5-1, and has been found acceptable for filing in the office of the Chief Engineer. The application should not be considered to be a complete application as per K.A.R. 5-3-1b or K.A.R. 5-5-2a.

Submit completed application to: Kansas Department of Agriculture **Division of Water Resources** Field Office for your area. Call for address:

> Topeka -- (785) 296-5733 Stafford -- (620) 234-5311 Stockton -- (785) 425-6787 Garden City -- (620) 276-2901 http://agriculture.ks.gov/dwr

## **DWR FIELD OFFICE APPLICATION FOR APPROVAL** TO CHANGE THE PLACE OF **USE AND/OR THE** POINT OF DIVERSION



STATE OF KANSAS

Filing Fee Must Accompany the Application, K.S.A. 82a-708b(b), as amended. Fee Schedule is on the third page of this application form.

Paragraph Nos. 1, 2, 3 & 5 must be completed. Complete all other applicable portions. If change in point of diversion is greater than 100 feet, or if place of use will be changed, include a topographic map or detailed plat showing the authorized and proposed point(s) of diversion and/or place of use. 9:20 AM MAR 14 2019

					F	-ile No	. <u>7461</u>	- 76	541	· · · · · ·	o" "o dite	igineu Shidi		1	Ga DIVISIO	rden Cit	y Field O	ffice SOURCES
. Er	Application is h	ereby r	nade f	or app	roval o	of the C	hief E	nginee	er to ch	nange	the (ch	neck or	ne or b	oth):				
					🗆 P	lace o	f Use		$\boxtimes$	Point	of Dive	ersion						
	under the wate	r right v	vhich is	s the s	ubject	of this	applic	ation i	n acco	ordance	e with	the cor	ndition	s desc	ribed I	below.		44
	The source of	supply i	s:		ß	Ground	water			Surfa	ce wat	er						
	Name and add PO BOX 998			in the second second	A CONTRACTOR		12112		998		व्य हिन्द् ज्याप्र						no	i er Torres To
	Phone Number							Email		ss:			en en el Los	-			ан <u>а</u> ны, 	70
	Name and add	ress of	Water	Use C	orresp	onden											101. V LV	
	Phone Number	: (	)					Email	addres	ss:	English	Side		- Section of the section of the sect	e da mana		al si na sine	
	The presently a	authoriz	ed pla	ce of u	se is:													
	Our on of I and	NA	AME:	1			<u>ит-т</u>									1. 1. m. 1.		
	Owner of Land													,				
		ADDRI			ach au	nnlomo			neces	Salv.								
	(If there is more the	ADDRI	andov	vner, at	tach su	ippleme						1					1	1977 - 1
	(If there is more t	ADDRI	e landow NE	vner, att E¼			NV	V1⁄4				V1/4	051/		677.111	=1/4	051/	TOTAL
	(If there is more t	ADDRI	e landow NE	vner, att Ξ¼	tach su SE¼	NE <sup>1</sup> /4		V¼					SE¼	NE¼	SE NW¼	1 1. A.	SE¼	
	(If there is more t	ADDRI	e landow NE	vner, att E¼			NV	V1⁄4					SE¼	NE¼	677.113	1 1. A.	SE¼	

ADDRESS:

(If there is more than one landowner, attach supplemental sheets as necessary.)

	Twp. Ra		1.1		Sec. Inst.	NE	=1/4	- 11 <sup>10</sup> 1		NV	V1⁄4	de la constante	2	SV	V1⁄4		$\chi_{2} \in \mathbb{C}^{1}$	SE	1/4		TOTAL
Sec.		Range	NE1/4	NW1/4	SW1/4	SE1/4	NE <sup>1</sup> ⁄ <sub>4</sub>	NW1/4	SW1/4	SE%	NE¼	NW1/4	SW1/4	SE¼	NE <sup>1</sup> ⁄ <sub>4</sub>	NW1⁄4	SW1/4	SE¼	ACRES		
		Lidf, 1 Declar Sale	AST.		6.4 · · ·	100	104		/		111			100				13 Y -			
Contra Pro-	1.000			100		10	11.1			- 00	151.36	10101	ILLIO S	exer hi	Digail	NYE I I		R. No. of	e de la la		
100	36.5			TRUE D		ank-c	ditte.		7-55					e dinake					1.1.1.1		

For Office Use Only: Code

Receipt Date 3-14-19 Check # 129166

Fee \$ 200.00 TR #\_

Presently author	ized point of	diversion:	0 111 10	14	i je bie	Lange Loria
One in the	NE	Quarter of the	NE	Quarter of the	SE	Quarte
				South, Range		
				feet West of S		
				Depth of well		
				feet North 700.		
				] No change, point better d		
				d or if existing point is		
and the second se				Quarter of the		
				South, Range		
				1296 feet West of S		
				Proposed well depth		
				ts that will use this point		
a produce a seto					nille de la statistica por la Statistica	
Presently author						
One in the	THURSDAY	Quarter of the	1. 198 . St	Quarter of the		Quarte
of Section	Jan Barris	, Township		South, Range	Article Street	(E/W
in	Cou	inty, Kansas,	feet North	feet West of S	Southeast corne	er of section.
Authorized Rate _	والتجار والم	Authorized Quantity		Depth of well	(fe	et)
(DWR use only:	Computer ID	No G	PS	feet North	feet W	est)
This point will no	t be changed	This point will be chan	ged as follows:	] No change, point better de	escribed with GP	S as follows:
Proposed point of	of diversion: (	Complete only if char	nge is requeste	d or if existing point is	better describ	ed by GPS)
One in the		Quarter of the		Quarter of the		Quarte
				South, Range		
				feet West of S		
				Proposed well depth		
				ts that will use this point		Volumet-
The change(s) (was <u>ASAP</u> If the point of divers (a) What are you g <u>PLUG</u>	s)(will be) comp sion is a well: going to do with		100			
	gement District es	recommendation attach	ed? 200		++++	200
Assisted by MM			- 300	200 100 0	100 200	300
feet but within 2,640 a topographic map sources, show all w of the proposed po addresses of the ov names and addre	<u>D feet</u> of the exist o or aerial phy rells (including o bint of diversion wners. For sur esses of the	ill be relocated <u>more than</u> sting point of diversion, a otograph. For ground domestic) within one-hal and the names and m face water sources, sho landowner(s) one-half pstream from your pro	attach 13b.If the p water of the f mile diagra ailing divers w the <b>above</b> mile <b>divers</b>	South proposed point of diversion e existing point of diversi am shown above in rel- sion. (PLEASE NOTE: e represents the pre sion.)	n will be relocate on, indicate its ation to the ex The "X" in cen	d <u>within 300 fe</u> location on t xisting point t <b>er of diagr</b> a

- 14. If the proposed groundwater point of diversion is 300 or fewer feet from the existing point of diversion, complete the following:
  - (a) Does the undersigned represent all owners of the currently authorized place(s) of use identified in this application? 1 Yes No No (If no, all owners must sign this application.)
  - (b) Will the ownership interest of any owner of the currently authorized place(s) of use identified in this application be adversely affected if this application is approved as requested? 2 Yes
    - No No (If yes, all owners must sign this application.)
  - (c) If this application is not approved expeditiously, will there be substantial damage to property, public health or safety? Yes □ No (If no, all owners must sign this application.)

If the application proposes a surface water change in point of diversion, a groundwater change in point of diversion greater than 300 feet, or a change in place of use, the application must be signed by all owners of the currently authorized place of use, or their duly authorized agent (attach notarized statement authorizing representation).

I hereby verify, being first duly sworn upon my oath or affirmation and under penalty of perjury, that I am of lawful age and the owner, the spouse of the owner, or a duly authorized agent of the owner(s) to make this application on their behalf, in regards to the water right(s) to which this application pertains. I further verify that the statements contained in this application are true, correct and complete. th

in sources in the
Stan Street at 17
i dati i con e i con
with
ne this <u>I</u> day
ologi and the Mindowskin Mindowski (1996) Constantion (1997) Constantion (1997)
r

ONLY COMPLETE APPLICATIONS WILL BE PROCESSED. To be complete, all of the applicable portions of the application form must be completed with accurate information; maps, if necessary, must be included; signatures of all the appropriate owners' must be affixed to the application and notarized; and the appropriate fee must be paid.

## FEE SCHEDULE

Each application to change the place of use or the point of diversion under this section shall be accompanied by the application fee set forth in the schedule below: Make checks payable to: Kansas Department of Agriculture

(1)	Application to change a point of diversion 300 feet or less	\$100
(2)	Application to change a point of diversion more than 300 feet	\$200
(3)	Application to change the place of use	\$200

## SUMMARY ORDER APPROVING APPLICATION FOR CHANGE AND IMPOSING CONDITIONS

This Summary Order is issued under authority of K.S.A. 82a-708b, as amended, and K.A.R. 5-5-1, *et seq.* and other applicable provisions of the *Kansas Water Appropriation Law, K.S.A. 82a-701 et. seq.*, and rules and regulations promulgated thereunder, With the exception of those conditions expressly contained herein, this Summary Order does not change the terms, conditions and limitations of File No. <u>7641</u>

- 1. A change application was received on <u><u>March</u> <u>14</u>, <u>2019</u> requesting that the place of use and / or point of diversion authorized under the above-referenced file number be changed as described in the application.</u>
- 2. On and after the effective date of this summary order, the authorized place(s) of use shall be located substantially as shown on the topographic map accompanying the application to change the place of use. Applicable Not Applicable
- 3. The change in point of diversion shall not impair existing rights and shall be limited to the same source or sources of water as previously authorized. The point of diversion authorized by this summary order shall be located within a \_\_\_\_\_\_ foot radius of the authorized point(s) of diversion. Applicable
- 4. The point(s) of diversion described herein is administratively corrected to be more accurately described using the Global Positioning System (GPS), as described in the application. 

  Applicable 
  Not Applicable
- 5. The point(s) of diversion authorized herein shall not actually be located more than \_\_\_\_\_\_ feet from the previously authorized point(s) of diversion. \_\_\_\_\_ Applicable \_\_\_\_ Not Applicable
- 6. As required by K.A.R. 5-3-5d, if the works for diversion is a well with a diversion rate of 100 gallons per minute or more, a tube or other device suitable for making water level measurements shall be installed, operated and maintained in accordance with K.A.R. 5-6-13. 
  Applicable
  Not Applicable
- 7. The owner of the authorized place(s) of use shall properly install an acceptable water flow meter on or before December 31, 20\_\_\_\_\_, or before the first use of water, whichever occurs first. The water flow meter shall be installed, operated and maintained in accordance with K.A.R. 5-1-4 through 5-1-12. As required by K.S.A. 82a-732, as amended, and K.A.R. 5-3-5e, the owner shall maintain records and report the reading of the water flow meter and the total quantity of water diverted annually to the Chief Engineer by March 1 following the end of each calendar year.
- 8. Installation of the works for diversion of water shall be completed on or before December 31, 20\_\_\_\_\_, or within any authorized extension of time. By March 1, 20\_\_\_\_\_ the applicant shall notify the Chief Engineer that construction of the works for diversion has been completed, on the form provided by the Chief Engineer, as required by K.A.R. 5-8-4e.
- 9. The completed well log shall be submitted with the required notice.

able 🗌 Not Applicable

- 10. All diversion works into which any type of chemical or other foreign substance will be injected into the water shall be equipped with an in-line, automatic, quick-closing check valve capable of preventing pollution of the source of the water supply. The check valve(s) shall be installed, operated and maintained in accordance with K.A.R. 5-3-5c. Applicable Not Applicable
- 11. Additional Conditions are attached. 
  Yes No
- 12. In accordance with K.S.A. 82a-708a, as amended, and K.A.R. 5-5-14, all of the owners of the authorized place(s) of use of water appropriated under the above-referenced file number are responsible for compliance with its terms, conditions and limitations, as amended and/or supplemented by this Summary Order, and with applicable provisions of the Kansas Water Appropriation Law and the Rules and Regulations promulgated thereunder. Failure to comply with these provisions may result in civil penalties pursuant to K.S.A. 82a-737, as amended, and/or the suspension or revocation and dismissal of the water or appropriation right or any other enforcement actions authorized by law.

## Administrative Appeal and Effective Date of Order

If you are aggrieved by this order, pursuant to K.S.A. 82a-1901, you may request an evidentiary hearing before the Chief Engineer or request administrative review by the Secretary of Agriculture. A request for hearing by the Chief Engineer must be filed within **15 days** of service of this Order and a request for administrative review by the Secretary must be filed within **30 days** pursuant to K.S.A. 77-531. Any request for administrative review must state a basis for review pursuant to K.S.A. 77-527. File any request with Kansas Department of Agriculture, Legal Division, **1320 Research Park Drive, Manhattan, KS 66502.** Failure to timely request a hearing or review may preclude review under the Kansas Judicial Review Act.

For Use by Register of Deeds

(Print Name):	esignee of the Chief Engineer s - Kansas Department of Agriculture
Date of Issuance:	and the second
State of Kansas	)
County of	) SS )
Acknowledged before me on	
by	
Signature:	
My commission expires:	
	(Notary Seal)


FOR OFFICE USE ONLY

APPLICATION APPROVED AND

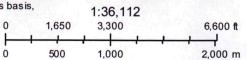
SUMMARY ORDER ISSUED

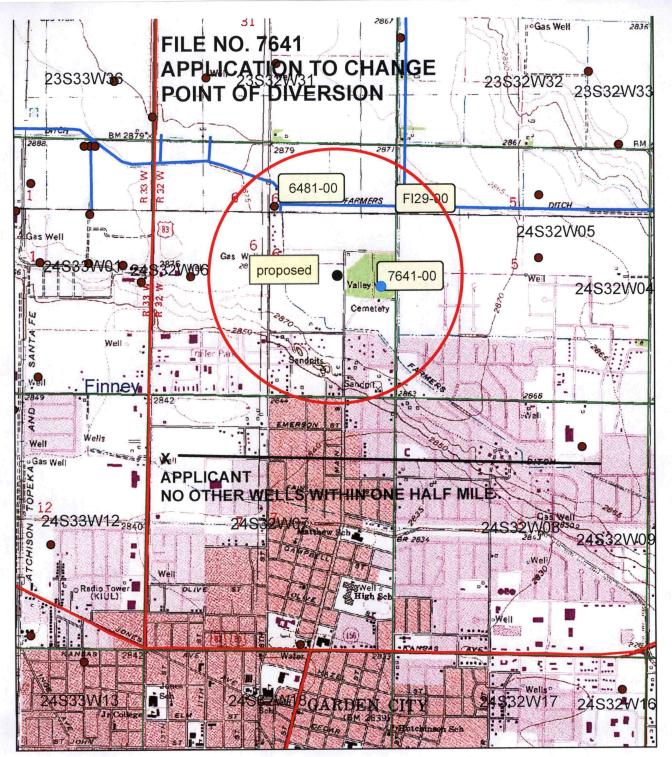
3795 W. Jones Av Garden City, KS 6 PH: 620-277-2389		Hy,	dro esources	Garden City, KS 67846 Fax: 620-277-0224
Customer Name: Street Address:	Garden City 1	Nater Department	WO#: <u>۱۹۶۹ ۶</u> Test #: ۱	E LOG: Yes
City, State:	- Oursetern et a	Section: 6	Driller: Dale Gu. Township: 24	Pange: as
County: <u>Finney</u> Location:	Quarter: <u>NE</u>		GPS: N37.99683 W100.8	Range: <u>32</u>
Rig #: 10002	2	Elevation: 2873	Static WL: 135' Proposed Well Depth	_Estimated?

		Footage		
%	From	Pay	То	Description of Strata
	0	1 3 4 10	2	Top Soil
	2		119	Brown Sandy Clay
The second	19		27	Sand fine to mod course small med gravel
S 11 1	27	a transition	48	Brown Clay
	48	Land	57	Gray Clay
	57	Stores of	78	Gray Clay w/fow sand strips
	78	S. Carriello	89	Fine Sand
	89		95	Sand fine few mod w I some clay stringers
	95		120	Brown Clay w/few lime rock strips
25.	120	10	145	Sand fine to mod course few small gravel
Sec. 3	145		149	Brown Clay
25	149	11	160	Sand fine to mod course few small gravel
	160		172	Brown Sandy clay
20	172	7	179	Sand fine to mod for course w/for clay stringers
25	119	2	200	Sand fine to mod course couple small gravel
	200		229	Brown Sandy clay - Sand ledge from 215' to 217'-
20	229	16	245	Sand fine to med
	2.45		261	Brown Sandy Clay
25	261	28	289	Sand fine to med wlfer small white + brown rock
	289		301	Brown Clay
	301	1.2 1.1	309	Soopstone w I few lime rock strips
1. 1. 1. 1.	309		320	Black Shole
	-			
(* 4 <sub>1</sub>				
				Super Gel X -1
			1	Grout -3
				13ent, 12/1093/4 -7
and the second		1 and 1	1.	Perma Plug -)
Sec.	Charles -			6/4 Drag Blade -1
	Sec. Sec.	1 and the	Part Chart	1/3 Bas of Red Flint Sand & Grave
		1.20	-	
	-			
a share				
		1982		
No. 18.	A La Mais		Sec. dial	
	1	1. S. S. S. S.		
an an air	a Charles		Charles .	



			and onodio		oronou up		indiang initia	noiai, se	ivey, legal of	,
Wells			CON						тнх	
?	Other	⊠	DEW	+	HYD	<b>F</b> -	REC	?	Empty	
•	IRR	A	DOM		IND				Sections	





1 inch = 2,000 feet

W

INPUTS	CONCEPTION DESCRIPTION
Target Section Definition	and the incompany.
Section	6
Township	24
Range	32
Range Direction	W
Target Point Coordinates (N	AD27 or NAD83)
Target Longitude	-100.866390
Target Latitude	37.995130

### Load Data and Compute

#### Instructions

4

- 1. Enter values for section, township, range and range direction. 2. Enter NAD27 or NAD83 longitude and latitude of target point.
- 3. Click "Load Data and Compute" button. Use feet distances corresponding to datum of target point.

100.88340495
100.88340461
100.86574998
100.86555116
7000410E-06
4609522E-06
į

NW

NE SE

	Loaded Section	Data
	From LEOBASE usin	ng NAD27
Corner Cor	ner Latitudes	Corner Longitudes
SW	37.98951700	-100.88296500
NW	38.00398300	-100.88296500
NE	38.00390600	-100.86531100
SE	37.98953200	-100.86511200
Degrees Lor	igitude per Foot	3.47000301E-06
<b>Degrees</b> Lat	itude per Foot	2.74598553E-06

-3232

-3204

2030

-4903 184 242

Target Point Distances from Corners using NAD27			
Corner	Feet North(+)/South(-) *	Feet East(-)/West(+)	
SW	2044	-4777	
NW	-3224	-4777	
NE	Feet North(+)/South(-) <sup>4</sup> 2044 -3224 -3196 2039	311	
SE	2039	368	

Difference (NAD83 Minus NAD27)				
Corner	Corner Latitudes	<b>Corner Longitudes</b>		
SW	0.00002315	-0.00043995		
NW	0.00002314	-0.00043961		
NE	0.00002286	-0.00043898		
SE	0.00002290	-0.00043916		
Corner	Difference (NAD83 Mi Feet North(+)/South(-)			

Corner	Feet North(+)/South(-)	Feet East(-)/West(+)
SW	-8.51180031	-126.78510134
NW	-8.29773211	-126.68711875
NE	-8.19688922	-126.50715235
SE	-8.42054375	-126.55904341

current auth. well # 7641 id=1



Phone: 620-276-2901 Fax: 620-276-9315 www.agriculture.ks.gov

Mike Beam, Interim Secretary

Laura Kelly, Governor

March 15, 2019

BROOKOVER LAND ENTERPRISES E C BROOKOVER PO BOX 917 GARDEN CITY KS 67846-0917

RE: Water Right, File No. 7641

Dear Madam and Sir:

This is to advise you that City of Garden City has filed an application for approval of the Chief Engineer, Division of Water Resources, Kansas Department of Agriculture, to point of diversion under the above referenced application.

You can find the complete application posted by water right file number as referenced above at <u>www.agriculture.ks.gov/divisions-programs/dwr/water-appropriation/notices</u>

You are notified on this proposed place of use so that you may furnish this office with any comments or other information you may want to submit. Such comments or other information must be received in this office within 15 days from the date of this letter.

Should you have any questions, please feel free to call this office. If you would prefer, an appointment could be arranged for additional assistance. Please refer to the file number when you contact us if you wish to discuss a specific file.

Sincerely,

mul A. Mey

Michael A. Meyer Water Commissioner

MAM

Pc:



Phone: 620-276-2901 Fax: 620-276-9315 www.agriculture.ks.gov

Mike Beam, Interim Secretary

Laura Kelly, Governor

March 18, 2019 CORNERSTONE CHURCH OF GARDEN CITY 2901 N 8<sup>TH</sup> ST GARDEN CITY KS 67846

RE: Water Right, File No. 7641

Dear Madam and Sir:

This is to advise you that City of Garden City has filed an application for approval of the Chief Engineer, Division of Water Resources, Kansas Department of Agriculture, to point of diversion under the above referenced application.

You can find the complete application posted by water right file number as referenced above at <u>www.agriculture.ks.gov/divisions-programs/dwr/water-appropriation/notices</u>

You are notified on this proposed place of use so that you may furnish this office with any comments or other information you may want to submit. Such comments or other information must be received in this office within 15 days from the date of this letter.

Should you have any questions, please feel free to call this office. If you would prefer, an appointment could be arranged for additional assistance. Please refer to the file number when you contact us if you wish to discuss a specific file.

Sincerely,

Michael A. Meyer

Water Commissioner

MAM

Pc:

Mike Beam, Interim Secretary

Kansas Department of Agriculture Division of Water Resources

Phone: 620-276-2901 Fax: 620-276-9315 www.agriculture.ks.gov

Laura Kelly, Governor

March 18, 2019

ROSITA ESTRADA 3320 N EIGHTH ST GARDEN CITY KS 67846

RE: Water Right, File No. 7641

Dear Madam and Sir:

This is to advise you that City of Garden City has filed an application for approval of the Chief Engineer, Division of Water Resources, Kansas Department of Agriculture, to point of diversion under the above referenced application.

You can find the complete application posted by water right file number as referenced above at <u>www.agriculture.ks.gov/divisions-programs/dwr/water-appropriation/notices</u>

You are notified on this proposed place of use so that you may furnish this office with any comments or other information you may want to submit. Such comments or other information must be received in this office within 15 days from the date of this letter.

Should you have any questions, please feel free to call this office. If you would prefer, an appointment could be arranged for additional assistance. Please refer to the file number when you contact us if you wish to discuss a specific file.

Sincerely,

A-Mey Michael A. Meyer

Water Commissioner

MAM

Pc:

Kansas Department of Agriculture Division of Water Resources

Phone: 620-276-2901 Fax: 620-276-9315 www.agriculture.ks.gov

Mike Beam, Interim Secretary

Laura Kelly, Governor

March 18, 2019

WILLIAM L GREEN 3260 N EIGHTH ST GARDEN CITY KS 67846

RE: Water Right, File No. 7641

Dear Madam and Sir:

This is to advise you that City of Garden City has filed an application for approval of the Chief Engineer, Division of Water Resources, Kansas Department of Agriculture, to point of diversion under the above referenced application.

You can find the complete application posted by water right file number as referenced above at <u>www.agriculture.ks.gov/divisions-programs/dwr/water-appropriation/notices</u>

You are notified on this proposed place of use so that you may furnish this office with any comments or other information you may want to submit. Such comments or other information must be received in this office within 15 days from the date of this letter.

Should you have any questions, please feel free to call this office. If you would prefer, an appointment could be arranged for additional assistance. Please refer to the file number when you contact us if you wish to discuss a specific file.

Sincerely,

Michael A. Meyer

Water Commissioner

MAM

Pc:



Phone: 620-276-2901 Fax: 620-276-9315 www.agriculture.ks.gov

Mike Beam, Interim Secretary

Laura Kelly, Governor

March 18, 2019

ARLAN JAY GRIM 3270 N EIGHTH ST GARDEN CITY KS 67846

RE: Water Right, File No. 7641

Dear Madam and Sir:

This is to advise you that City of Garden City has filed an application for approval of the Chief Engineer, Division of Water Resources, Kansas Department of Agriculture, to point of diversion under the above referenced application.

You can find the complete application posted by water right file number as referenced above at <u>www.agriculture.ks.gov/divisions-programs/dwr/water-appropriation/notices</u>

You are notified on this proposed place of use so that you may furnish this office with any comments or other information you may want to submit. Such comments or other information must be received in this office within 15 days from the date of this letter.

Should you have any questions, please feel free to call this office. If you would prefer, an appointment could be arranged for additional assistance. Please refer to the file number when you contact us if you wish to discuss a specific file.

Sincerely,

Michael A. Meyer

Water Commissioner

MAM

Pc:



Phone: 620-276-2901 Fax: 620-276-9315 www.agriculture.ks.gov

Mike Beam, Interim Secretary

Laura Kelly, Governor

March 18, 2019

HAIRE INVESTMENTS LLC C/O LAW ENFORCEMENT CENTER 304 N 9<sup>TH</sup> ST STE 2 GARDEN CITY KS 67846

RE: Water Right, File No. 7641

Dear Madam and Sir:

This is to advise you that City of Garden City has filed an application for approval of the Chief Engineer, Division of Water Resources, Kansas Department of Agriculture, to point of diversion under the above referenced application.

You can find the complete application posted by water right file number as referenced above at <u>www.agriculture.ks.gov/divisions-programs/dwr/water-appropriation/notices</u>

You are notified on this proposed place of use so that you may furnish this office with any comments or other information you may want to submit. Such comments or other information must be received in this office within 15 days from the date of this letter.

Should you have any questions, please feel free to call this office. If you would prefer, an appointment could be arranged for additional assistance. Please refer to the file number when you contact us if you wish to discuss a specific file.

Sincerely,

Alley

Michael A. Meyer Water Commissioner

MAM

Pc:

Kansas Department of Agriculture Division of Water Resources

Phone: 620-276-2901 Fax: 620-276-9315 www.agriculture.ks.gov

Mike Beam, Interim Secretary

Laura Kelly, Governor

March 18, 2019

KENNETH R LANG TRUST 2110 ANTLER RIDGE DR GARDEN CITY KS 67846

RE: Water Right, File No. 7641

Dear Madam and Sir:

This is to advise you that City of Garden City has filed an application for approval of the Chief Engineer, Division of Water Resources, Kansas Department of Agriculture, to point of diversion under the above referenced application.

You can find the complete application posted by water right file number as referenced above at <u>www.agriculture.ks.gov/divisions-programs/dwr/water-appropriation/notices</u>

You are notified on this proposed place of use so that you may furnish this office with any comments or other information you may want to submit. Such comments or other information must be received in this office within 15 days from the date of this letter.

Should you have any questions, please feel free to call this office. If you would prefer, an appointment could be arranged for additional assistance. Please refer to the file number when you contact us if you wish to discuss a specific file.

Sincerely,

Michael A. Meyer / Water Commissioner

MAM

Pc:



Phone: 620-276-2901 Fax: 620-276-9315 www.agriculture.ks.gov

Mike Beam, Interim Secretary

Laura Kelly, Governor

March 18, 2019

ALFONSO MARTINEZ P O BOX 882 GARDEN CITY KS 67846

RE: Water Right, File No. 7641

Dear Madam and Sir:

This is to advise you that City of Garden City has filed an application for approval of the Chief Engineer, Division of Water Resources, Kansas Department of Agriculture, to point of diversion under the above referenced application.

You can find the complete application posted by water right file number as referenced above at <u>www.agriculture.ks.gov/divisions-programs/dwr/water-appropriation/notices</u>

You are notified on this proposed place of use so that you may furnish this office with any comments or other information you may want to submit. Such comments or other information must be received in this office within 15 days from the date of this letter.

Should you have any questions, please feel free to call this office. If you would prefer, an appointment could be arranged for additional assistance. Please refer to the file number when you contact us if you wish to discuss a specific file.

Sincerely,

Michael A. Mever

Water Commissioner

MAM

Pc:



Phone: 620-276-2901 Fax: 620-276-9315 www.agriculture.ks.gov

Mike Beam, Interim Secretary

Laura Kelly, Governor

March 18, 2019

DANIEL ROY PARKS P O BOX 85 GARDEN CITY KS 67846

RE: Water Right, File No. 7641

Dear Madam and Sir:

This is to advise you that City of Garden City has filed an application for approval of the Chief Engineer, Division of Water Resources, Kansas Department of Agriculture, to point of diversion under the above referenced application.

You can find the complete application posted by water right file number as referenced above at <u>www.agriculture.ks.gov/divisions-programs/dwr/water-appropriation/notices</u>

You are notified on this proposed place of use so that you may furnish this office with any comments or other information you may want to submit. Such comments or other information must be received in this office within 15 days from the date of this letter.

Should you have any questions, please feel free to call this office. If you would prefer, an appointment could be arranged for additional assistance. Please refer to the file number when you contact us if you wish to discuss a specific file.

Sincerely,

Michael A. Meyer Water Commissioner

MAM

Pc:



Phone: 620-276-2901 Fax: 620-276-9315 www.agriculture.ks.gov

Mike Beam, Interim Secretary

Laura Kelly, Governor

March 18, 2019

JACOB N & TERESA PENNER 3410 N EIGHTH ST GARDEN CITY KS 67846

RE: Water Right, File No. 7641

Dear Madam and Sir:

This is to advise you that City of Garden City has filed an application for approval of the Chief Engineer, Division of Water Resources, Kansas Department of Agriculture, to point of diversion under the above referenced application.

You can find the complete application posted by water right file number as referenced above at <u>www.agriculture.ks.gov/divisions-programs/dwr/water-appropriation/notices</u>

You are notified on this proposed place of use so that you may furnish this office with any comments or other information you may want to submit. Such comments or other information must be received in this office within 15 days from the date of this letter.

Should you have any questions, please feel free to call this office. If you would prefer, an appointment could be arranged for additional assistance. Please refer to the file number when you contact us if you wish to discuss a specific file.

Sincerely,

Michael A. Meyer Water Commissioner

MAM

Pc:

Kansas Department of Agriculture Division of Water Resources

Phone: 620-276-2901 Fax: 620-276-9315 www.agriculture.ks.gov

Mike Beam, Interim Secretary

Laura Kelly, Governor

March 18, 2019

JOSE I REYES P O BOX 685 GARDEN CITY KS 67846

RE: Water Right, File No. 7641

Dear Madam and Sir:

This is to advise you that City of Garden City has filed an application for approval of the Chief Engineer, Division of Water Resources, Kansas Department of Agriculture, to point of diversion under the above referenced application.

You can find the complete application posted by water right file number as referenced above at <u>www.agriculture.ks.gov/divisions-programs/dwr/water-appropriation/notices</u>

You are notified on this proposed place of use so that you may furnish this office with any comments or other information you may want to submit. Such comments or other information must be received in this office within 15 days from the date of this letter.

Should you have any questions, please feel free to call this office. If you would prefer, an appointment could be arranged for additional assistance. Please refer to the file number when you contact us if you wish to discuss a specific file.

Sincerely,

Michael A. Meyer

Water Commissioner

MAM

Pc:

Kansas Department of Agriculture Division of Water Resources

Phone: 620-276-2901 Fax: 620-276-9315 www.agriculture.ks.gov

Mike Beam, Interim Secretary

Laura Kelly, Governor

March 18, 2019

BRIAN J & NATASHA SCHIFFELBEIN P O BOX 1566 GARDEN CITY KS 67846

RE: Water Right, File No. 7641

Dear Madam and Sir:

This is to advise you that City of Garden City has filed an application for approval of the Chief Engineer, Division of Water Resources, Kansas Department of Agriculture, to point of diversion under the above referenced application.

You can find the complete application posted by water right file number as referenced above at <u>www.agriculture.ks.gov/divisions-programs/dwr/water-appropriation/notices</u>

You are notified on this proposed place of use so that you may furnish this office with any comments or other information you may want to submit. Such comments or other information must be received in this office within 15 days from the date of this letter.

Should you have any questions, please feel free to call this office. If you would prefer, an appointment could be arranged for additional assistance. Please refer to the file number when you contact us if you wish to discuss a specific file.

Sincerely,

Michael A. Meyer Water Commissioner

MAM

Pc:



Phone: 620-276-2901 Fax: 620-276-9315 www.agriculture.ks.gov

Mike Beam, Interim Secretary

Laura Kelly, Governor

March 18, 2019

CHRISTOPHER C & DOLORES M STEVENS P O BOX 83 GARDEN CITY KS 67846

RE: Water Right, File No. 7641

Dear Madam and Sir:

This is to advise you that City of Garden City has filed an application for approval of the Chief Engineer, Division of Water Resources, Kansas Department of Agriculture, to point of diversion under the above referenced application.

You can find the complete application posted by water right file number as referenced above at <u>www.agriculture.ks.gov/divisions-programs/dwr/water-appropriation/notices</u>

You are notified on this proposed place of use so that you may furnish this office with any comments or other information you may want to submit. Such comments or other information must be received in this office within 15 days from the date of this letter.

Should you have any questions, please feel free to call this office. If you would prefer, an appointment could be arranged for additional assistance. Please refer to the file number when you contact us if you wish to discuss a specific file.

Sincerely,

Michael A. Meyer

Water Commissioner

MAM

Pc:



Phone: 620-276-2901 Fax: 620-276-9315 www.agriculture.ks.gov

Mike Beam, Interim Secretary

Laura Kelly, Governor

March 15, 2019

STONE FAMILY FARMS LLC SAM STONE 320 S BOSTON AVE 19TH FLOOR TULSA OK 74103

RE: Water Right, File No. 7641

Dear Madam and Sir:

This is to advise you that City of Garden City has filed an application for approval of the Chief Engineer, Division of Water Resources, Kansas Department of Agriculture, to point of diversion under the above referenced application.

You can find the complete application posted by water right file number as referenced above at <u>www.agriculture.ks.gov/divisions-programs/dwr/water-appropriation/notices</u>

You are notified on this proposed place of use so that you may furnish this office with any comments or other information you may want to submit. Such comments or other information must be received in this office within 15 days from the date of this letter.

Should you have any questions, please feel free to call this office. If you would prefer, an appointment could be arranged for additional assistance. Please refer to the file number when you contact us if you wish to discuss a specific file.

Sincerely,

lA May

Michael A. Meyer Water Commissioner

MAM

Pc:

JAMES A & CHRISTINA R BECKER 1602 N VAN DITTIE DR GARDEN CITY KS 67846-6926



Phone: 620-276-2901 Fax: 620-276-9315 www.agriculture.ks.gov

Mike Beam, Interim Secretary

Laura Kelly, Governor

March 18, 2019

TONDA A TABOR 906 E HAMLINE ST GARDEN CITY KS 67846

> RE: Water Right, File No. 7641

Dear Madam and Sir:

This is to advise you that City of Garden City has filed an application for approval of the Chief Engineer, Division of Water Resources, Kansas Department of Agriculture, to point of diversion under the above referenced application.

You can find the complete application posted by water right file number as referenced above at www.agriculture.ks.gov/divisions-programs/dwr/water-appropriation/notices

You are notified on this proposed place of use so that you may furnish this office with any comments or other information you may want to submit. Such comments or other information must be received in this office within 15 days from the date of this letter.

Should you have any questions, please feel free to call this office. If you would prefer, an appointment could be arranged for additional assistance. Please refer to the file number when you contact us if you wish to discuss a specific file.

Sincerely,

mhal A. May

Michael A. Meyer Water Commissioner

MAM

Pc: