NOTICE

This scan only represents the application as filed. The information contained herein meets the requirements of K.A.R. 5-3-1 or K.A.R. 5-5-1, and has been found acceptable for filing in the office of the Chief Engineer. The application should not be considered to be a complete application as per K.A.R. 5-3-1b or K.A.R. 5-5-2a. Submit completed application to: Kansas Department of Agriculture Division of Water Resources Field Office for your area. *Call for address:*

> Topeka -- (785) 296-5733 Stafford -- (620) 234-5311 Stockton -- (785) 425-6787 Garden City -- (620) 276-2901 http://agriculture.ks.gov/dwr

DWR FIELD OFFICE APPLICATION FOR APPROVAL TO CHANGE THE PLACE OF USE AND/OR THE POINT OF DIVERSION



STATE OF KANSAS

Filing Fee Must Accompany the Application, K.S.A. 82a-708b(b), as amended. Fee Schedule is on the third page of this application form.

Paragraph Nos. 1, 2, 3 & 5 must be completed. Complete all other applicable portions. If change in point of diversion is greater than 100 feet, or if place of use will be changed, include a topographic map or detailed plat showing the authorized and proposed point(s) of diversion and/or place of use.

					F	File No)	1	193	353		elle Institut I Owns					L	1:31 pm 12 2020
1.							f the Chief Engineer to change the (check one lace of Use							DIVI	Garden (Field Offic WATER RESOU		
					(HALES									a vila		DIVI	the second	W. HAR ADDOO
	under the water			s the s			CONCIL						ndition	s desc	ribed i	below.		
	The source of su		s:		K G	Fround	water		Ц	Surfa	ce wat	er						
2.	Name and address of Applicant: Gerald Lightner 7450 E LEAR RD PIERCEVILLE KS, 67868 - 9709																	
	Phone Number: () Email address:																	
	Name and address of Water Use Correspondent: D LIGHTNER FARMS INC 12505 S HUTTON RD PIERCEVILLE, KS 67868																	
	Phone Number: () Email address:																	
	The presently at							Linan	addie				112			0.65		
	Owner of Land -					200	S	5					-		-	-		
`			ESS:						iel.	-4			1			-		
	(If there is more th	an one	landow	vner, at	tach su	ppleme	ental sh	eets as	neces	sary.)	1013	alt		in all		10 M	1 s. f.e	The second
			NE	1/4			NV	V1/4			SV	N1/4			SI	Ξ1/4		TOTAL
Sec	. Twp. Range	NE1/4	NW	SW1/4	SE1/4	NE¼	NW1/4	SW1/4	SE1/4	NE1/4	NW1/4	SW1/4	SE1/4	NE1/4	NW1/4	SW1/4	SE1/4	ACRES
-	2				-							-	-					
_		-	18 1											- 1. st			-	1
14	a de mainte				17 101		1	Net with				States 1	in get		-		in many	AN INS ST
		NA	AME:							~	ace of	use be	e chan	ged to:				
	(If there is more th	an one			tach su	ippleme	-	1.1.1	neces	sary.)	La trop		-	Salle (141 -0	E. R.		10000
-		NEAL		1/4	0514			V1/4	0544			N1/4	051	1		E1/4	051/	TOTAL ACRES
Sec	. Twp. Range	NE ¹ / ₄	NW1/4	SW1/4	SE¼	NE¼	NW1/4	SW1/4	SE¼	NE ¹ / ₄	NW1/4	SW1/4	SE¼	NEX	NW1/4	SW1/4	SE1/4	
				10					- 00	disct-	2.6	36	1.00 v	111.51			1	ma Million
	and withold and a second								1		14 A	1111						al all
	States of the second	10-10-11 IV		1.														

I IIIII IFT TETTA	horized point	Quarter of the	NE	Quarto	r of the	SIM		Oua
		Quarter of the, Township						
		County, Kansas, 2610						
Authorized De	Haskell (Authorized Quantity		Dopth of	woll	Southeast	(feet)	i sectio
		ID No G						Not all
		This point will be chan						
		1: (Complete only if chai						
		Quarter of the						
one in the	500	, Township	27	C Qualte	Pango	31	1. 1. 1.	_ Qua
		County, Kansas, <u>1386</u>						
		Proposed Quantity						191.19
i his point is:		/ell	other water righ	its that will us	e this poir	1t	The second	nue levi
Dressathrau	having haint	of diversions						
	horized point	Quarter of the	0E	Quarta	r of the	NIM		0.0
one in the	300		<u>SE</u>	Quarte	Denge	21		
of Section	32	, Township	20	South,	Range	ST Couthoast		(E/
		County, Kansas, 2700						sectio
		Authorized Quantity						
		ID No G						
		This point will be chan						
		n: (Complete only if chai						
One in the	NE	SW Quarter of the	SWNE	Quarte	r of the	SW		Qua
		, Township						
in Finney	(County, Kansas, <u>1378</u>	feet North	3898 fe	et West of	f Southeast	corner o	f sectio
Proposed Rat	e	Proposed Quantity		Proposed	d well dept	h (feet)	All and a second	-
This point is:	Additional W	Vell 🗌 Geo Center List	other water righ	its that will us	e this poir	nt		B. N
(please be spe		red for the following reaso		200 1		th 100	200	300
If a well, is the	test hole log atta	ached? 🛛 Yes 🗌 No	200	-1 + 1	+ 1 =	- 1 - + 1	+ 1	-
The change (-)	(was)(will be) co	1.1.1.0						200
me change(s)		ompleted by?	F	-	- =	2	-	200
The change(s)	()(ompleted by?	100			2	-	mhu
The change(s)	()	ompleted by?	_ 100		+ 1	2	+ 1	200
	liversion is a wel				- =	· _ ·	- + 1 -	100 miliun
If the point of c	liversion is a wel				- =	· _ ·	- + 1 -	100 miliun
If the point of c	liversion is a wel	1:		- 1 + 1 - 1 + 1 		· _ · · · · · · · · · · · · · · · · · ·	- + 1 -	100 miliulu
If the point of c	liversion is a wel	1:	West 0	- 1 + 1 - 1 + 1 		· _ · · · · · · · · · · · · · · · · · ·	- + 1 -	
If the point of a (a) What are	liversion is a wel	1:		- 1 + 1 - 1 + 1 		· _ · · · · · · · · · · · · · · · · · ·	- + 1 -	100 miliulu
If the point of a (a) What are	liversion is a wel	ll: with the old well?	West 0	- 1 + 1 - 1 + 1 		· _ · · · · · · · · · · · · · · · · · ·	- + 1 -	
If the point of a (a) What are (b) When will Groundwater M	liversion is a wel you going to do this be done? /anagement Dist	II: with the old well? trict recommendation attack	West 0	- 1 + 1 - 1 + 1 		· _ · · · · · · · · · · · · · · · · · ·	- + 1 -	
If the point of a (a) What are (b) When will Groundwater M	liversion is a wel you going to do y this be done?	II: with the old well? trict recommendation attack	West 0	- 1 + 1 - 1 + 1 		· _ · · · · · · · · · · · · · · · · · ·	- + 1 -	nılınılını 100 €≊ 100
If the point of a (a) What are (b) When will Groundwater M	liversion is a wel you going to do y this be done? Management Dist Yes No	II: with the old well? trict recommendation attack	West 0					uluuluuluuluuluuluuluuluuluuluuluuluulu
If the point of a (a) What are (b) When will Groundwater M	liversion is a wel you going to do y this be done? Management Dist Yes No	II: with the old well? trict recommendation attack	West 0					11111100 Ea

6

- 14. If the proposed groundwater point of diversion is 300 or fewer feet from the existing point of diversion, complete the following:
 - (a) Does the undersigned represent all owners of the currently authorized place(s) of use identified in this application? **Yes** No No (If no, all owners must sign this application.)
 - (b) Will the ownership interest of any owner of the currently authorized place(s) of use identified in this application be adversely affected if this application is approved as requested? 1 Yes
 - (If yes, all owners must sign this application.) No No
 - (c) If this application is not approved expeditiously, will there be substantial damage to property, public health or safety? ☐ Yes No No (If no, all owners must sign this application.)

If the application proposes a surface water change in point of diversion, a groundwater change in point of diversion greater than 300 feet, or a change in place of use, the application must be signed by all owners of the currently authorized place of use, or their duly authorized agent (attach notarized statement authorizing representation).

I hereby verify, being first duly sworn upon my oath or affirmation and under penalty of perjury, that I am of lawful age and the owner, the spouse of the owner, or a duly authorized agent of the owner(s) to make this application on their behalf, in regards to the water right(s) to which this application pertains. I further verify that the statements contained in this application are true, correct and complete.

Dated at	Kansas, this 12 day of -100 , 2020 .
Suchelle	
Gerald Whichthere-	(Spouse)
(Please Print)	(Please Print)
(Owner)	(Spouse)
(Please Print)	(Please Print)
(Owner)	(Spouse)
(Please Print)	(Please Print)
State of Kansas	
County of Finney SS	
I hereby certify that the foregoine Statistics of 20 Gretch	near Allotang Rublic in my presence and sworn to before me this day nen R. Artenan
	ires 11-18-2020 Gretchen & atmon
My Commission Expires8-2020	
ONLY COMPLETE ADDUCATIONS WILL BE DROCESSE	D. To be complete all of the applicable participe of the application form must be completed with

ONLY COMPLETE APPLICATIONS WILL BE PROCESSED. To be compl te, all of the applicable p accurate information; maps, if necessary, must be included; signatures of all the appropriate owners' must be affixed to the application and notarized; and the appropriate fee must be paid.

FEE SCHEDULE

Each application to change the place of use or the point of diversion under this section shall be accompanied by the application fee set forth in the schedule below: Make checks payable to: Kansas Department of Agriculture

(1)	Application to change a point of diversion 300 feet or less	\$100
	Application to change a point of diversion more than 300 feet	
(3)	Application to change the place of use	\$200

SUMMARY ORDER APPROVING APPLICATION FOR CHANGE AND IMPOSING CONDITIONS

This Summary Order is issued under authority of K.S.A. 82a-708b, as amended, and K.A.R. 5-5-1, *et seq.* and other applicable provisions of the *Kansas Water Appropriation Law, K.S.A. 82a-701 et. seq.*, and rules and regulations promulgated thereunder, With the exception of those conditions expressly contained herein, this Summary Order does not change the terms, conditions and limitations of File No. _______

- change application was received on <u>June 12, 2020</u> requesting that the place of us diversion authorized under the above-referenced file number be changed as described in the application. A change application was received on requesting that the place of use and / or point of 1
- On and after the effective date of this summary order, the authorized place(s) of use shall be located substantially as shown on the topographic map accompanying the application to change the place of use. Applicable 2. the topographic map accompanying the application to change the place of use.
- The change in point of diversion shall not impair existing rights and shall be limited to the same source or sources of water as 3. previously authorized. The point of diversion authorized by this summary order shall be located within a radius of the authorized point(s) of diversion. foot
- The point(s) of diversion described herein is administratively corrected to be more accurately described using the Global Positioning System (GPS), as described in the application.
 Applicable Not Applicable 4
- The point(s) of diversion authorized herein shall not actually be located more than authorized point(s) of diversion. 5. feet from the previously
- As required by K.A.R. 5-3-5d, if the works for diversion is a well with a diversion rate of 100 gallons per minute or more, a tube 6. or other device suitable for making water level measurements shall be installed, operated and maintained in accordance with K.A.R. 5-6-13. Applicable Not Applicable
- The owner of the authorized place(s) of use shall properly install an acceptable water flow meter on or before December 31, 20_____, or before the first use of water, whichever occurs first. The water flow meter shall be installed, operated and maintained in accordance with K.A.R. 5-1-4 through 5-1-12. As required by K.S.A. 82a-732, as amended, and K.A.R. 5-3-5e, the owner shall maintain records and report the reading of the water flow meter and the total quantity of water diverted annually to the Chief Engineer by March 1 following the end of each calendar year. 7. Applicable Not Applicable
- Installation of the works for diversion of water shall be completed on or before December 31, 20_ , or within any 8. authorized extension of time. By March 1, 20_____ the applicant shall notify the Chief Engineer that construction of the works for diversion has been completed, on the form provided by the Chief Engineer, as required by K.A.R. 5-8-4e. Applicable Not Applicable
- The completed well log shall be submitted with the required notice. Applicable 9.

Not Applicable

- 10. All diversion works into which any type of chemical or other foreign substance will be injected into the water shall be equipped with an in-line, automatic, quick-closing check valve capable of preventing pollution of the source of the water supply. The check valve(s) shall be installed, operated and maintained in accordance with K.A.R. 5-3-5c.
 Applicable
 Not Applicable
- ☐ Yes □ No Additional Conditions are attached.
- 12. In accordance with K.S.A. 82a-708a, as amended, and K.A.R. 5-5-14, all of the owners of the authorized place(s) of use of water appropriated under the above-referenced file number are responsible for compliance with its terms, conditions and limitations, as amended and/or supplemented by this Summary Order, and with applicable provisions of the Kansas Water Appropriation Law and the Rules and Regulations promulgated thereunder. Failure to comply with these provisions may result in civil penalties pursuant to K.S.A. 82a-737, as amended, and/or the suspension or revocation and dismissal of the water or appropriation right or any other enforcement actions authorized by law.

V Public

Administrative Appeal and Effective Date of Order

If you are aggrieved by this order, pursuant to K.S.A. 82a-1901, you may request an evidentiary hearing before the Chief Engineer or request administrative review by the Secretary of Agriculture. A request for hearing by the Chief Engineer must be filed within **15 days** of service of this Order and a request for administrative review by the Secretary must be filed within **30** days pursuant to K.S.A. 77-531. Any request for administrative review must state a basis for review pursuant to K.S.A. 77-527. File any request with Kansas Department of Agriculture, Legal Division, 1320 Research Park Drive, Manhattan, KS 66502. Failure to timely request a hearing or review may preclude review under the Kansas Judicial Review Act.

For Use by Register of Deeds

SUMMARY ORI	DER ISSUED
A state of Konses Notary Public	
Duly Authorized Design abigx3 noise (Print Name): Division of Water Resources - K	ee of the Chief Engineer
Date of Issuance:	
State of Kansas)) SS
County of	_)
Acknowledged before me on	

FOR OFFICE USE ONLY APPLICATION APPROVED AND

by_

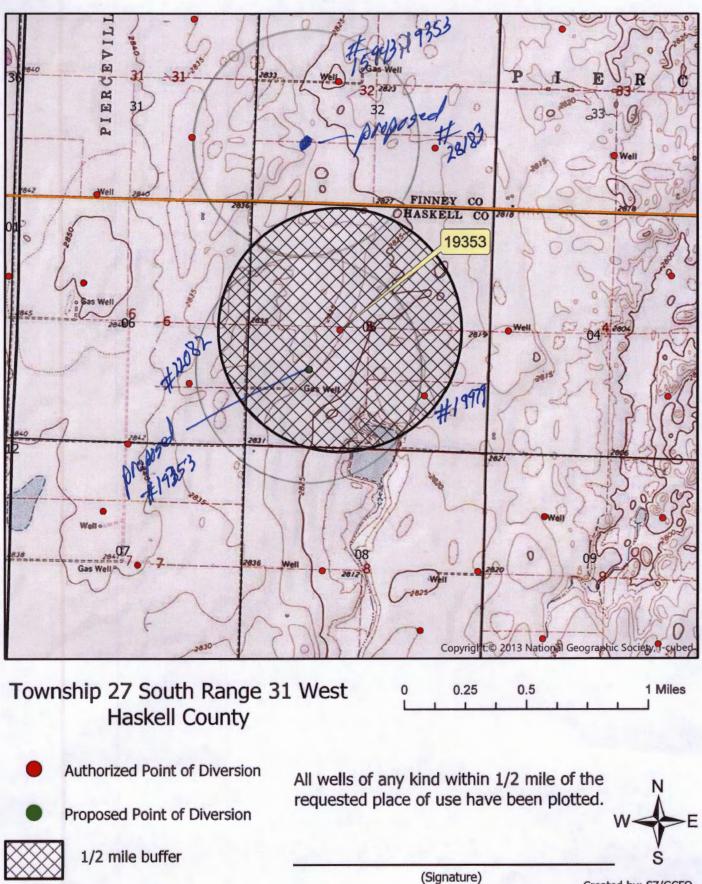
Signature:

Notary Public


My commission expires:

(Notary Seal)

CHANGE IN PLACE OF DIVERSION WATER RIGHT, FILE NO. 19353




Created by: SZ/GCFO



CUSTOMER NAME: GERALD LIGHTNER

LEGAL: SW 5-275-31W COUNTY: HASKELL

GPS: 37



DATE: 3/1/2018

37725661 -100.738814

WELLLOG

-100 44'

43'

32.38" N

19.73" W

19353

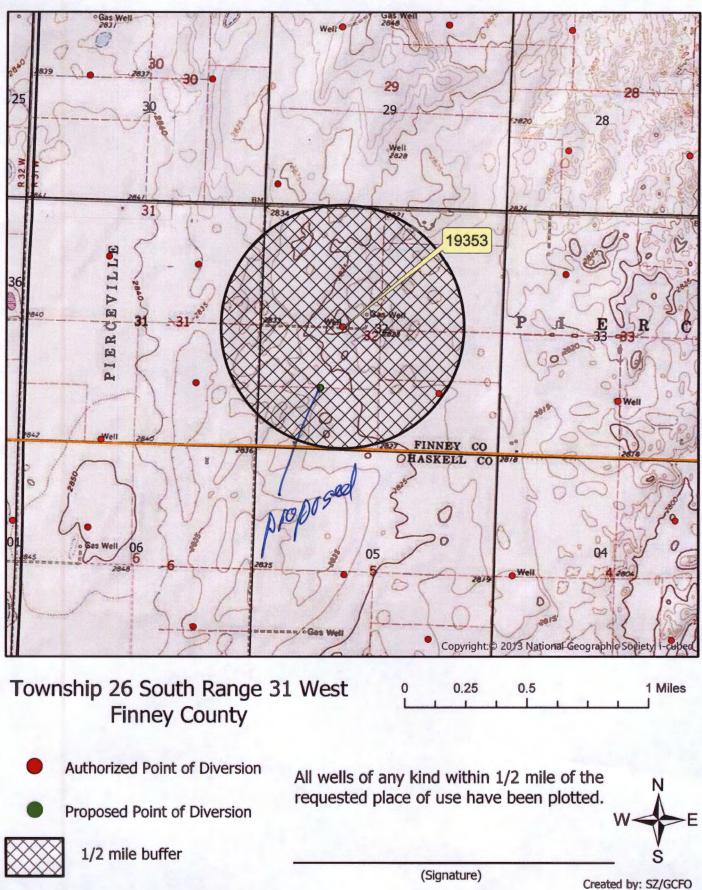
TW	FROM	то		HARDNESS	COLOR	SPEED	PULL DOWN	18-107 OTHER / DRILLING
1 44	FROM	10	Түре	HARDNESS	COLOR	OPEED	PULL DOWN	ACTION
	0	1	TOP SOIL	SOFT	DARK	FAST		SMOOTH
	1	17	SILTY CLAY	SOFT	DARK	SLOW		SMOOTH
	17	21	SILTY CLAY AND SOME MEDIUM SAND	SOFT	DARK	SLOW		CHOPPY
	21	36	SANDY SILTY CLAY	SOFT	DARK	SLOW		SMOOTH
	36	40	SANDY SILTY CLAY AND SOME FINE GRAVEL	SOFT	DARK	SLOW		СНОРРҮ
	40	65	SANDY SILTY CLAY, FINE-MEDIUM GRAVEL, AND SOME COARSE GRAVEL	SOFT	DARK	FAST		СНОРРҮ
	65	83	FINE-MEDIUM GRAVEL	SOFT	RED	FAST		SLIGHT CHATTER
	83	97	SILTY CLAY AND CLAY	SOFT	TAN	SLOW		SMOOTH
<	97	124	COARSE SAND, FINE-MEDIUM GRAVEL, AND TRACES OF SANDY CLAY	SOFT	RED	FAST		SLIGHT CHATTER
	124	133	SANDY CLAY	FIRM	TAN	SLOW		SMOOTH
K	133	146	MEDIUM-COARSE SAND, FINE GRAVEL, AND SANDY CLAY	SOFT	RED	FAST		SLIGHT CHATTER
	146	158	CLAY	FIRM	TAN	SLOW		SMOOTH
	158	184	BLUE CLAY (STICKY)	SOFT	BLUE	FAIR		SMOOTH
	184	191	BLUE CLAY AND THIN MEDIUM SAND LAYERS	SOFT	BLUE	FAST		СНОРРУ
	191	223	BLUE CLAY (STICKY)	SOFT	BLUE	SLOW		SMOOTH
	223	242	BLUE CLAY (STICKY) EST BLUE CLAY AND THIN FINE GRAVEL LAYERS SWL 261	SOFT	TAN	FAST		СНОРРУ
	242	286	FINE-MEDIUM GRAVEL	SOFT	RED	FAST	2.	CHATTER
x.S	286	306	COARSE SAND, FINE GRAVEL, THIN SANDY CLAY LAYERS	SOFT	RED	FAST		IN & OUT CHATTE
	306	323	SILTY CLAY	SOFT	RED	SLOW		SMOOTH
	323	346	SILY CLAY, COARSE SAND, TR FINE GRAVEL	SOFT	RED	FAST		CHOPPY
	346	362	SILTY CLAY	SOFT	RED	SLOW		SMOOTH
	362	385	MEDIUM SAND LAYERS W/SILTY SNADY CLAY LENSES	SOFT	RED	SLOW		CHOPPY
	385	403	SILTY CLAY	SOFT	TAN	SLOW		SMOOTH
	403	410	OCHRE AND CLAY	SOFT	BROWN	SLOW		SMOOTH
	410	414	BROWN ROCK	SOFT	BROWN	FASTER		CHOPPY
	414	420	SHALE	FIRM	LT GRAY	SLOW		SMOOTH
	420	441	SAND, BROWN ROCK / SANDSTONE	SOFT	BROWN GRAY	FASTER		SOME CHOPPY
	441	526	SHALE AND TRACES OF SAND	SOFT	GRAY	FAST	i salat	SMOOTH
x	526	584	F - MED SAND	SOFT	GRAY	FAST	-	CHOPPY
x	584	596	SAND WITH TRACES OF SHALE	SOFT	GRAY	FAST		CHOPPY
	596	597	CEMENTED RECEIVED	VERY HARD	GRAY	SLOW	x	
X	597	607	SHALE	FIRM	GRAY	SLOW		SMOOTH
	607	608	CEMENTED JUN 11 2020	VERY	GRAY	SLOW	x	
-	608	640	SHALE Gardon City Field Office	DENSE	GRAY	SLOW		SMOOTH
			Division of Water Resources					
	L			1	1	1	1	

12			WELL LOG	GERALD LIG	HTNER		DAIE	3/2/2018
			LEGAL:	SW 32-265-3	w		200	
1	Ľn.	Lin's	THE TO COUNTY:	FINNEY				The Part
	LEXIN	IGTON, NE	THE ARATER	1	14	4.71" N	1	1952
			CENTER GPS:	3/	44' 2		.11.	
			27 74AIOT INA 728729	-100	44'	- 19	1.46	
_			31. 110171 -100. 1) GRILLEN:	CHRIS P		-		18-107 OTHER / DRILLING
W	FROM	TO	ТҮРЕ	HARDNESS	COLOR	SPEED F	PULL DOWN	ACTION
	0	1	TOP SOIL (SANDY)	SOFT	DARK	AST	3	SMOOTH
	1	33 4	SILTY CLAY	SOFT	TAN	AST		SMOOTH
	33	66	FINE-MEDIUM GRAVEL	SOFT	RED	FAST	- Sail	SLIGHT CHATTER
	66	83	FINE-MEDIUM GRAVEL AND SOME COARSE GRAVEL	SOFT	RED	FAST	Joile.	CHATTER
	83	107	COARSE SAND, FINE GRAVEL, AND MEDIUM GRAVEL	SOFT	RED	FAST	legen al	CHATTER
	107	134	SILTY CLAY	SOFT	TAN	SLOW		SMOOTH
	134	146	SILTY CLAY AND TRACES OF MEDIUM SAND	SOFT	TAN	SLOW		CHOPPY AT TIMES
	146	166	SILTY CLAY AND MEDIUM-COARSE SAND	SOFT	TAN ·	FAST	in the	SLIGHT CHATTER
	166	178	SILTY CLAY AND CLAY	FIRM	TAN	SLOW		SMOOTH
	178	224	COARSE SAND AND FINE-MEDIUM GRAVEL	SOFT	RED	FAST		CHATTER
	224	239	COARSE SAND, FINE-MEDIUM GRAVEL, AND THIN SILTY CLAY LAYERS	SOFT	RED	FAST	* *	IN & OUT CHATTE
	239	267	MEDIUM-COARSE SAND AND FINE-MEDIUM GRAVEL	SOFT .	RED	FAST	a sector	CHATTER
20	267	296	COARSE SAND, FINE GRAVEL, AND THIN SANDY CLAY LAYERS	SOFT	1	FAST		IN & OUT CHATTE
1	296	309	SILTY CLAY	SOFT		FAST		SMOOTH
	309	318	MEDIUM-COARSE SAND, FINE-MEDIUM GRAVEL, AND TRACES OF SANDY ICLAY	SOFT	1.72	FAST	1	CHATTER
	318	355	MEDIUM-COARSE SAND AND FINE-MEDIUM GRAVEL	SOFT		FAST		CHATTER
	355	400	SILTY SANDY CLAY	SOFT		SLOW		SMOOTH
	400	441	FINE-MEDIUM SAND	SOFT	- star wat a	FAST	a de la como	CHOPPY
	441	455	OCHRE CLAY AND SHALE	FIRM		SLOW		SMOOTH
	455	476	A AND THE AND T	SEMI SOFT		FASTER		IN/OUT CHATTER
200	476	553	F - MED SAND	SOFT	GRAY	FAST	1 - 10 (N / 20)	CHATTER
-	-		MED SAND			SLOW		SMOOTH
-	553 585	585	SHALE	FIRM SEMI FIRM	GRAY	SEMI SLOW		NOT AS SMOOTH
-		620	SHALE W/SAND LENSES	SEIVII FIRIVI	GRAT	SLOW		NOT NO OMOOTH
-								
		1.00						
-								
							Auto I	Select 1
						RECE	VED	
-								-
-						JUN 11	2020	
-					On	den City I	ield Offic	e
-			A Station of the state of the s		Divis	on of Wat	er Resour	ees
								1.00

2

ļ

CHANGE IN PLACE OF DIVERSION WATER RIGHT, FILE NO. 19353



Extra Map

Garden City Field Office 2508 Johns Street Garden City, KS 67846-2804



Phone: 620-276-2901 Fax: 620-276-9315 www.agriculture.ks.gov

Mike Beam, Interim Secretary

Laura Kelly, Governor

June 19, 2020

SYBIL MICCO 12373 W CONNECTICUT DR LAKEWOOD, CO 80228

RE: Water Right, File No. 19353

Dear Sir and Madam:

This is to advise you that Gerald Lightner has filed an application for approval of the Chief Engineer, Division of Water Resources, Kansas Department of Agriculture, to point of diversion under the above referenced application. An irrigation well is proposed to be relocated.

You can find the complete application posted by water right file number as referenced above at <u>www.agriculture.ks.gov/divisions-programs/dwr/water-appropriation/notices</u>

You are notified on this proposed point of diversion (well) so that you may furnish this office with any comments or other information you may want to submit. Such comments or other information must be received in this office within 15 days from the date of this letter.

Should you have any questions, please feel free to call this office. If you would prefer, an appointment could be arranged for additional assistance. Please refer to the file number when you contact us if you wish to discuss a specific file.

Sincerely,

A.M. Michael A. Meyer

Water Commissioner

MAM Pc:

Groundwater Management District No. 3

Garden City Field Office 2508 Johns Street Garden City, KS 67846-2804



Phone: 620-276-2901 Fax: 620-276-9315 www.agriculture.ks.gov

Mike Beam, Interim Secretary

Laura Kelly, Governor

June 19, 2020

ELLEN MORRIS ALAKA 2722 LA GOLONDRINA ST CARLSBAD, CA 92009-4324

RE: Water Right, File No. 19353

Dear Sir and Madam:

This is to advise you that Gerald Lightner has filed an application for approval of the Chief Engineer, Division of Water Resources, Kansas Department of Agriculture, to point of diversion under the above referenced application. An irrigation well is proposed to be relocated.

You can find the complete application posted by water right file number as referenced above at <u>www.agriculture.ks.gov/divisions-programs/dwr/water-appropriation/notices</u>

You are notified on this proposed point of diversion (well) so that you may furnish this office with any comments or other information you may want to submit. Such comments or other information must be received in this office within 15 days from the date of this letter.

Should you have any questions, please feel free to call this office. If you would prefer, an appointment could be arranged for additional assistance. Please refer to the file number when you contact us if you wish to discuss a specific file.

Sincerely,

Michael A. Meyer

Water Commissioner

MAM Pc:

Groundwater Management District No. 3

Garden City Field Office 2508 Johns Street Garden City, KS 67846-2804



Phone: 620-276-2901 Fax: 620-276-9315 www.agriculture.ks.gov

Mike Beam, Interim Secretary

Laura Kelly, Governor

June 19, 2020

DOYLE D & ANITA S MCGRAW 1207 KINGSBURY RD GARDEN CITY, KS 67846-3329

RE: Water Right, File No. 15943 & 19353

Dear Sir and Madam:

This is to advise you that Gerald Lightner has filed an application for approval of the Chief Engineer, Division of Water Resources, Kansas Department of Agriculture, to point of diversion under the above referenced application. An irrigation well is proposed to be relocated.

You can find the complete application posted by water right file number as referenced above at www.agriculture.ks.gov/divisions-programs/dwr/water-appropriation/notices

You are notified on this proposed point of diversion (well) so that you may furnish this office with any comments or other information you may want to submit. Such comments or other information must be received in this office within 15 days from the date of this letter.

Should you have any questions, please feel free to call this office. If you would prefer, an appointment could be arranged for additional assistance. Please refer to the file number when you contact us if you wish to discuss a specific file.

Sincerely,

Michael A. Meyer

Water Commissioner

MAM Pc:

Groundwater Management District No. 3