NOTICE

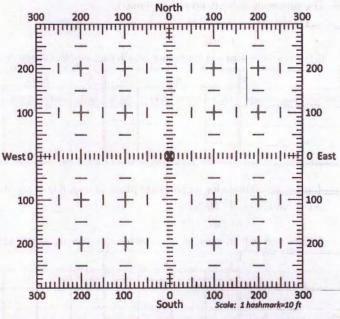
This scan only represents the application as filed. The information contained herein meets the requirements of K.A.R. 5-3-1 or K.A.R. 5-5-1, and has been found acceptable for filing in the office of the Chief Engineer. The application should not be considered to be a complete application as per K.A.R. 5-3-1b or K.A.R. 5-5-2a.

Submit completed application to: DWR FIELD OFFICE Kansas Department of Agriculture APPLICATION FOR APPROVAL **Division of Water Resources** Field Office for your area. TO CHANGE THE PLACE OF Call for address: **USE AND/OR THE** Topeka -- (785) 296-5733 Stafford -- (620) 234-5311 POINT OF DIVERSION Stockton -- (785) 425-6787 STATE OF KANSAS Garden City -- (620) 276-2901 http://agriculture.ks.gov/dwr Filing Fee Must Accompany the Application, K.S.A. 82a-708b(b), as amended. Fee Schedule is on the third page of this application form. Paragraph Nos. 1, 2, 3 & 5 must be completed. Complete all other applicable portions. If change in point of diversion is greater than 100 feet, or if place of use will be changed, include a topographic map or detailed plat showing the authorized and proposed point(s) of diversion and/or place of use. RECEIVED 8:40 Am File No. 28636 JUN 12 2020 1. Application is hereby made for approval of the Chief Engineer to change the (check one or both): Garden City Field Office DIVISION OF WATER RESOURCES Place of Use Point of Diversion under the water right which is the subject of this application in accordance with the conditions described below. Groundwater Surface water The source of supply is: 2. Name and address of Applicant: Greg Love 24506 Road 13 Montezuma, KS 67867 Phone Number: (620)846-0222 Email address: Name and address of Water Use Correspondent: Same as above Phone Number: (Email address:) 3. The presently authorized place of use is: Owner of Land ---- NAME: _ ADDRESS: (If there is more than one landowner, attach supplemental sheets as necessary.) NE% NW1/ SW1/4 SE1/4 TOTAL ACRES NW% SW% SE% NW1/4 SW1/4 NW% SW% SE% Sec. Twp. Range NE¼ NW% SW% SE1/4 NE¹/₄ SE1/4 NE1/4 NE¹/₄ 4. If this application is for a change in place of use, it is proposed that the place of use be changed to: Owner of Land ---- NAME: ADDRESS: (If there is more than one landowner, attach supplemental sheets as necessary.) NE% NW1/4 SW1/4 SE1/4 TOTAL ACRES NW1/4 SW1/4 NW% SW% NE% NW1/4 SW1/4 NE% SE1/4 Sec. Twp. Range NE14 SE% NW% SW% SE1/4 NE1/4 SE1/4 1 For Office Use Only: Code Fee \$ 200.00 TR # Receipt Date 6-12-20 Check # 6456

Presently authorized p	oint of diversion:	①、四日外州		walter given over	Street And And And
One in the	Quarter of the	NC	Quarter of the	SW	Quarter
of Section2	9, Township	27	South, Range	28	(W)
in GY	County, Kansas,1320	feet North	3980 feet West of S	outheast corne	er of section.
Authorized Rate	Authorized Quantity	, MONTAL de	Depth of well	(fee	et)
(DWR use only: Comp	uter ID No G	PS	feet North	feet W	est)
This point will not be ch	anged IThis point will be chan	ged as follows:	No change, point better de	escribed with GF	S as follows:
Proposed point of dive	rsion: (Complete only if char	nge is requeste	ed or if existing point is	better describ	ed by GPS)
	Quarter of the				
of Section 2	9, Township	27	South, Range	28	(E/W
	County, Kansas, 778				
Proposed Rate	Proposed Quantity	a total the subscript	Proposed well depth (feet)	- Mensingen interneter
This point is: Addition	nal Well 🔲 Geo Center List	other water rigi	hts that will use this point	and an applicit H. R	State Leither
		1.		and the second second	Harden Standard and
Presently authorized p	oint of diversion:	Sector Contractor Sector			
	Quarter of the		Quarter of the		Quarte
	, Township				
	County, Kansas,				
	Authorized Questit				

Authorized Rate	Authorized Quantity		Depth of well	(feet)	
(DWR use only: Computer ID No GP		PS	feet North	feet West)	
This point will not be	changed This point will be changed	ged as follows:	No change, point better des	cribed with GPS as follows:	
Proposed point of di	iversion: (Complete only if chan	ge is requested	l or if existing point is b	etter described by GPS)	
One in the	Quarter of the		Quarter of the	Quarter	
of Section	, Township		South, Range	(E/W)	
in	County, Kansas,	feet North	feet West of So	outheast corner of section.	
Proposed Rate	Proposed Quantity	a statistica a galaria a	Proposed well depth (fe	eet)	
	tional Well Geo Center List			WED SHERING PERS REPUBLIC and	

- The changes herein are desired for the following reasons? (please be specific) ______
- 8. If a well, is the test hole log attached? Xes No
- 9. The change(s) (was)(will be) completed by?
- 10. If the point of diversion is a well:
 - (a) What are you going to do with the old well?
 - (b) When will this be done? ____
- 11. Groundwater Management District recommendation attached?
- 12. Assisted by AT
- 13a.If the proposed point of diversion will be relocated more than 300 feet but within 2,640 feet of the existing point of diversion, attach a topographic map or aerial photograph. For groundwater sources, show all wells (including domestic) within one-half mile of the proposed point of diversion and the names and mailing addresses of the owners. For surface water sources, show the names and addresses of the landowner(s) one-half mile downstream and one-half mile upstream from your property lines



13b.If the proposed point of diversion will be relocated within 300 feet of the existing point of diversion, indicate its location on the diagram shown above in relation to the existing point of diversion. (PLEASE NOTE: The "X" in center of diagram above represents the presently authorized point of diversion.)

- 14. If the proposed groundwater point of diversion is 300 or fewer feet from the existing point of diversion, complete the following:
 - (a) Does the undersigned represent all owners of the currently authorized place(s) of use identified in this application?

 Yes
 No
 (If no, all owners must sign this application.)
 - (b) Will the ownership interest of any owner of the currently authorized place(s) of use identified in this application be adversely affected if this application is approved as requested?
 - Yes No (If yes, all owners must sign this application.)
 - (c) If this application is not approved expeditiously, will there be substantial damage to property, public health or safety?

If the application proposes a surface water change in point of diversion, a groundwater change in point of diversion greater than 300 feet, or a change in place of use, the application must be signed by all owners of the currently authorized place of use, or their duly authorized agent (attach notarized statement authorizing representation).

I hereby verify, being first duly sworn upon my oath or affirmation and under penalty of perjury, that I am of lawful age and the owner, the spouse of the owner, or a duly authorized agent of the owner(s) to make this application on their behalf, in regards to the water right(s) to which this application pertains. I further verify that the statements contained in this application are true, correct and complete.

Dated at GARDE x Circ A , Kansa	as, this $\underline{9^{12}}_{day of}$ day of $\underline{74}$ $\underline{74}$ $\underline{72}$, 20 $\underline{20}$.			
A unter butter				
Cowner (Owner)	(Spouse)			
(Please Print)	(Please Print)			
(Owner)	(Spouse)			
(Please Print)	(Please Print)			
'(Owner)	(Spouse)			
(Please Print) State of Kansas County of <u>Finney</u> I hereby certify that the foregoing application was signed of <u>une</u> , 20 20	TAMMY FLOWERS NOTARY PUBLIC STATE OF KANSAS MY APPT. EXPIRES ad in my presence and sworn to before me this <u>9</u> day Manage Montest Notary Public			
My Commission Expires 5.28.2021	Notary Public			

ONLY COMPLETE APPLICATIONS WILL BE PROCESSED. To be complete, all of the applicable portions of the application form must be completed with accurate information; maps, if necessary, must be included; signatures of all the appropriate owners' must be affixed to the application and notarized; and the appropriate fee must be paid.

FEE SCHEDULE

Each application to change the place of use or the point of diversion under this section shall be accompanied by the application fee set forth in the schedule below: Make checks payable to: Kansas Department of Agriculture

(1)	Application to change a point of diversion 300 feet or less	\$100
	Application to change a point of diversion more than 300 feet	
	Application to change the place of use	

SUMMARY ORDER APPROVING APPLICATION FOR CHANGE AND IMPOSING CONDITIONS

This Summary Order is issued under authority of K.S.A. 82a-708b, as amended, and K.A.R. 5-5-1, *et seq.* and other applicable provisions of the *Kansas Water Appropriation Law, K.S.A. 82a-701 et. seq.*, and rules and regulations promulgated thereunder, With the exception of those conditions expressly contained herein, this Summary Order does not change the terms, conditions and limitations of File No. <u>2863</u>

- 1. A change application was received on ______ requesting that the place of use and / or point of diversion authorized under the above-referenced file number be changed as described in the application.
- 2 On and after the effective date of this summary order, the authorized place(s) of use shall be located substantially as shown on the topographic map accompanying the application to change the place of use.
- 3. The change in point of diversion shall not impair existing rights and shall be limited to the same source or sources of water as previously authorized. The point of diversion authorized by this summary order shall be located within a _____ foot radius of the authorized point(s) of diversion. Applicable
- 4. The point(s) of diversion described herein is administratively corrected to be more accurately described using the Global Positioning System (GPS), as described in the application.
 Applicable
 Not Applicable
- 5. The point(s) of diversion authorized herein shall not actually be located more than ______ feet from the previously authorized point(s) of diversion. _____ Applicable _____ Not Applicable
- 7. The owner of the authorized place(s) of use shall properly Install an acceptable water flow meter on or before December 31, 20_____, or before the first use of water, whichever occurs first. The water flow meter shall be installed, operated and maintained in accordance with K.A.R. 5-1-4 through 5-1-12. As required by K.S.A. 82a-732, as amended, and K.A.R. 5-3-5e, the owner shall maintain records and report the reading of the water flow meter and the total quantity of water diverted annually to the Chief Engineer by March 1 following the end of each calendar year.
- 8. Installation of the works for diversion of water shall be completed on or before December 31, 20_____, or within any authorized extension of time. By March 1, 20_____ the applicant shall notify the Chief Engineer that construction of the works for diversion has been completed, on the form provided by the Chief Engineer, as required by K.A.R. 5-8-4e.
- 9. The completed well log shall be submitted with the required notice.
 Applicable Not Applicable
- 10. All diversion works into which any type of chemical or other foreign substance will be injected into the water shall be equipped with an in-line, automatic, quick-closing check valve capable of preventing pollution of the source of the water supply. The check valve(s) shall be installed, operated and maintained in accordance with K.A.R. 5-3-5c. Applicable Not Applicable
- 11. Additional Conditions are attached. Yes No
- 12. In accordance with K.S.A. 82a-708a, as amended, and K.A.R. 5-5-14, all of the owners of the authorized place(s) of use of water appropriated under the above-referenced file number are responsible for compliance with its terms, conditions and limitations, as amended and/or supplemented by this Summary Order, and with applicable provisions of the Kansas Water Appropriation Law and the Rules and Regulations promulgated thereunder. Failure to comply with these provisions may result in civil penalties pursuant to K.S.A. 82a-737, as amended, and/or the suspension or revocation and dismissal of the water or appropriation right or any other enforcement actions authorized by law.

Administrative Appeal and Effective Date of Order

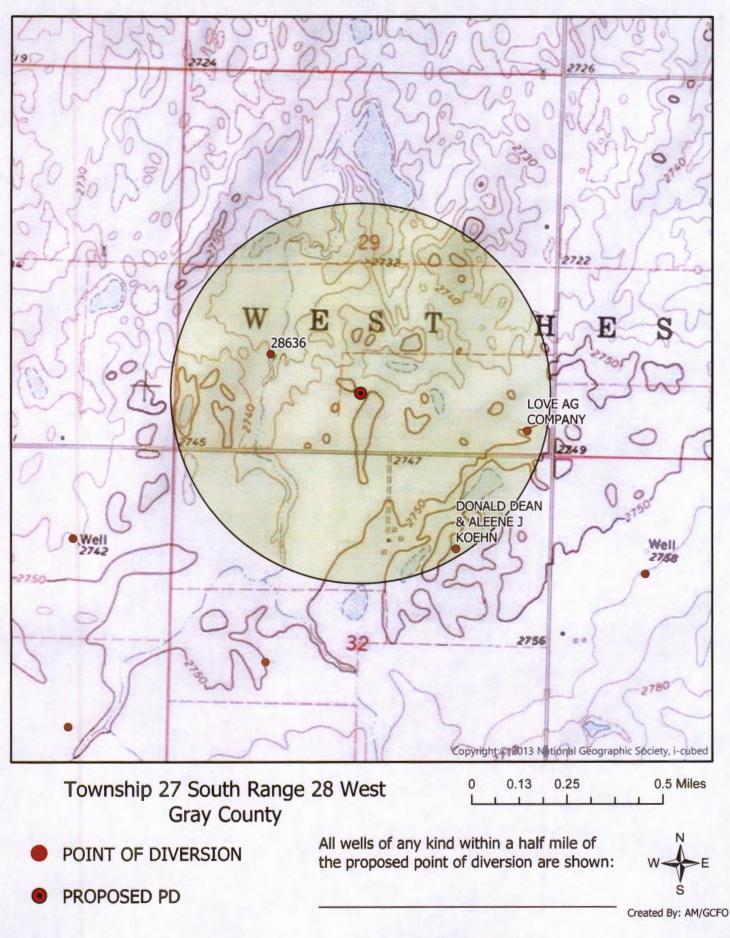
If you are aggrieved by this order, pursuant to K.S.A. 82a-1901, you may request an evidentiary hearing before the Chief Engineer or request administrative review by the Secretary of Agriculture. A request for hearing by the Chief Engineer must be filed within **15 days** of service of this Order and a request for administrative review by the Secretary must be filed within **30** days pursuant to K.S.A. 77-531. Any request for administrative review must state a basis for review pursuant to K.S.A. 77-527. File any request with Kansas Department of Agriculture, Legal Division, **1320 Research Park Drive, Manhattan, KS 66502.** Failure to timely request a hearing or review may preclude review under the Kansas Judicial Review Act.

For Use by Register of Deeds

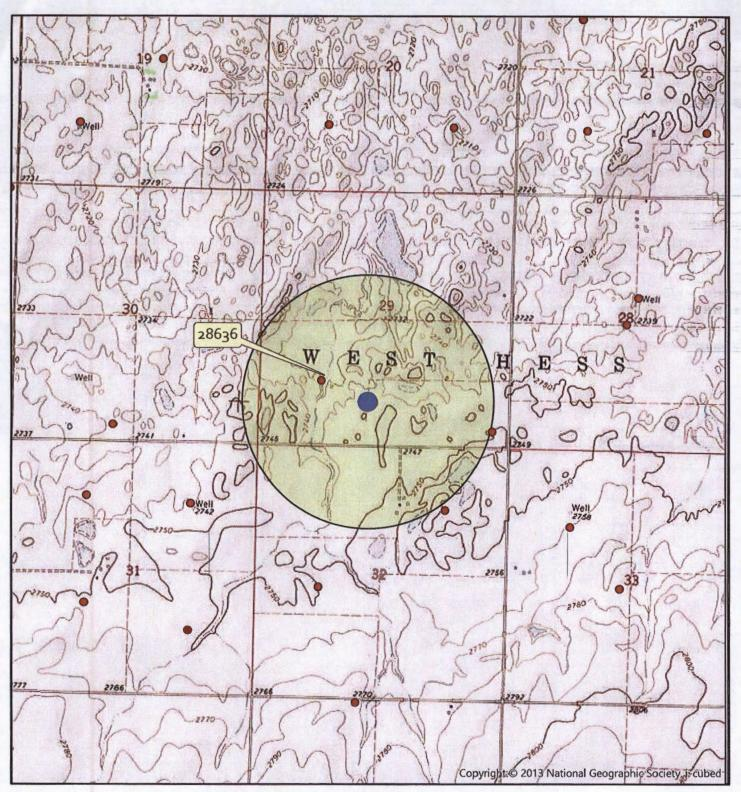
FOR OFFICE USE ONLY <u>APPLICATION APPROVED AND</u> <u>SUMMARY ORDER ISSUED</u>

By:	all and a second se
Duly Authorized De	signee of the Chief Engineer
(Print Name): Division of Water Resource	s - Kansas Department of Agriculture
Date of Issuance:	
State of Kansas)) SS
County of)
Acknowledged before me on	
by	
Signature:	
	Notary Public
My commission expires:	
	(Notary Seal)

CHANGE IN POINT OF DIVERSION FILE NO. 28636



CHANGE IN POINT OF DIVERSION 28636



Township 27 South Range 28 West GY County

All wells of any kind within a half mile of the proposed point of diversion are shown:

W

PROPOSED PD

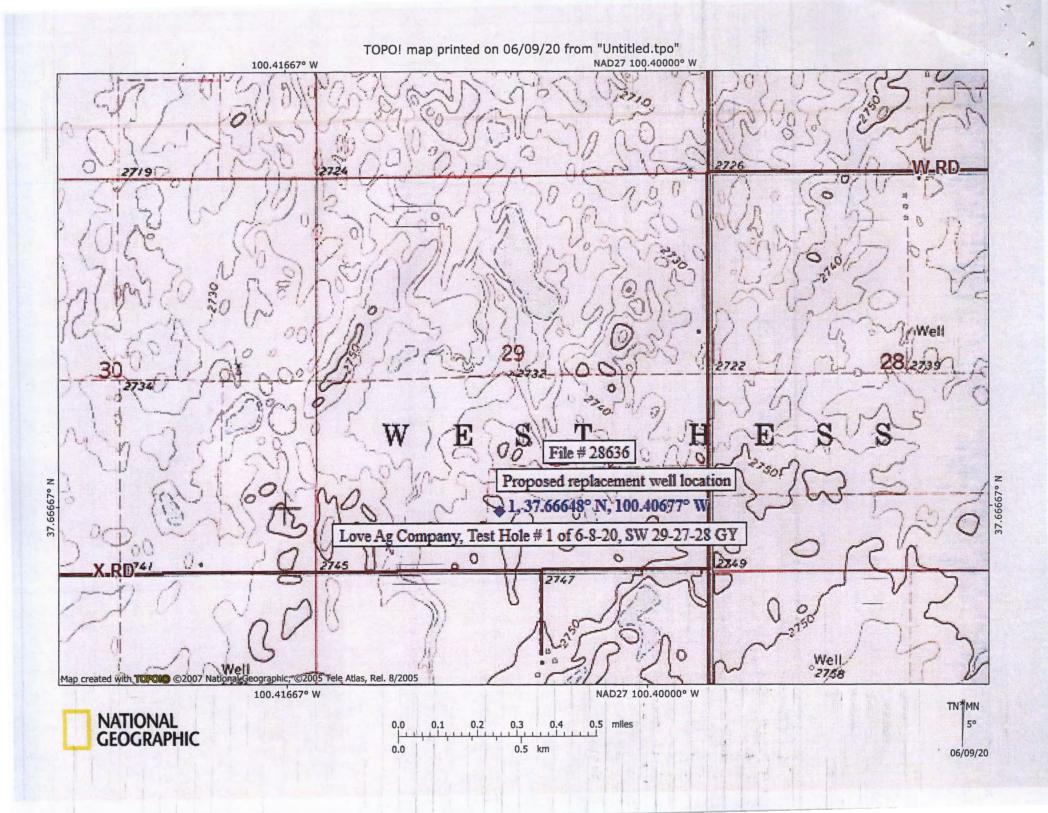
POINT OF DIVERSION

Created By: AT/GCFO

3795 W. Garden C PH: 620-2		7846	REG	PO Box 639 Garden City, KS 67846 Fax: 620-277-0224 2863 j
4 1 1			inter t	-ove 620-846-0222 °631
Custome Street Ad	Idress:	Love Al	<u>G Com</u> 4506	W0#: 20324 Date: 6-8-20 Road IS Test #: I ELOG: Y25
County:		Quarter	SW	Section: 29 Driller: Dale Guinon Township: 27 Range: 28
Location				GPS: N37,66648 W 100,40677
Rig #:	10002	A gen alere		Elevation: 2744 Static WL: 185' Estimated?
to Anite	wanie (h.	the Manager States	- 1- Constitution	Proposed Well Depth 258
-		Footage	Contraction of	WELLLOCATION 20'SUMP
%	From	Pay	То	Description of Strata
10	0		2	Fine Sand "Top Soil"
	2		11	Fine Sand w/little Clay Miked
	111		59	Brown Sandy Clay
	59		65	Fine Sand
and the second second	65	1124	94	Brown + White Sandy Clay W / Fre Lime Rock Strips
E States	94	in the	160	Finz Mid Course Sand Small Med Large. Gravel
	160		179	Fine Med Course Sand Small Med Gravel
35	179	- 53	238	Fine Med Course Sand Small Med Large Gravel SoapStone
	238		240	Black Shale
1.1.1	270		230	Mack Shall
- A A A A A A A A A A A A A A A A A A A		The states		
- telescont	1123	Marine and Annual P		
		See Service	1. Contraction	
Same Street	and the second state	1. Andrews .	1975 (The 19	
	- Contraction			
A CONTRACTOR OF THE OWNER		and the factor of		5 0 1 2 1
		- Landard Com	a and the second se	Super Gel X - 4
The second second				Grout -2 Hole Plug -5
-			100	Perma Plus -1
			2011	Perma Plug -1 4814 Drag Black -1
	1.1.3	and the second		
	-		man	
and the second				
		C. Contention		
		and the second s		
	Carl Barrie	1997 A.M.		
T /Elsa				
	1	N. S. C. S.	S. all all	
		and a strong server	-	
and the second of				
O STREET				
_			1000	
1	1	1	and the second	
La diastra 1	-		and the second	
L		and the second		

|

•



Garden City Field Office 4532 W. Jones, Suite B Garden City, KS 67846

Mike Beam, Secretary



Phone: 620-276-2901 Fax: 620-276-9315 www.agriculture.ks.gov

Laura Kelly, Governor

June 15, 2020

DONALD DEAN & ALEENE J KOEHN Attn: DONALD KOEHN II 18502 X RD CIMARRON, KS 67835

> RE: Water Right, File No. 28636

Dear Sir or Madam:

This is to advise you that Greg Love has filed an application for approval of the Chief Engineer, Division of Water Resources, Kansas Department of Agriculture, to change the point of diversion under the above referenced applications. An irrigation well is proposed to be relocated to the NE¹/₄SE¹/₄SW¹/₄ of Section 29, Township 27 South, Range 28 West, Gray County.

You can find the complete applications posted by water right file number as referenced above at: https://agriculture.ks.gov/divisions-programs/dwr/water-appropriation/notices

You are notified on this proposed point of diversion (well) so that you may furnish this office with any comments or other information you want to submit. Such comments or other information must be received in this office within 15 days from the date of this letter.

Should you have any questions, please feel free contact this office. If you would prefer, you could arrange an appointment for additional assistance. Please refer to the file number when you contact us if you wish to discuss a specific file.

Sincerely,

1-6/

Austin J. McColloch

Assistant Water Commissioner

AM: enclosures

pc:

GROUNDWATER MANAGEMENT DISTRICT NO. 3