Kansas Department of Agriculture Division of Water Resources

CHANGE: P/U WORKSHEET

1. File Number: 44888	2. Status Change Date: /2-22~2020	3. Change Num:	4. Field Office:	5. GMD:
6. Status: ☐ Approved ☐ Der	nied by DWR/GMD	Dismiss by Reques	st/Failure to Return	7. Filing Date of Change: 12/11/2020
8a. LANDOWNER, applicant, WUC New to system ☐ GREAT AMERICAN LAN 330 ROAD D ROLLA, KS 67954-5506	Person ID Add Seq#	TRUST 14644	vstem	Person ID 41104 Add Seq# SULLIVAN LIVING 8-8031
8b. Landowner(s), New to system JACK HAYWARD PO BOX 975 CANYON, TX 79015-182	Person ID 30166 Add Seq#	330 RC	vstem □ NTERPRISES IN	
9. Documents and Enclosure(s): Documents and Enclosure(s): Documents and Enclosure(s): Documents	Seal	□ N & P Form	☐ Water Tube ☐	Driller Copy
10. Use Made of Water From:	2 2 3 9	To: _		
80 15 78 E			Date Prepared: 12/1 Date Entered:	1 7/20 By: MAM By:

File No. 44888	11. County:	sv	Bas	sin: CF	ROOK	ED CI	REEK			St	tream:	ĮT Š						Fo	ormation Code:	Special Use:
12. Points of Diversion CHK MOD DEL PDIV ENT Qualifier	S	Т	R	ID		'N	'W		Com	ment	(AKA I	Line)			Authori:	uantity zed Quantity af		A Rate gpm		Overlap PD Files
HK 87455																				
									H											
3. Storage: Rate	1	NF	Quar	ntity					ac/ft	Ad	ddition	al Rat	e				_ NF	Addi	tional Quantity _	ac/ft
4. Limitation:	af/yr a	at				gpm (_				cfs) wh	hen co	mbine	d with	file nu	umber((s)				
Limitation:																				
5. 5YR Allocation: Allocation	Туре	Sta	ırt Year			5 YR	Amou	nt		Amo	ount Ur	nit		Base	Acres		Coi	mment _		
6. Place of Use			NE	Ξ1/4			NV	V¹/4			sv	V1/4			s	E1/4		Total	Owner Chg	? Overlap Files
ODD DEL ENT PUSE S T R	ID	NE 1/4	NW 1/4	SW 1/4	SE 1/4	NE 1/4	NW 1/4	SW 1/4	SE 1/4	NE 1/4	NW 1/4	SW 1/4	SE 1/4	NE 1/4	NW 1/4	SW 1/4	SE 1/4			
OD 9795 1 35 39		31.5	31.5							II,								63	8b yes 40132, 4015	1849, 10447,27000, 6
OD 15177 36 34 39\	V 03							5	5									10	8c No 1 40132, 4015	849, 10447,27000, 6
OD 21013 35 34 39	W 02													31	31	31	31	124	8c No 1 40132, 4015	849, 10447,27000, 6
OD 37341 36 34 39	W 01							29		31	38	22	17	35	35	22	22	222		849, 10447,27000,
NT ? 31 34 3	88W ?							(2) (2)		31	31	L-3 31	L-4 31					124	8a No 1 40132, 4015	849, 10447,27000, 66
NT ? 36 34 39	w ?		120	5	5				50									10		849, 10447,27000,

Garden City Field Office 4532 W. Jones, Suite B Garden City, KS 67846



Phone: 620-276-2901 Fax: 620-276-9315 www.agriculture.ks.gov

Mike Beam, Secretary

Laura Kelly, Governor

December 22, 2020

GREAT AMERICAN LAND LLC 330 ROAD D ROLLA, KS 67954-5506

RE: Water Right, File Nos. 1849, 10447, 27000, 40132, 40156, 44888

Dear Sir:

Enclosed are the orders executed by the designee of the Chief Engineer, Division of Water Resources, Kansas Department of Agriculture, approving the applications for change under the above referenced file numbers.

Your attention is directed to the enclosures and to the terms, conditions, and limitations specified in the approvals for change. A condition of these approvals are that an acceptable water flow meter must be installed on the diversion works authorized under the referenced file numbers and meet current specifications. Please return the required notification of completion of the diversion works and installation of the required meter as soon as these actions are completed.

Since the orders modify the original documents referred to above, they should be recorded with the Register of Deeds as other instruments affecting real estate.

Should you have any questions, please feel free contact this office. If you would prefer, you could arrange an appointment for additional assistance.

Sincerely,

Michael A. Meyer Water Commissioner

MAM enclosures

pc: GMD3

CERTIFICATE OF SERVICE

On this 22nd day of December 2020, I hereby certify that the foregoing Approvals of Application for Change in Place of Use, Water Right, File Nos. 1849, 10447, 27000, 40132, 40156, 44888 dated 22nd day of December 2020 was mailed postage prepaid, first class, US mail to the following:

GREAT AMERICAN LAND LLC 330 ROAD D ROLLA, KS 67954-5506

Pc:

JACK HAYWARD PO BOX 975 CANYON, TX 79015-1826

CONRAD E & IVA M SULLIVAN LIVING TRUST 14644 SW 160TH ST ROSE HILL, KS 67133-8031

BEE ENTERPRISES INC 330 ROAD D ROLLA, KS 67954-5506

GROUNDWATER MANAGEMENT DISTRICT NO. 3

Division of Water Resources Staff

Submit completed application to: Kansas Department of Agriculture Division of Water Resources Field Office for your area.

Call for address:

Topeka -- (785) 296-5733 Stafford - (620) 234-5311 Stockton -- (785) 425-6787 Garden City -- (620) 276-2901 http://agriculture.ks.gov/dwr

DWR FIELD OFFICE APPLICATION FOR APPROVAL TO CHANGE THE PLACE OF **USE AND/OR THE** POINT OF DIVERSION



STATE OF KANSAS

Filing Fee Must Accompany the Application, K.S.A. 82a-708b(b), as amended. Fee Schedule is on the third page of this application form.

Paragraph Nos. 1, 2, 3 & 5 must be completed. Complete all other applicable portions. If change in point of diversion is greater than 100 feet, or if place of use will be changed, include a topographic map or detailed plat showing the authorized and proposed point(s) of diversion and/or place of use.

						ı	File No	. 4488	8										RECEIVED 4.25 p C 11 202
1. A	pplicati	on is he	ereby n	nade f	or appi							the (ch		ne or b	ooth):		D		n City Field O
u	nder the	water	right v	vhich is	s the s	ubject	of this	applic	ation i	n acco	ordanc	e with	the co	ndition	s desc	ribed I	below.		
Т	he sour	ce of s	upply is	s:		A 6	round	water			Surfa	ce wat	ər						
	lame ar						AMER	RICAN	LAND	LLC									V
	30 ROA			2011		-							-						
	hone N				-						ss:					-			
1	lame an	a addre	ess of	vvater	Use C	orresp	onden	t: NO	CHAN	IGE							38		
-	hone N	umber	1	1					Email	addra	00.								
	he pres					7			Lillali	addie	55.								
	wner of						RICAL	MIAN	DIIC										
	111101 0			and the same	330 R						6				-				
(1	f there is																		
					=1/4				V¼			SV	V¼			SI	Ε¼		TOTAL
Sec.	Twp.	Range	NE1/4	NW%		SE¼	NE%	NW%		SE14	NE1/4			SE1/4	NE¼	NW1/4	SW1/4	SE%	ACRES
36	34	39W										39.5			30	30	39	39	275
				100															
C	this applement of there is	Land -	- NA	AME:	GREAT 330 RG	T AME	RICAL , ROL	LA, KS	D LLC 6795	4-550	6	ace of	use b	e chan	ged to				
				NE	1/4			NV	V¼			SV	V¼			SI	E¼		TOTAL
Sec.	Twp.	Range	NE1/4	NW1/4	SW1/4	SE1/4	NE1/4	NW14	SW1/4	SE¼	NE14	NW%	SW1/4	SE1/4	NE%	NW%	SW1/4	SE¼	ACRES
36	34	39W									31	38	22.	17	35	35	22	22	222
31	34	38W									31	31	3/1	31	31	21	21	<i>1</i> 51	124
											+NU	V = C0	73	5W	COT	4		1	
F	or Offic	e Use	Only:	Code		Fe	e \$ <u>~</u>	90,00	TR	#		Re	celpt	Date <u>!</u>	2-11-	20	Chec	k#	233

5.	Presently authorized point of	diversion:			
	One in the				
	of Section				
	in Co	ounty, Kansas,	_ feet North _	feet West of S	Southeast corner of section.
7418	Authorized Rate				
	(DWR use only: Computer II	No GP:	s	feet North	feet West)
	☐This point will not be changed	☐This point will be change	d as follows:	No change, point better d	escribed with GPS as follows:
	Proposed point of diversion:			/	
	One in the				
	of Section	, Township		South, Range	,
	in Co	ounty, Kansas,	_ feet North	feet West of S	Southeast corner of section.
	Proposed Rate				
L	This point is: Additional We	II ☐ Geo Center List of	ther water righ	its that will use this point	
-					
6.	Presently authorized point of	diversion:			
	One in the	Quarter of the		Quarter of the	Quarter
	of Section	, Township		South, Range	
	in Co	unty, Kansas,/	feet North _	feet West of S	Southeast corner of section.
	Authorized Rate	Authorized Quantity _		Depth of well	(feet)
	(DWR use only: Computer ID				
	This point will not be changed	This point will be change	d as follows:	No change, point better de	escribed with GPS as follows:
	Proposed point of diversion:	(Complete only if change	e is requeste	d or if existing point is	better described by GPS)
	One in the	Quarter of the		Quarter of the	Quarter
	of Section	, Township		South, Range	,
	in Co	ounty, Kansas,	_ feet North	feet West of S	Southeast corner of section.
	Proposed Rate				
L	This point is: Additional We	II Geo Center List of	ther water righ	ts that will use this point	
7.	The changes herein are desired	d for the following reasons	s?		
	(please be specific)		200	North	
			500 300	200 100 <u>0</u>	
			E		
8.	If a well, is the test hole log attac	hed? Yes No	200	-1A1+1=	1 + 1 + 1 = 200
			200	-1/+ + + =	1 + 1 + 1 = 200
9.	The change(s) (was)(will be) con	pleted by?	E	/ =	\=
			100	4 + + + + =	1 + 1 + 1 100
40	If the waint of diversion is a coult.		1		4
10.	If the point of diversion is a well:		W		
	(a) What are you going to do wi	th the old well?	vvestor	atuuluutuuluutuu 👼 u	Timini in
			1		
	(h) Mhan will this be done?		100	1+1+1=	1 + 1 + 1 1 100
	(b) When will this be done?		E	\ <u>=</u>	/3
44	Constitution Management Distri	-t	10 and E		1 1 1 1 1 1 1 1 1 1 1 1 1 1 1 1 1 1 1 1
11.	Groundwater Management Distriction	ct recommendation attached	1? 200 =	-14 + =	1 + 1 + 1 = 200
	Lies Livo			- =	-/- =
12.	Assisted by MM/DWR		- Eu		deminimization and
			300	200 100 0 South	100 200 300 Scale: 1 hashmark=10 ft
13a.	If the proposed point of diversion feet but within 2,640 feet of the ex	will be relocated <u>more than 3</u> disting point of diversion, atta	ach 13b.lf the	proposed point of diversion	n will be relocated within a 300

feet but within 2,640 feet of the existing point of diversion, attach a topographic map or aerial photograph. For groundwater sources, show all wells (including domestic) within one-half mile of the proposed point of diversion and the names and mailing addresses of the owners. For surface water sources, show the names and addresses of the landowner(s) one-half mile downstream and one-half mile upstream from your property lines

foot radius of the existing point of diversion, indicate its location on the diagram shown above in relation to the existing point of diversion. The proposed point of diversion must be located within the circle shown above. (PLEASE NOTE: The "X" in center of diagram above represents the presently authorized point of diversion.)

APPLICATION FOR APPROVAL TO CHANGE THE PLACE OF USE AND/OR POINT OF DIVERSION

SUPPLEMENTAL SHEET

FILE NO. <u>1849, 10447, 27000, 40132, 40156, 44888</u> MAKE ADDITIONAL COPIES AS NECESSARY

	ADD	RESS:		1464	4 SW	160TH	ST. R	OSF H	HLL. K	S 671	33-80	31							
		1.200.			=1/4				N ¹ / ₄				V¼			SE	1/4		TOTAL
Sec.	Twp.	Range	NE1/4		SW1/4	SE1/4	NE1/4	NW1/4	SW1/4	SE1/4	NE1/4		SW1/4	SE¼	NE1/4	NW¼		SE1/4	ACRES
36	34	39W						-2	29										31
35	34	39W	12			39									38.5	32.5	32.5	32.5	187
wner	of Lan					ROXAN					Attn	: JACK	HAY	NARE)				
	ADD	RESS:				5, CAN	YON,			1826									
					E¼				N1/4	DE4/	AUC4/		V%	OF4	NEW		CMM/	CE1/	ACRES
Sec.	Twp.	Range	NE1/4	NW1/4	SW1/4	SE1/4	NE1/4	NW1/4	SW1/4	SE1/4	NE1/4	NW1/4	SW1/4	SE1/4	NE%	NW¼	SW¼	SE1/4	
1	35	39W	30	30														39.1	60
			94.				9 30										-		4.77
-	unara	Land -	NI/	A NATE:			<u> </u>		Ter Self								and tone most		
J	WIIEI U			ESS:															
				MI	E¼		TAV.	NI	N1/4			SV	V¼			SE	=1/4		TOTAL
Sec.	Twp.	Range	NE1/4	1	SW1/4	SE1/4	NE¼	NW¼	SW1/4	SE1/4	NE1/4	NW1/4		SE1/4	NE%			SE1/4	ACRES
000.	149.	range	III./A	1444/4	GVV/A	UL/4	INLA	111474	01174	OLIA	11274	111174	OWN	02,4	14.74				
			-	Land Committee						F	H	The same control							
		d: If th					_	-					the pla	ace of	use be	chang	ged to		
		Land -	NA		CONF	RADE	& IVA	M SU	LLIVA	N LIV	ING T	RUST		ace of	use be	chang	ged to		
		Land -	NA	AME: ESS:	CONF 14644	SW 1	& IVA 60TH	M SU ST, RO	DSE H	N LIV	NG TI S 6713	RUST 33-803 sv	1 V¼			SI	E¼		
	wner of	Land -	NA	AME: ESS:	CONF 14644	SW 1	& IVA 60TH	M SU ST, RO	DSE H	N LIV	ING T	RUST 83-803	1 V¼		use be		E¼	SE¼	ACRES
0	Twp.	Range 39W	ADDR	AME: ESS:	CONF 14644	SW 1	& IVA 60TH	M SU ST, RO	DSE H	N LIV	NG TI S 6713	RUST 33-803 sv	1 V¼		NE¼	SI NW¼	=¼ SW¼	SE¼	ACRES
Sec.	wner of	Land -	ADDR	AME: ESS:	CONF 14644	SW 1	& IVA 60TH	M SU ST, RO	DSE H	N LIV	NG TI S 6713	RUST 33-803 sv	1 V¼			SI	E¼		ACRES
Sec. 36 35	Twp. 34 34	Range 39W 39W	ADDR	AME: ESS: NI NW%	CONF 14644 E¼ SW¾	SE%	& IVA 60TH : NE1/4	M SU ST, RO NW	SW%	N LIV	NG TI S 6713	RUST 33-803 sv	1 V¼		NE¼	SI NW¼	=¼ SW¼	SE¼	ACRES
Sec. 36 35	Twp. 34 34	Range 39W 39W	NE%	AME: ESS: NW1/A NW2/A	CONF 14644 5W% SW%	SE%	& IVA 60TH: NE%	M SU ST, RO NW NW%	SW%	N LIV	NE½	RUST 33-803 sv	1 V¼		NE¼	SI NW¼	=¼ SW¼	SE¼	ACRES
Sec. 36 35	Twp. 34 34	Range 39W 39W	NE%	AME: ESS: NI NW%	CONF 14644 5W% SW%	SE%	& IVA 60TH: NE%	M SU ST, RO NW NW%	SW%	N LIV	NE½	SV NWW	1 vv swv		NE¼	Si NW% 31	E1% SW% 31	SE¼	10 124
Sec. 36 35	Twp. 34 34 wner o	Range 39W 39W	NE%	AME: ESS: NI NW% AME: ESS:	E¼ SW% BEE E 330 R	SE%	& IVA 60TH: NE%	M SU ST, RO NW NW%	SWW 5 6795	N LIV ILL, K	NE%	SV NWW	1 SW%	SE%	NE½ 31	SI NW% 31	31 SW%	SE½ 31	10 124 TOTAL
Sec. 36 35 O	Twp. 34 34 wner o	Range 39W 39W	NE%	AME: ESS: NI NW% AME: ESS:	E¼ SW¼ BEE E 330 R	SE%	& IVA 60TH: NE%	M SU ST, RO NW NW%	SE H	N LIV	NE½	SV NWW	1 8W%		NE¼	Si NW% 31	31 SW%	SE½ 31	10 124 TOTAL ACRES
Sec. 36 35	Twp. 34 34 wner o	Range 39W 39W	NE%	AME: ESS: NI NW% AME: ESS:	E¼ SW% BEE E 330 R	SE%	& IVA 60TH: NE%	M SU ST, RO NW NW%	SWW 5 6795	N LIV ILL, K	NE%	SV NWW	1 SW%	SE%	NE½ 31	SI NW% 31	31 SW%	SE½ 31	ACRES 10 124 TOTAL
Sec. 36 35 O	Twp. 34 34 wner o	Range 39W 39W	NE%	AME: ESS: NI NW% AME: ESS:	E¼ SW¼ BEE E 330 R	SE%	& IVA 60TH: NE%	M SU ST, RO NW NW%	SWW 5 6795	N LIV ILL, K	NE%	SV NWW	1 SW%	SE%	NE½ 31	SI NW% 31	31 SW%	SE½ 31	10 124 TOTAL ACRES
Sec. 36 35 O	Twp. 34 34 wner o	Range 39W 39W f Land - Range 39W	NE% NE% NE%	AME: ESS: NW/A AME: ESS: NW/A AME:	E¼ SW¼ BEE E 330 R SW¼	SE% SE% SE% SE%	NE% PRISE PROLI	M SU ST, RC NW NW%	SWW 5 6795	N LIV ILL, KS SE% 5 4-5506 SE%	NE½ NE½	SV NWW	SW%	SE¼	NE½ 31	SI NW% 31	31 SW%	SE½ 31	10 124 TOTAL ACRES
Sec. 36 35 O	Twp. 34 34 wner o	Range 39W 39W f Land - Range 39W	NE% NE% NE%	AME: ESS: NI NW% AME: ESS: NW AME: ESS:	E% SW% BEE E 330 R SW% 5	SE% SE% SE% SE%	NE% PRISE PROLI	M SU ST, RO NW/A NW/A ES INC LA KS NW/A RD TH	SWA 5 6795 WA SWA SWA SWA SWA SWA SWA SWA SWA SWA	N LIV ILL, KS SE% 5 4-5506 SE%	NE½ NE½	SV NWW	SW% SW% SW%	SE¼	NE½ 31	SI NW¼	31 SW4 SW4	SE½ 31	TOTAL AGRES
Sec. 36 35 O	Twp. 34 34 wner of	Range 39W 39W F Land -	NE% NE% NE% ADDR NE% ADDR	AME: ESS: NI NW% AME: ESS: N AME: ESS:	SWYA SWYA SWYA SWYA SWYA SWYA SWYA SWYA	SE% SE% SE% SE% SOURCE SE% SE% SE% SE% SE% SE% SE% S	RPRISE O ROLL	M SU ST, RC NW NW%	SWA 5 6795 WA SWA SWA SWA SWA SWA SWA SWA SWA SWA	SE1/4 5 5 SE1/4 SE	NE% NE% NE%	SV NWW	SW/A SW/A SW/A	SE%	NE% 31	SI NW% 31 SI NW%	31 SW% SW%	SE½ 31 SE½	TOTAL ACRES
Sec. 36 35 O	Twp. 34 34 wner of	Range 39W 39W f Land - Range 39W	NE% NE% NE%	AME: ESS: NW% AME: ESS: N NW% AME: NW%	EXA BEE E 330 R EXA SWX SWX SWX SWX SWX	SE% SE% SE% SE% SOURCE SE% SE% SE% SE% SE% SE% SE% S	RPRISE O ROLL	M SU ST, RC NW NW%	SWA 5 6795 WA SWA SWA SWA SWA SWA SWA SWA SWA SWA	SE1/4 5 5 SE1/4 SE	NE½ NE½	SV NWW	SW% SW% SW%	SE%	NE% 31	SI NW% 31 SI NW%	31 SW1/4 SW1	SE½ 31 SE½	TOTAL ACRES

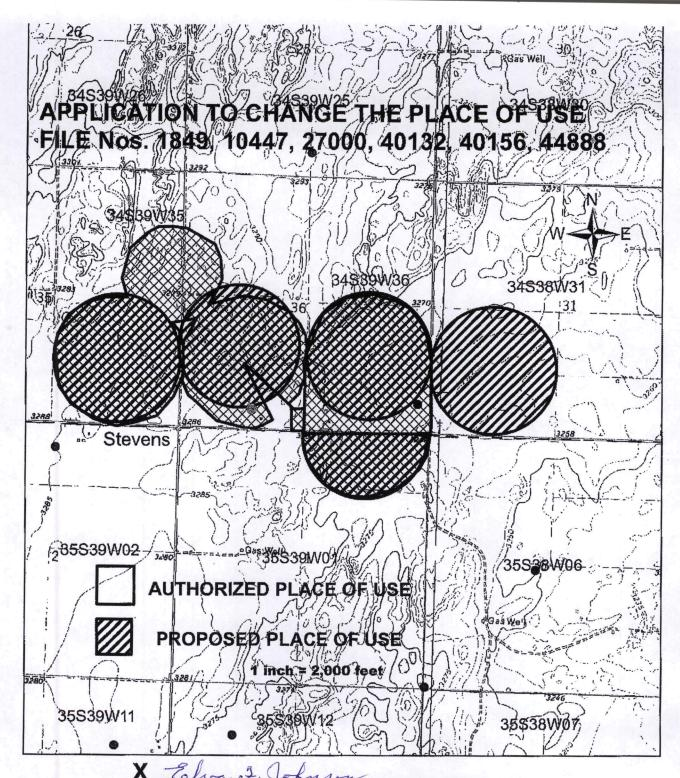
14. If the	proposed groundwater point of diversion is 300	or tewer teet from the existing point of diversion, complete the following:
		ne currently authorized place(s) of use identified in this application? st sign this application.)
	affected if this application is approved as reques	currently authorized place(s) of use identified in this application be adversely sted? ust sign this application.)
		will there be substantial damage to property, public health or safety? st sign this application.)
or a chan		nt of diversion, a groundwater change in point of diversion greater than 300 feet, ed by all owners of the currently authorized place of use, or their duly authorized tion).
age and their be contain	I the owner, the spouse of the owner, or half, in regards to the water right(s) to veed in this application are true, correct an	oath or affirmation and under penalty of perjury, that I am of lawful a duly authorized agent of the owner(s) to make this application on which this application pertains. I further verify that the statements of complete. 2. Kansas, this 27 day of 49 (2) 20 20
Dated at	7 7 7 1,33 pm	, Kansas, this , day of , 20, 20
Lin	Aullian I Rust &	
7	(Owner)	(Spouse)
1	n Sullivan IRUSTE	B
	(Please Print)	(Please Print)
	(Owner)	(Spouse)
-	(Please Print)	(Please Print)
	(Owner)	(Spouse)
State of K	(Please Print) Kansas F B U + I + V	TAYLOR R. GILLESPIE (Please Print) Notary Public - State of Kansas My Appt. Expires & - 21 - 28
I herel	by certify that the foregoing application w.	as signed in my presence and sworn to before me this $\frac{277}{}$ day
My Comm	nission Expires 8 - 21 - 22	Notary Public
		o be complete, all of the applicable portions of the application form must be completed with natures of all the appropriate owners' must be affixed to the application and notarized; and
accurate in	nformation; maps, if necessary, must be included; sign priate fee must be paid.	
accurate in		FEE SCHEDULE

14. If the proposed groundwater point of diversion is 300 or fewer feet from the	e existing point of diversion, complete the following:
(a) Does the undersigned represent all owners of the currently authorized ☐ Yes ☐ No (If no, all owners must sign this application	
 (b) Will the ownership interest of any owner of the currently authorized affected if this application is approved as requested? ☐ Yes ☐ No (If yes, all owners must sign this application) 	
(c) If this application is not approved expeditiously, will there be substant ☐ Yes ☐ No (If no, all owners must sign this application	
If the application proposes a surface water change in point of diversion, a group or a change in place of use, the application must be signed by all owners of the agent (attach notarized statement authorizing representation).	
I hereby verify, being first duly sworn upon my oath or affirmation age and the owner, the spouse of the owner, or a duly authorized their behalf, in regards to the water right(s) to which this application are true, correct and complete.	agent of the owner(s) to make this application on
Dated at Stevens County, Kansas, this 2	day of MA7 , 20) 6.
- Elva Johnson (Owner)	(Spouse)
Elva Johnson Manggan, Great Am (Please Print) / BEE Ente	Please Print)
(Owner)	(Spouse)
(Please Print)	(Please Print)
(Owner)	(Spouse)
(Please Print)	(Please Print)
State of Kansas County of Story Sto	
I hereby certify that the foregoing application was signed in my portion of	presence and sworn to before me this 21 day
My Commission Expires	Notary Public
ONLY COMPLETE APPLICATIONS WILL BE PROCESSED. To be complete, all of the accurate information; maps, if necessary, must be included; signatures of all the appropriate fee must be paid.	applicable portions of the application form must be completed with riate owners' must be affixed to the application and notarized; and
FEE SCHEDULE	
Each application to change the place of use or the point of diversion under this forth in the schedule below: Make checks payable to: Kansas Department o (1) Application to change a point of diversion 300 feet or less	f Agriculture \$100 \$200

14. If th	ne proposed groundwater point	of diversion is 300 or fewe	r feet from the ex	isting point of di	version, complete the f	ollowing:
(a)	Does the undersigned represe ☐ Yes ☐ No (If r	ent all owners of the curren no, all owners must sign th		ice(s) of use ide	ntified in this applicatio	n?
(b)	Will the ownership interest of affected if this application is ap ☐ Yes ☐ No (If y			e(s) of use ider	ntified in this application	n be adversely
(c)	If this application is not approv ☐ Yes ☐ No (If i	red expeditiously, will there no, all owners must sign th		amage to prope	rty, public health or saf	ety?
or a cha	oplication proposes a surface wa ange in place of use, the applica attach notarized statement autho	tion must be signed by all				
age an	by verify, being first duly so d the owner, the spouse of ehalf, in regards to the wa ned in this application are	f the owner, or a duly iter right(s) to which t	authorized age his application	ent of the own	er(s) to make this a	application on
Dated a		Kans	as this 15t	day of	December	20 20
5	and M. Hayward	Trustee		CALLED TO THE CONTROL OF THE CONTROL	(Spouse)	
					(Opodac)	
	(Please Print)	1		(Please Print)	
	(Owner)				(Spouse)	
	(Please Print)			(Please Print)	3 (C)A
	(Owner)			, y a a a a a a a a a a a a a a a a a a	(Spouse)	
State of	TEXAS (Please Print Kansas of Randau	ss s	PATRICIA L. AI My Notary ID # 12 Expires March 1	8730756	(Please Print)	E. M. E. C. S.
of	reby certify that the foregoin	g application was sign	ed in my pres	ence and swo	rn to before me thi	s <u>IST</u> day
My Con	nmission Expires 03-11	-2024	Do-	itema	Notary Public	land
accurate	OMPLETE APPLICATIONS WILL Be information; maps, if necessary, mopriate fee must be paid.	E PROCESSED. To be comust be included; signatures of	plete, all of the app all the appropriate	licable portions of owners' must be	the application form must	be completed with and notarized; and
		FEE S	CHEDULE			
	oplication to change the place of the schedule below: Make check (1) Application to change a po (2) Application to change a po (3) Application to change the p	f use or the point of divers cks payable to: Kansas D Int of diversion 300 feet or int of diversion more than	ion under this ser lepartment of Ag less	griculture		\$100

SUMMARY ORDER APPROVING APPLICATION FOR CHANGE AND IMPOSING CONDITIONS

pro Wit	ovisions of the Kansas Water Appropriation Law, K.S.A. 82a-7	Bb, as amended, and K.A.R. 5-5-1, et seq. and other applicable 701 et. seq., and rules and regulations promulgated thereunder, this Summary Order does not change the terms, conditions and
		requesting that the place of use and / or point of ef be changed as described in the application.
2.	On and after the effective date of this summary order, the auti	norized place(s) of use shall be located substantially as shown on age the place of use. Applicable Not Applicable
3.	The change in point of diversion shall not impair existing right previously authorized. The point of diversion authorized by radius of the authorized point(s) of diversion. ☐ Applicable	ts and shall be limited to the same source or sources of water as this summary order shall be located within afoote Not Applicable
4.	The point(s) of diversion described herein is administrative Positioning System (GPS), as described in the application.	y corrected to be more accurately described using the Global Applicable Not Applicable
5.	The point(s) of diversion authorized herein shall not actually authorized point(s) of diversion.	pe located more than feet from the previously that the previously the previous of the p
6.	As required by K.A.R. 5-3-5d, if the works for diversion is a woor other device suitable for making water level measuremer K.A.R. 5-6-13. Applicable Thoroxogaran	ell with a diversion rate of 100 gallons per minute or more, a tube ats shall be installed, operated and maintained in accordance with
7.	December 31, 20_2/_, or before the first use of water, operated and maintained in accordance with K.A.R. 5-1-4 to	perly Install an acceptable water flow meter on or before whichever occurs first. The water flow meter shall be installed, nrough 5-1-12. As required by K.S.A. 82a-732, as amended, and the reading of the water flow meter and the total quantity of water by the end of each calendar year.
8.	Installation of the works for diversion of water shall be of authorized extension of time. By March 1, 20 the aworks for diversion has been completed, on the form providing Applicable Not Applicable	completed on or before December 31, 20, or within any applicant shall notify the Chief Engineer that construction of the ded by the Chief Engineer, as required by K.A.R. 5-8-4e.
9.	The completed well log shall be submitted with the requir	red notice. Applicable Whot Applicable
10.	with an in-line, automatic, quick-closing check valve capab	oreign substance will be injected into the water shall be equipped le of preventing pollution of the source of the water supply. The n accordance with K.A.R. 5-3-5c. ☐ Applicable ☐ Not Applicable
11.	Additional Conditions are attached. Yes No	
	water appropriated under the above-referenced file number limitations, as amended and/or supplemented by this Sum Appropriation Law and the Rules and Regulations promule result in civil penalties pursuant to K.S.A. 82a-737, as amounted or appropriation right or any other enforcement action	R. 5-5-14, all of the owners of the authorized place(s) of use of er are responsible for compliance with its terms, conditions and mary Order, and with applicable provisions of the <i>Kansas Water</i> gated thereunder. Failure to comply with these provisions may ended, and/or the suspension or revocation and dismissal of the authorized by law.
	Administrative Appeal and Effective Date of Order	FOR OFFICE USE ONLY
If vo	ou are aggrieved by this order, pursuant to K.S.A. 82a-1901,	APPLICATION APPROVED AND
you	may request an evidentiary hearing before the Chief	SUMMARY ORDER ISSUED
Agr	pineer or request administrative review by the Secretary of iculture. A request for hearing by the Chief Engineer must be	By: Merled S. My
filed	d within 15 days of service of this Order and a request for ninistrative review by the Secretary must be filed within 30	Duly Authorized Designee of the Chief Engineer
day	s pursuant to K.S.A. 77-531. Any request for administrative	(Print Name): MICHAEL A. MEYER
File	iew must state a basis for review pursuant to K.S.A. 77-527. any request with Kansas Department of Agriculture,	Date of Issuance: Docomber 22, 2020
Leg	pal Division, 1320 Research Park Drive, Manhattan, KS 02. Failure to timely request a hearing or review may	
pre	clude review under the Kansas Judicial Review Act.	State of Kansas)) SS
	For Use by Register of Deeds	County of Jinney)
		Acknowledged before me on Necember 22, 2020
		by Michael A. Meyer.
		Signature: Notary Public
		III IE IONES
		My commission expires: My Appointment Expires PUBLIC NOTARY Seally December 15, 2022
		The state of the s



APPLICANTS SIGNATURE
NO OTHER WELLS WITHIN ONE HALF MILE

Entered in Transfer Record by my office this

day of AM

A.D. 20 20

County Clerk

Book 336 Page 663

Warranty Deed

SEAL 8

On this 23 day of April, 2020,

Larry L. Yoder and Karen J. Yoder, husband and wife, ("Grantor(s)"), CONVEYS(S) AND WARRANT(S) to:

Great American Land, LLC, a Kansas Limited Liability Company, ("Grantee(s)") of 330 Road D, Rolla, KS 67954, all of the following-described real estate in Stevens County, Kansas:

Surface rights only in and to the Southwest Quarter (SW/4) of Section Thirty-one (31), Township Thirty-four (34) South, Range Thirty-eight (38) West of the 6th P.M., Stevens County, Kansas;

for the sum of Ten Dollars (\$10.00) cash in hand paid by Grantee(s) to Grantor(s), and other good and valuable consideration, the receipt of which is hereby acknowledged; and,

Karen J.

oder

SUBJECT TO: all covenants, restrictions and easements of record or apparent on the ground.

STATE OF KANSAS COUNTY OF MORTON

This instrument was acknowledged before me on this 23 day of April, 2020, by Larry L Yoder and Karen J Yoder.

Notary Public


My appointment expires: 04-05-23

After Recording Return To: Farmers & Lawyers Title Company, LLC 701 Vilymaca-PO Box 450 Elkhart, KS 67950 Phone: (877) 565-0104

WARRANTY DEED

File No.: 2020-KS-1047

Page 1 of 1



Southwest Kansas Groundwater Management District No. 3 2009 E. Spruce Street Garden City, Kansas 67846

(620) 275-7147 phone (620) 275-1431 fax www.gmd3.org

December 16, 2020

Michael A. Meyer Division of Water Resources 4532 W Jones Ave., Suite B Garden City, Kansas 67846

RE: Applications for Change in Place of Use

Water Right, File Nos. 1849, 10447, 27000, 40132, 40156 & 44888

Dear Mike:

We have reviewed the applications for the above referenced water rights. The proposal is not in conflict with the Management Program of the Southwest Kansas Groundwater Management District No. 3 (GMD3). The proposed change in place of use will rearrange the acres to better suit the operation and is in accordance with K.A.R. 5-5-11 and does not increase the combined base acres. It is therefore recommended that the applications be approved at this time.

Thank you for the opportunity to review the applications and to provide a recommendation. If you have any questions, please don't hesitate to contact us.

Sincerely,

Jason L. Norquest Assistant Manager

RECEIVED

DEC 16 2020

GMD3 Change Review

File No(s).: 1849, 10447, 27000, 40132, 40156 & 44888. DWR office: GC. App filed to change: PU. Is Landowner(s) correct in WRIS: Great American Land LLC. If NO, is documentation included? Is Water Use Correspondent correct in WRIS? ___. If NO, is documentation included? Regulation(s) Reviewed: KAR 5-5-11 Point of diversion ID No(s) _ being changed. ft. North ft. West **Authorized PD** Proposed PD Difference 0 0 a2 + b2 = c20 GPS for proposed PD: Lat: Long: _. Is proposed PD stacking on existing WRs? No change. Is Proposed PU overlapping existing WRs? Keeping same overlap but rearranging the acres for the operation. Neighboring certified well(s) notified: __. Name Address . Zip Email: . Phone: ___. Domestic well(s) notified: __. Name Address Zip Base Acres: 553 combined. Perfected Acres: __. Irr. Return-Flow ____% Currently authorized 553 acres with a complete overlap. Proposing a rearrangement of 553 acres. Keep SE of sect. 35 & half pivot in sect. 1 roughly the same acres (adjusted for actual irrigated acres. In section 36 shift the south pivots to the north and eliminate the acres on the south edge of the section. This appears to be how the water was used for a few years now and this is actually correcting it. Also eliminate the small pivot that in in both section 35 & 36. Bring in a new 124 acre pivot in the SW of section 31.

GMD3 Change Review

Is a waiver needed: <u>Meets the rules and staying within the base acres for the combined water rights.</u>

Recommendation: <u>After review of all the available information</u>, it appears current area rules are met. Staff therefore recommends approval of the applications.

AN


RECEIVED

DEC 16 2020

Garden City Field Office Division of Water Resources



Change Apps: PU



Meyer, Mike [KDA]

From:

Meyer, Mike [KDA]

Sent:

Monday, December 14, 2020 9:29 AM

To:

'Norquest, Jason (Norquest@gmd3.org)'

Subject:

request for recommendation, File Nos. 1849 et al

Attachments:

20201214074931873.pdf

good morning

attached are changes in place of use to re organize authorized land and base acres. applications meet base acres which is 553 acres (base acres) please provide a recommendation within 15 days thank you

Mike

----Original Message----

From: kda.fax@ks.gov < kda.fax@ks.gov > Sent: Monday, December 14, 2020 7:50 AM To: Meyer, Mike [KDA] < Mike.Meyer@ks.gov > Subject: Message from "GardenCity-Savin-Color"

This E-mail was sent from "GardenCity-Savin-Color" (MP C3004ex).

Scan Date: 12.14.2020 07:49:31 (-0600)

Queries to: kda.fax@ks.gov

This E-Mail was sent from the Kansas Department of Agriculture.

Garden City Field Office 4532 W. Jones, Suite B Garden City, KS 67846



Phone: 620-276-2901 Fax: 620-276-9315 www.agriculture.ks.gov

Mike Beam, Secretary

Laura Kelly, Governor

December 14, 2020

SOUTHWEST KANSAS GROUNDWATER MANAGEMENT DISTRICT NO. 3 2009 E SPRUCE ST GARDEN CITY KS 67846

Re: Water Right, File Nos. 1849, 10447, 27000, 40132, 40156, 44888

Dear Mr. Norquest:

This is to advise you that Great American Land LLC, has filed applications for approval of the Chief Engineer, Division of Water Resources, Kansas Department of Agriculture, to change the place of use for the above referenced files.

We are delaying action on the change applications to allow you time to review and provide a recommendation. Please submit a recommendation within 15 days from the date of this letter.

Thank you and as always feel free to contact this office at any time.

Sincerely,

Michael A. Meyer

Water Commissioner

MAM Enclosures