# NOTICE

This scan only represents the application as filed. The information contained herein meets the requirements of K.A.R. 5-3-1 or K.A.R. 5-5-1, and has been found acceptable for filing in the office of the Chief Engineer. The application should not be considered to be a complete application as per K.A.R. 5-3-1b or K.A.R. 5-5-2a.

Submit completed application to: Kansas Department of Agriculture **Division of Water Resources** Field Office for your area. Call for address:

Topeka -- (785) 296-5733 Stafford -- (620) 234-5311 Stockton -- (785) 425-6787 Garden City -- (620) 276-2901 http://agriculture.ks.gov/dwr

# **DWR FIELD OFFICE APPLICATION FOR APPROVAL TO CHANGE THE PLACE OF USE AND/OR THE** POINT OF DIVERSION



STATE OF KANSAS

Filing Fee Must Accompany the Application, K.S.A. 82a-708b(b), as amended. Fee Schedule is on the third page of this application form.

Paragraph Nos. 1, 2, 3 & 5 must be completed. Complete all other applicable portions. If change in point of diversion is greater than 100 feet, or if place of use will be changed, include a topographic map or detailed plat showing the authorized and proposed point(s) of diversion and/or place of use.

					F	File No	. <u>9994</u>	D1									~	VI AM
1	Application is	hereby r	nade f	orann	roval o	of the C	bief F	nainee	er to ch	nange	the (ch	eck or	ne or b	oth).			MAY	29 2020
	Application is hereby made for approval of the Chief Engineer to change the (check one or both):												Garden (	ity Field Office				
	under the water right which is the subject of this application in accordance with the conditions describe										ribed I	BIV	SION OF	WATER RESOUR				
	The source of					iround		auon			ce wat		landon	0 0000				
	Name and ad						CAT	<u>FLE LL</u>	<u>_C</u>									
	21506 ROAD 12 MONTEZUMA, KS 67864           Phone Number:         (620)846 0223         Email address:																	
						andan											-	
	Name and ad 21506 ROAD						r: <u>LO</u>	VELA	ND&	JAIIL	ELLC							
I	Phone Numbe	r: (620)	846 02	223				Email	addre	ss:								
3. *	The presently	authoriz	ed pla	ce of u	se is:													
(	Owner of Lan	1 N/	AME:	NO CH	ANG	-												
		ADDR	ESS:															
-	(If there is more	than one	landov	vner, at	tach su	pleme	ental sh	eets as	s neces	sary.)								
			N	=1/4			NV	N1/4			SV	V1/4			S	E1⁄4		TOTAL
Sec	. Twp. Rang	e NE¼	NW1/4	SW1/4	SE1/4	NE1/4	NW1/4	SW1/4	SE1/4	NE <sup>1</sup> /4	NW1/4	SW1/4	SE1/4	NE1/4	NW1/4	SW1/4	SE1/4	ACRES
		_	-															
		_	-															
	If this applicat			-			, it is p	ropos	ed that	t the pl	ace of	use be	e chan	ged to	:			
	Owner of Lan					2												
		ADDR				Innleme	antal ch	oote a	nocos	ean()			-					
-	(If there is more	than one	landou	(If there is more than one landowner, attach su					NW14			SW14			551/			
_	(If there is more	than one			liach st		NI	A/1/			SV	A/1/			C	E1/4		TOTAL
Sec				=1/4	SE1/4	NE¼	NW14	T	SE1/4	NE¼	SV NW1/4	1	SE1/4	NE¼	SI NW1/4	E¼ SW¼	SE1/4	TOTAL
		than one	N	=1/4				T	SE¼	NE¼	1	1	SE¼	NE¼		1	SE¼	
			N	=1/4				T	SE¼	NE¼	1	1	SE¼	NE¼		1	SE¼	

For Office Use Only: Code

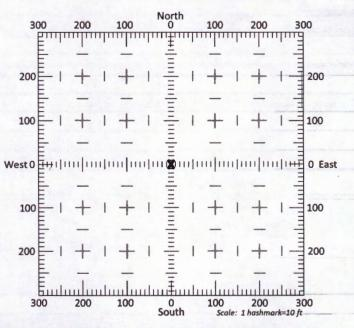
Fee \$ 200.00 TR #

Receipt Date 5-29-20 Check # 301

One in the	NE	Quarter of the	SW	Quarter of the	SE	Quarter
		, Township				
in GRAY	Co	ounty, Kansas, 1260	_feet North _	1380 feet West of S	Southeast corner	of section.
Authorized Rate _	995 GPM	Authorized Quantity	353 AF	Depth of well	(fee	t)
(DWR use only:	Computer I	O No. 5 GPS	S	feet North	feet We	st)
		This point will be change	d as follows: [	No change, point better d	escribed with GPS	as follows:
This point will not	be changed	⊠This point will be change (Complete only if change				
This point will not Proposed point o	be changed f diversion:		e is requeste	ed or if existing point is	better describe	d by GPS)
This point will not Proposed point of One in the	t be changed f diversion: SE	(Complete only if chang	e is requeste NE	ed or if existing point is Quarter of the	better describe SW	d by GPS) Quarter
This point will not Proposed point of One in the of Section	t be changed f diversion: SE 1	(Complete only if chang Quarter of the	e is requeste NE 27	ed or if existing point is Quarter of the South, Range	better describe SW 30	d by GPS) Quarter (W),
This point will not Proposed point of One in the of Section in GRAY	t be changed f diversion: SE 1 Co	(Complete only if chang Quarter of the , Township	e is requeste NE 27 feet North _	ed or if existing point is Quarter of the South, Range 3045 feet West of S	better describe SW 30 Southeast corner	d by GPS) Quarter (W), of section.

One in the	Quarter of the	Quarter of the	Quarter
of Section	, Township	South, Range	(W),
in	County, Kansas, feet No	rth feet West of South	east corner of section.
Authorized Rate	Authorized Quantity	Depth of well	(feet)
(DWR use only: C	omputer ID No GPS	feet North	feet West)
This point will not t	be changed This point will be changed as follo	ws: 🗌 No change, point better describ	ed with GPS as follows:
Proposed point of	diversion: (Complete only if change is requ	uested or if existing point is bette	er described by GPS)
One in the	Quarter of the	Quarter of the	Quarter
	Quarter of the , Township		1 - 1 - 1 - 1 - 1 - 1 - 1 - 1 - 1 - 1 -
of Section		South, Range	(W),
of Section in	, Township	South, Range orthfeet West of South	(W), east corner of section.

- 7. The changes herein are desired for the following reasons? (please be specific) lack of production on current PD
- 8. If a well, is the test hole log attached? Xes No
- 9. The change(s) (was)(will be) completed by?
- 10. If the point of diversion is a well:
  - (a) What are you going to do with the old well?
  - To be plugged
  - (b) When will this be done? \_
- 11. Groundwater Management District recommendation attached?
- 12. Assisted by CAC
- 13a.If the proposed point of diversion will be relocated more than 300 feet but within 2,640 feet of the existing point of diversion, attach a topographic map or aerial photograph. For groundwater sources, show all wells (including domestic) within one-half mile of the proposed point of diversion and the names and mailing addresses of the owners. For surface water sources, show the names and addresses of the landowner(s) one-half mile downstream and one-half mile upstream from your property lines



13b. If the proposed point of diversion will be relocated within 300 feet of the existing point of diversion, indicate its location on the diagram shown above in relation to the existing point of diversion. (PLEASE NOTE: The "X" in center of diagram above represents the presently authorized point of diversion.)

- 14. If the proposed groundwater point of diversion is 300 or fewer feet from the existing point of diversion, complete the following:
  - (a) Does the undersigned represent all owners of the currently authorized place(s) of use identified in this application?
  - (b) Will the ownership interest of any owner of the currently authorized place(s) of use identified in this application be adversely affected if this application is approved as requested?
    Yes No (If yes, all owners must sign this application.)
  - (c) If this application is not approved expeditiously, will there be substantial damage to property, public health or safety?

If the application proposes a surface water change in point of diversion, a groundwater change in point of diversion greater than 300 feet, or a change in place of use, the application must be signed by all owners of the currently authorized place of use, or their duly authorized agent (attach notarized statement authorizing representation).

I hereby verify, being first duly sworn upon my oath or affirmation and under penalty of perjury, that I am of lawful age and the owner, the spouse of the owner, or a duly authorized agent of the owner(s) to make this application on their behalf, in regards to the water right(s) to which this application pertains. I further verify that the statements contained in this application are true, correct and complete.

Dated at Gillinen City	, Kansas, this day of	MAY	, 20 20.
× Gauet/m	~ Caley	Lae	and the second
GARAGI LIVG (Please Print)	Carey	(Spouse) LOVE (Please Print)	
(Owner)		(Spouse)	
(Please Print)		(Please Print)	and the second s
(Owner)		(Spouse)	
(Please Print) State of Kansas County of FINNEY SS		(Please Print)	
I hereby certify that the foregoing application w of, 20	Vas signed in my presence and s HERINE REINERT NOTARY PUBLIC TATE OF KANSAS pp. Exp. Sept. 14, 2022	sworn to before me <u>Mure Reuse</u> Notary Public	this 2817 day

ONLY COMPLETE APPLICATIONS WILL BE PROCESSED. To be complete, all of the applicable portions of the application form must be completed with accurate information; maps, if necessary, must be included; signatures of all the appropriate owners' must be affixed to the application and notarized; and the appropriate fee must be paid.

#### FEE SCHEDULE

Each application to change the place of use or the point of diversion under this section shall be accompanied by the application fee set forth in the schedule below: Make checks payable to: Kansas Department of Agriculture

(1)	Application to change a point of diversion 300 feet or less	\$100
(2)	Application to change a point of diversion more than 300 feet	\$200
(3)	Application to change the place of use	\$200

## SUMMARY ORDER APPROVING APPLICATION FOR CHANGE AND IMPOSING CONDITIONS

This Summary Order is issued under authority of K.S.A. 82a-708b, as amended, and K.A.R. 5-5-1, *et seq.* and other applicable provisions of the *Kansas Water Appropriation Law, K.S.A. 82a-701 et. seq.*, and rules and regulations promulgated thereunder, With the exception of those conditions expressly contained herein, this Summary Order does not change the terms, conditions and limitations of File No.

- 1. A change application was received on \_\_\_\_\_\_ requesting that the place of use and / or point of diversion authorized under the above-referenced file number be changed as described in the application.
- 2. On and after the effective date of this summary order, the authorized place(s) of use shall be located substantially as shown on the topographic map accompanying the application to change the place of use. Applicable Not Applicable
- 3. The change in point of diversion shall not impair existing rights and shall be limited to the same source or sources of water as previously authorized. The point of diversion authorized by this summary order shall be located within a \_\_\_\_\_\_ foot radius of the authorized point(s) of diversion. 
  Applicable
- 4. The point(s) of diversion described herein is administratively corrected to be more accurately described using the Global Positioning System (GPS), as described in the application. 

  Applicable 
  Not Applicable
- 6. As required by K.A.R. 5-3-5d, if the works for diversion is a well with a diversion rate of 100 gallons per minute or more, a tube or other device suitable for making water level measurements shall be installed, operated and maintained in accordance with K.A.R. 5-6-13. 
  Applicable
  Not Applicable
- 7. The owner of the authorized place(s) of use shall properly install an acceptable water flow meter on or before December 31, 20\_\_\_\_\_, or before the first use of water, whichever occurs first. The water flow meter shall be installed, operated and maintained in accordance with K.A.R. 5-1-4 through 5-1-12. As required by K.S.A. 82a-732, as amended, and K.A.R. 5-3-5e, the owner shall maintain records and report the reading of the water flow meter and the total quantity of water diverted annually to the Chief Engineer by March 1 following the end of each calendar year.
- 8. Installation of the works for diversion of water shall be completed on or before December 31, 20\_\_\_\_\_, or within any authorized extension of time. By March 1, 20\_\_\_\_\_ the applicant shall notify the Chief Engineer that construction of the works for diversion has been completed, on the form provided by the Chief Engineer, as required by K.A.R. 5-8-4e.
- 9. The completed well log shall be submitted with the required notice. 
  Applicable

Not Applicable

- 10. All diversion works into which any type of chemical or other foreign substance will be injected into the water shall be equipped with an in-line, automatic, quick-closing check valve capable of preventing pollution of the source of the water supply. The check valve(s) shall be installed, operated and maintained in accordance with K.A.R. 5-3-5c. Applicable Not Applicable
- 11. Additional Conditions are attached. 
  Yes No
- 12. In accordance with K.S.A. 82a-708a, as amended, and K.A.R. 5-5-14, all of the owners of the authorized place(s) of use of water appropriated under the above-referenced file number are responsible for compliance with its terms, conditions and limitations, as amended and/or supplemented by this Summary Order, and with applicable provisions of the Kansas Water Appropriation Law and the Rules and Regulations promulgated thereunder. Failure to comply with these provisions may result in civil penalties pursuant to K.S.A. 82a-737, as amended, and/or the suspension or revocation and dismissal of the water or appropriation right or any other enforcement actions authorized by law.

#### Administrative Appeal and Effective Date of Order

If you are aggrieved by this order, pursuant to K.S.A. 82a-1901, you may request an evidentiary hearing before the Chief Engineer or request administrative review by the Secretary of Agriculture. A request for hearing by the Chief Engineer must be filed within **15 days** of service of this Order and a request for administrative review by the Secretary must be filed within **30 days** pursuant to K.S.A. 77-531. Any request for administrative review must state a basis for review pursuant to K.S.A. 77-527. File any request with **Kansas Department of Agriculture**, **Legal Division, 1320 Research Park Drive, Manhattan, KS 66502.** Failure to timely request a hearing or review may preclude review under the Kansas Judicial Review Act.

For Use by Register of Deeds

### FOR OFFICE USE ONLY <u>APPLICATION APPROVED AND</u> <u>SUMMARY ORDER ISSUED</u>

By: Duly Authorized Designe	e of the Chief Engineer
(Print Name): Division of Water Resources - Ka	ansas Department of Agriculture
Date of Issuance:	
State of Kansas	) ) SS
County of	_ )
Acknowledged before me on	
by	
Signature:	
	lotary Public

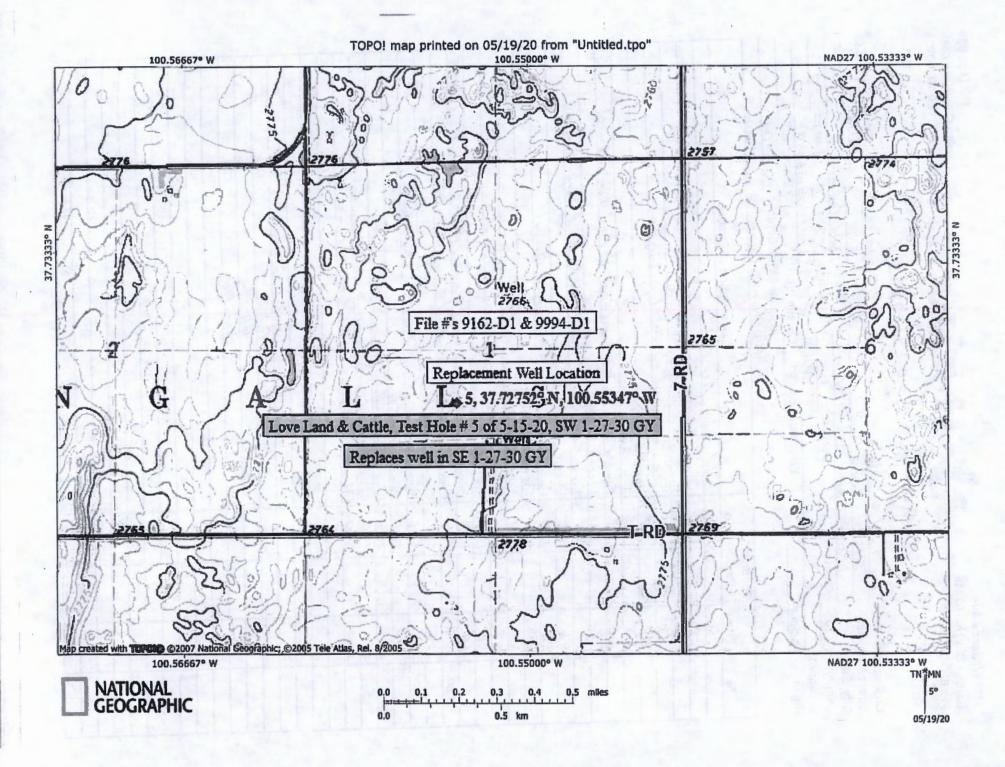
My commission expires: \_

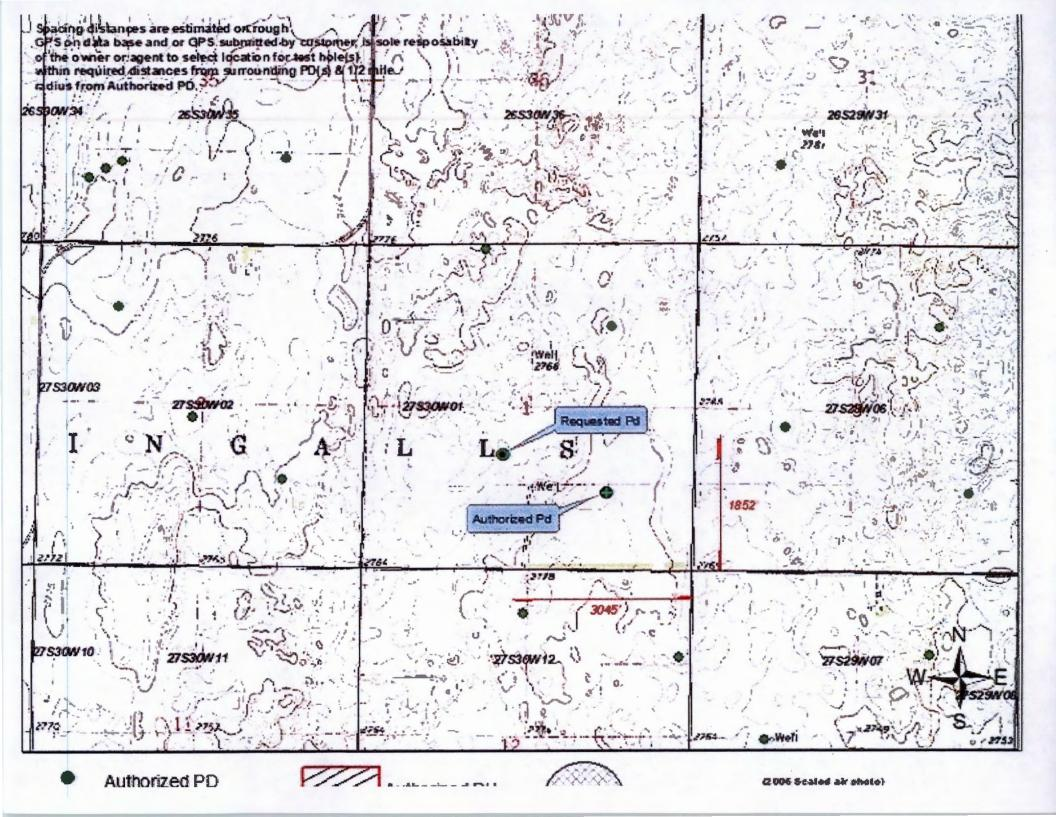
File No.

(Notary Seal)

Garden C PH: 620-2	ity, KS 67 77-2389	646	FAME	C Hydro 916201 FEROLICER 916201 FEROLICER 999401 Fax: 620-277-0224
Customer	Name:			Cattle WO#: 20112 Date: 5-15-20
Street Ad	dress:			Kano 12 Test#: 5 ELUG:
City, State		M	DNTEZO	IMA. KS 67867 Driller: Dale Guinn
	Gray	Quarter	SW	Section: 1 Township: 27 Range: 30
ocation:				GPS: N 37.72752 W 100.55347
lig #:	10002		-	Elevation: 2758' Static WL: Acorev. 200' Estimated?
	2			Proposed Well Depth 300
		Footage		WELL LOCATION & D'SUMP
%	From	Pay	То	Description of Strata
/9	0	ray	12	Sandy Clay "Top So:1"
14.			5	Brown Sandy Clay
	2 5		23	Fine Sand & Elay Mixed
	23	1 + log pr 1 8	31	Fine Some Ment w/Few Clay Stringers
	31		38	Sandy Clay
	38		50	Tag Clay
	50	1 23	78	Fine Med Conser Sand Small Mod Larar Gravel
	78	Contain and Contain	82	Brown Sandy Clay
	82	-	86	Fine Med Course Sand Small Meet Lares Gravel
	86	P	189	Brown Sandy Clay
	89		108	Fine Med Course Sand Small Gravel
antes a contractor of and	108	2	115	Brown Sandy Clay
· communities and	115		134	Fine Med Course Sand
	134		140	Brown Sundy Clay & Comented Sand
	140		163	Fine Med Course Sand
and the ever "	163		189	Brown & Tan Sandy Clay w/ Frw. Lime Rock Strips + Frw Sand Strip
30	189	6	206	Fine Med Course Sand w/ Brown & Tan Rock
	206		221	Brown Sandy Clay
15	221	1.5	236	Fine some Med Sond a lifer clay Layers
	236		240	Then Sandy Clay
20	240	25	265	Fine Mid Sand - I Few Clay Stringers
5	265	15	280	Sourstone w/ Rock Layers & Sundistana Layers
	280		300	Black Shale w / Few Hard Rock Layors
1124				Super Gel X -2
				Growt -2
				Hole Plag -6
				Perma Plug -1
		7	-	
	and complex			
			-	
			The second	
		-		

.





Garden City Field Office 4532 W. Jones, Suite B Garden City, KS 67846

Mike Beam, Secretary



Phone: 620-276-2901 Fax: 620-276-9315 www.agriculture.ks.gov

Laura Kelly, Governor

June 2, 2020

GLENN & SHEILA KELTNER 19505 6 RD INGALLS, KS 67853-9062

RE: Water Right, File Nos. 9162-D1 & 9994-D1

Dear Sir or Madam:

This is to advise you that Love Land & Cattle LLC has filed an application for approval of the Chief Engineer, Division of Water Resources, Kansas Department of Agriculture, to change the point of diversion under the above referenced applications. An irrigation well is proposed to be relocated to the SE¼NE¼SW¼ of Section 1, Township 27 South, Range 30 West, Gray County.

You can find the complete applications posted by water right file number as referenced above at: https://agriculture.ks.gov/divisions-programs/dwr/water-appropriation/notices

You are notified on this proposed point of diversion (well) so that you may furnish this office with any comments or other information you want to submit. Such comments or other information must be received in this office within 15 days from the date of this letter.

Should you have any questions, please feel free contact this office. If you would prefer, you could arrange an appointment for additional assistance. Please refer to the file number when you contact us if you wish to discuss a specific file.

Sincerely,

m MC clas Austin J. McColloch Assistant Water Commissioner

theld the

AM: enclosures

pc:

**GROUNDWATER MANAGEMENT DISTRICT NO.3** 

Garden City Field Office 4532 W. Jones, Suite B Garden City, KS 67846

Mike Beam, Secretary



Phone: 620-276-2901 Fax: 620-276-9315 www.agriculture.ks.gov

Laura Kelly, Governor

June 2, 2020

PAUL & VERBENA YOST 400 E PARKS AVE MONTEZUMA, KS 67867

RE: Water Right, File Nos. 9162-D1 & 9994-D1

Dear Sir or Madam:

This is to advise you that Love Land & Cattle LLC has filed an application for approval of the Chief Engineer, Division of Water Resources, Kansas Department of Agriculture, to change the point of diversion under the above referenced applications. An irrigation well is proposed to be relocated to the SE¼NE¼SW¼ of Section 1, Township 27 South, Range 30 West, Gray County.

You can find the complete applications posted by water right file number as referenced above at: <u>https://agriculture.ks.gov/divisions-programs/dwr/water-appropriation/notices</u>

You are notified on this proposed point of diversion (well) so that you may furnish this office with any comments or other information you want to submit. Such comments or other information must be received in this office within 15 days from the date of this letter.

Should you have any questions, please feel free contact this office. If you would prefer, you could arrange an appointment for additional assistance. Please refer to the file number when you contact us if you wish to discuss a specific file.

Sincerely,

n M Callack Austin J. McColloch

Austin J. McColloch Assistant Water Commissioner

Alche My

AM: enclosures

pc:

**GROUNDWATER MANAGEMENT DISTRICT NO. 3**