NOTICE

This scan only represents the application as filed. The information contained herein meets the requirements of K.A.R. 5-3-1 or K.A.R. 5-5-1, and has been found acceptable for filing in the office of the Chief Engineer. The application should not be considered to be a complete application as per K.A.R. 5-3-1b or K.A.R. 5-5-2a.

Submit completed application to: Kansas Department of Agriculture Division of Water Resources Field Office for your area. Call for address:

> Topeka -- (785) 296-5733 Stafford -- (620) 234-5311 Stockton -- (785) 425-6787 Garden City -- (620) 276-2901 http://agriculture.ks.gov/dwr

DWR FIELD OFFICE APPLICATION FOR APPROVAL TO CHANGE THE PLACE OF USE AND/OR THE POINT OF DIVERSION



STATE OF KANSAS

Filing Fee Must Accompany the Application, K.S.A. 82a-708b(b), as amended. Fee Schedule is on the third page of this application form.

Paragraph Nos. 1, 2, 3 & 5 must be completed. Complete all other applicable portions. If change in point of diversion is greater than 100 feet, or if place of use will be changed, include a topographic map or detailed plat showing the authorized and proposed point(s) of diversion and/or place of use.

01 0	arvoroion anaror p	1000	400.													-	-	-11 (
					F	File No	. <u>1106</u>	8									jt:	EIVED 26 Am 20 2021	
1.	Application is he	ereby r	nade f	or app	roval c	of the C	Chief E	ngine	er to ch	ange	the (ch	eck or	ne or b	oth):					
					□Р	lace o	f Use		\boxtimes	Point	of Dive	ersion			f	Gard	den Cit	y Field Office ater Resource	
	under the water	right v	vhich is	s the s	ubject	of this	applic	ation i	n acco	rdance	e with t	the cor	ndition	s desc				ater Nesource	
	The source of si					Fround				Surfac									
		117																	
2.	Name and addre	ess of	Applica	ant: <u>G</u>	REGO	RY R	OME												
	6165 W 7 MILE	RD, H	OLCO	MB, K	S 678	51													
	Phone Number:	()					Email	addre	ss:									
	Name and addre	ess of	Water	Use C	orresp	onden	t: MIK	E RO	ME JR										
	7925 W 9 MILE																		
	Phone Number:							Email	addre	ss:									
3.	The presently authorized place of use is:																		
	Owner of Land NAME: Same																		
			ESS:																
_	(If there is more th	an one	landov	vner, at	tach su	ippleme	ental sh	eets as	neces	sary.)				Г					
			NE¼			NW¼			SW¼			SE¼			TOTAL ACRES				
Se	ec. Twp. Range	NE1/4	NW¼	SW1/4	SE¼	NE1/4	NW¼	SW1/4	SE¼	NE1/4	NW¼	SW1/4	SE1/4	NE1/4	NW¼	SW1/4	SE¼	AONEO	
4.		NA	AME: ESS:	No cha	ange		<u></u>	_			ace of	use be	e chan	ged to	:				
	(If there is more th	an one	landov	vner, at	tach su	ippleme	ental sh	eets as	neces	sary									
		NE1/4				NW¼					SV	V1/4				E¼		TOTAL ACRES	
Se	ec. Twp. Range	NE1/4	NW¼	SW1/4	SE¼	NE1/4	NW¼	SW1/4	SE¼	NE1/4	NW¼	SW1/4	SE1/4	NE1/4	MARK	SW1/4	SE1/4	ACRES	
_																			
_																			
															L				
	For Office Use	Only:	Code		Fe	e \$	00.00	_ TR	#		Re	eceipt	Date_	la-a	0-21	Chec	k# <u>V</u> C	2476	

	One in theS) <u> </u>	_ Quarter of the .		SVV	QI	larter of	tne	NE		Qu	arter
	of Section	35	, Township		22	Sc	outh, Ran	ige	3	4		_ W,
	in FI	County	, Kansas,38	50 fee	et North _	2590	feet V	Vest of S	outheas	st corner	of secti	on.
	Authorized Rate		Authorized Quar	ntity		Dep	th of well			(feet	(1	
	(DWR use only: Com	puter ID No.	3	GPS_		fee	t North _		feet West)			
	⊠This point will not be c	hanged T	his point will be ch	nanged as	follows: [☐ No cha	nge, poin	t better de	scribed	with GPS	as follo	ws:
	Proposed point of div	ersion: (Co	mplete only if c	hange is	requeste	d or if e	xisting p	oint is l	etter d	escribe	d by GF	2S)
	One in theS	SE	Quarter of the		SW	Qı	uarter of	the	NE		Qu	arter
	of Section	35	, Township		22	Sc	outh, Rar	ige	3	4		_ W,
	in <u>Fl</u>	et North _	2063	3 feet West of Southea			ast corner of section.		on.			
1	Proposed Rate		Proposed Quant	ity		Prop	osed we	ll depth (feet)	30	0	
	This point is: Addition	onal Well [Geo Center L	ist other	water righ	nts that w	ill use th	is point !	N/A			
6. [Presently authorized	point of dive	ersion:									
	One in the		Quarter of the			Qı	larter of	the			Qu	arter
	of Section											
	in	County	, Kansas,	fee	et North		feet V	Vest of S	outheas	t corner	of secti	on.
	Authorized Rate											ĺ
	(DWR use only: Com	puter ID No.		GPS_		fee	t North _		1	feet Wes	st)	
	☐This point will not be c											vs:
	Proposed point of div	ersion: (Co	mplete only if c	hange is	requeste	ed or if e	xisting p	oint is l	oetter d	escribe	d by GF	'S)
	One in the		Quarter of the			Qı	uarter of	the			Qu	arter
	of Section		, Township			Sc	uth, Rar	ige			(E	:/W),
	in	County	, Kansas,	fee	et North _		feet V	Vest of S	outheas	st corner	of secti	on.
	Proposed Rate		Proposed Quant	ity		Prop	osed we	ll depth (feet)			
	This point is: Addition	onal Well	Geo Center L	ist other	water righ	nts that w	ill use th	is point_				
7.	The changes herein are											
	(please be specific)				300	200	100	North 0	100	200	300	
					E	111111111111	uluului	$\overline{1}$	luuluu	dualim	FULL	
			D		E			=		-	킄	
8.	If a well, is the test hole	log attached?	Yes ∐ N	0	200	-1+	1 +	1 =	1 +	+	1== 200)
9	The change(s) (was)(will	l be) complete	ed by?		E			Ξ	-		直	
0.	The change(b) (wab)(wiii	be/ complete	od by:		🖹		. 1	, Ξ	, T		, =	
					100	- 1 +	1 +	1 =	1 +	1 +	1 100	+
10.	If the point of diversion is	s a well:			E			Ξ	-	_	=	
	(a) What are you going	to do with the	e old well?		West 0	u duudu	սիստիա	(m)	[uur]uur	100 00	1++± 0 E	ast
	(-,				E		_	Ξ	_	_	=	
					100	T -L-	1 +			1 1	1 - 100	,
	(b) When will this be do	ne?			100	_ 1	1 —	Έ	1 —	1 —	13100	,
					E			Ξ			1	
11.	Groundwater Manageme		commendation att	ached?	200 🖹	-1 +	1 +	1 =	1 +	1 +	1 = 200)
	Yes	∐ No			E			Ξ	-		3	
10	Assisted by mdf/CCEO				Ē	ահահա	ահահետ	ılı İ ı	muhm	dundan	. <u> </u>	
12.	Assisted by mdf/GCFO				300		100	0 South	100	200 :: 1 hashmar	300	
13a	. If the proposed point of d											
	feet but within 2,640 feet a topographic map or	of the existin	g point of diversio	n, attach	13b.If the	proposed e existing	point of	diversion	will be re	elocated	within 30	JO feet
	sources, show all wells (including don	nestic) within one-	half mile	diagr	am shov	vn above	e in rela	tion to	the exi	sting po	oint of
	of the proposed point of	f diversion ar	nd the names and	d mailing	diver	sion. (P	LEASE N	IOTE: T	he "X"	in cent	er of dia	agram
	addresses of the owners names and addresses	of the lan	downer(s) one-h	alf mile		e repre	SUITS [ne pres	enuy a	authoriz	eu poli	iii Of
	downstream and one-h	alf mile upst	ream from your	property								

lines

Presently authorized point of diversion:

14. If the proposed groundwater point of diversion is 300 or fewer feet from	om the existing point of diversion, complete the following:
(a) Does the undersigned represent all owners of the currently auth ☐ Yes ☐ No (If no, all owners must sign this applied	
 (b) Will the ownership interest of any owner of the currently author affected if this application is approved as requested? ☐ Yes ☐ No (If yes, all owners must sign this application) 	
(c) If this application is not approved expeditiously, will there be sub ☐ Yes ☐ No (If no, all owners must sign this applied	
If the application proposes a surface water change in point of diversion, a or a change in place of use, the application must be signed by all owners agent (attach notarized statement authorizing representation).	
I hereby verify, being first duly sworn upon my oath or affirm age and the owner, the spouse of the owner, or a duly author their behalf, in regards to the water right(s) to which this application are true, correct and complete.	ized agent of the owner(s) to make this application on plication pertains. I further verify that the statements
Dated at Kansas, this	20 day of DECEMBER, 20 2/
* And A.Rom	
(Owner)	(Spouse)
(Please Print)	(Please Print)
(Owner)	(Spouse)
(Please Print)	(Please Print)
(Owner)	(Spouse)
(Please Print)	(Please Print)
State of Kansas County of FINNEY SS	
I hereby certify that the foregoing application was signed in r	my presence and sworn to before me this 201H day
of, 20 CATHERINE REINE NOTARY PUBLIC STATE OF KANSAS My App. Exp. Sept. 14.	Alberne Peiner
ONLY COMPLETE APPLICATIONS WILL BE PROCESSED. To be complete, all accurate information; maps, if necessary, must be included; signatures of all the apthe appropriate fee must be paid.	
FEE SCHEDU	JLE
Each application to change the place of use or the point of diversion under forth in the schedule below: Make checks payable to: Kansas Departme (1) Application to change a point of diversion 300 feet or less (2) Application to change a point of diversion more than 300 feet (3) Application to change the place of use	er this section shall be accompanied by the application fee set ent of Agriculture \$100

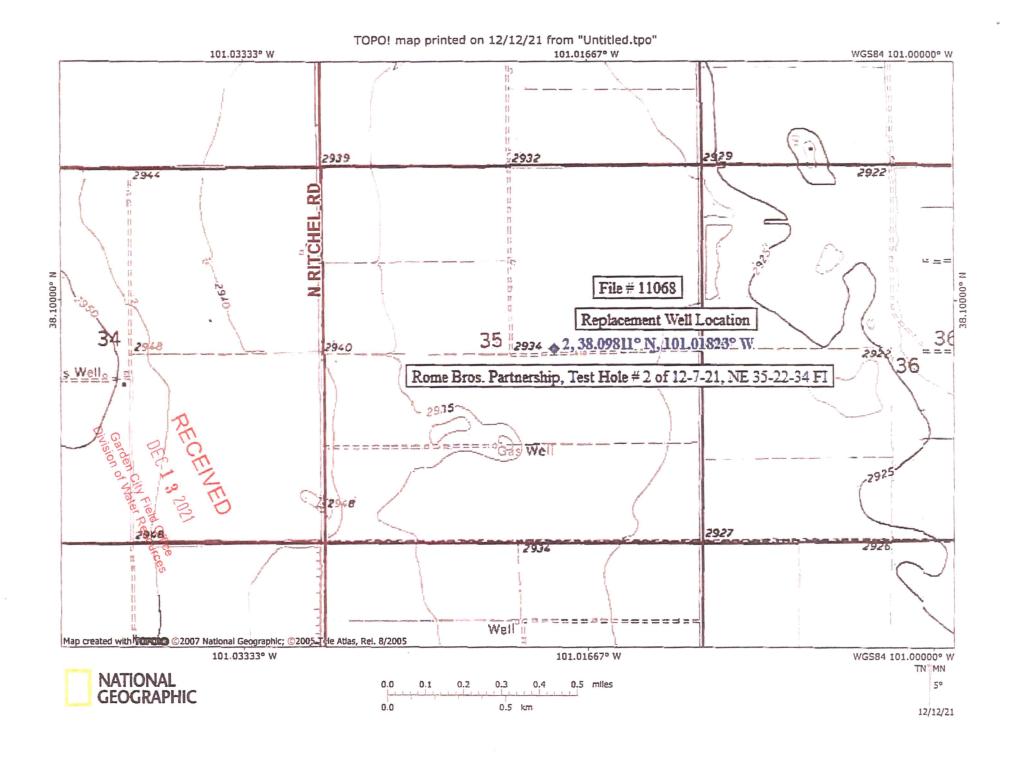
SUMMARY ORDER APPROVING APPLICATION FOR CHANGE AND IMPOSING CONDITIONS

pro Wit Iimi	s Summary Order is issued under authority of K.S.A. 82a-7 visions of the <i>Kansas Water Appropriation Law, K.S.A. 82a</i> h the exception of those conditions expressly contained here tations of File No. 11068	a-701 et. seq., and rules and regulation in this Summary Order does not char	ons promulgated thereunder nge the terms, conditions and
1.	A change application was received on diversion authorized under the above-referenced file num	requesting that the puber be changed as described in the a	place of use and / or point or polint or polication.
2.	On and after the effective date of this summary order, the at the topographic map accompanying the application to ch	uthorized place(s) of use shall be locat nange the place of use.	ed substantially as shown or ble \text{Not Applicable}
3.	The change in point of diversion shall not impair existing rigoreviously authorized. The point of diversion authorized radius of the authorized point(s) of diversion. ☐ Application	by this summary order shall be located	ource or sources of water as d within a foot
4.	The point(s) of diversion described herein is administrative Positioning System (GPS), as described in the application	vely corrected to be more accurately on. Applicable Not Applicable	described using the Globa
5.	The point(s) of diversion authorized herein shall not actually authorized point(s) of diversion. ☐ Applicable ☐ I	y be located more than Not Applicable	feet from the previously
6.	As required by K.A.R. 5-3-5d, if the works for diversion is a or other device suitable for making water level measurem K.A.R. 5-6-13. ☐ Applicable ☐ Not Applicable	ents shall be installed, operated and m	ns per minute or more, a tube naintained in accordance with
7.	The owner of the authorized place(s) of use shall pp December 31, 20, or before the first use of wate operated and maintained in accordance with K.A.R. 5-1-4 K.A.R. 5-3-5e, the owner shall maintain records and repo	r, whichever occurs first. The water f 4 through 5-1-12. As required by K.S.A ort the reading of the water flow meter a	flow meter shall be installed A. 82a-732, as amended, and
8.	Installation of the works for diversion of water shall be authorized extension of time. By March 1, 20 the works for diversion has been completed, on the form pro Applicable \(\Boxed{\text{Not Applicable}} \) Not Applicable	e applicant shall notify the Chief Engi	neer that construction of the
9.	The completed well log shall be submitted with the requ	uired notice. 🛛 Applicable 🗀	☐ Not Applicable
10.	All diversion works into which any type of chemical or other with an in-line, automatic, quick-closing check valve cap check valve(s) shall be installed, operated and maintained	r foreign substance will be injected into able of preventing pollution of the sou d in accordance with K.A.R. 5-3-5c.	the water shall be equipped rce of the water supply. The Applicable \(\) Not Applicable
11.	Additional Conditions are attached.		
12.	In accordance with K.S.A. 82a-708a, as amended, and K. water appropriated under the above-referenced file numlimitations, as amended and/or supplemented by this Su Appropriation Law and the Rules and Regulations promresult in civil penalties pursuant to K.S.A. 82a-737, as a water or appropriation right or any other enforcement act	nber are responsible for compliance was mary Order, and with applicable pronulgated thereunder. Failure to complemended, and/or the suspension or rev	vith its terms, conditions and ovisions of the <i>Kansas Water</i> ly with these provisions may
	Administrative Appeal and Effective Date of Order	FOR OFFICE US	
lf vo	ou are aggrieved by this order, pursuant to K.S.A. 82a-1901,	APPLICATION APP	
you	may request an evidentiary hearing before the Chief lineer or request administrative review by the Secretary of	SUMMARY ORDI	ER ISSUED
Aar	iculture. A request for hearing by the Chief Engineer must be	By: Duly Authorized Designee	
adn	within 15 days of service of this Order and a request for ninistrative review by the Secretary must be filed within 30		
day revi	s pursuant to K.S.Á. 77-531. Any request for administrative ew must state a basis for review pursuant to K.S.A. 77-527.	(Print Name): Division of Water Resources - Kar	nsas Department of Agriculture
File	any request with Kansas Department of Agriculture, al Division, 1320 Research Park Drive, Manhattan, KS	Date of Issuance:	
665	02 . Failure to timely request a hearing or review may clude review under the Kansas Judicial Review Act.	State of Kansas)
	For Use by Register of Deeds	County of)
		Acknowledged before me on	
		by	
		Signature:	
		Signature:No	tary Public
		My commission expires:	
		My commission expires:	(Notary Seal)

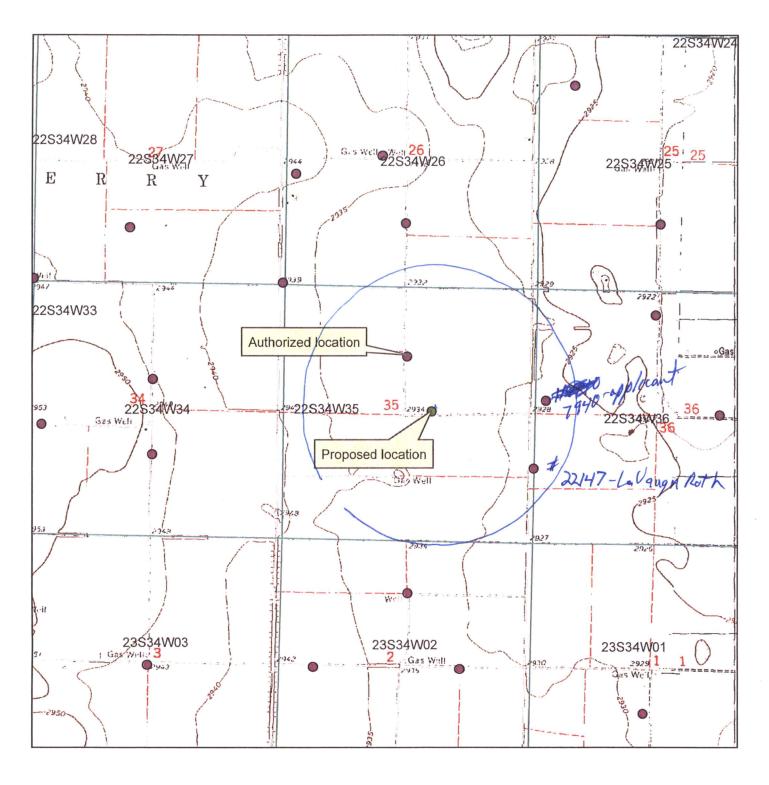


		, , , , ,		
Customer Name:	Bome Bros. F	artorership	WO#: 22601	Date: 12-7-21
Street Address:	7925 NINE	MILE RUAD	Test #: 2	E LOG: Yes
City, State:	HOLCOMB.	The same of the sa	Driller: Dale G	nint
County: Finney	Explanation of the contract of	Section: 35	Township: 22	Range: 34
Location:		GPS	S: N38.09811 WIOI	1,01823
Rig#: 10002		Elevation: 2936	Static WL:	Estimated? 205ff
110	DG8	WE	Proposed Well Depth	300'

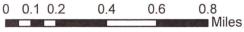
11068				WELL LOCATION 300
		Footage		30.2 nwb
Rating	From	Pay	To	Description of Strata
	0		2	Top Soil
	2		34	Brown Sandy Clay
	34		41	Coray Clay
	41		62	
	62		71	Fine Med Course Sand
	71		170	Brown Clay
	170		181	Fine Med Course Sand
	181		205	Fine Med Some Course Sand w/ couple Calish Liver
30	205	12	217	Fine Med Course Sand Small Gravel w/ course clay Love
10	217	13	230	Fine Few Med Sand w/few clay Stringers
	230		240	Brown Sandy Clay
20	240	21	261	Fine Med Some Course Sand w/ Few calich Layers
10	261	9	270	Fine Some Med Sand w/ Few calich Strips
30	270	10	280	Fine Med Course Sand Few Small Gravel w/ Tan Rock
	280		295	Soupstone
	295		300	Black Shale
			-	
				Max Gel -2
				Grout -3
				Hole Plus -4
				Perma Plus -1
			-	
		-		
	-			
			-	RECEIVED
	-	-	-	KEULI
	-		-	DEC 1 3 2021
	-	-		
-		-		Carden City Field Office Division of Water Resources
	-	-		Division of Vision
		-	-	



Change in point of diversion for water right 11068



- Authorized point of diversion
- Proposed point of diversion





All wells within 1/2 mile are on this map.

X	
	-

Garden City Field Office 4532 W. Jones, Suite B Garden City, KS 67846



Phone: 620-276-2901 Fax: 620-276-9315 www.agriculture.ks.gov

Mike Beam, Secretary

Laura Kelly, Governor

December 21, 2021

LAVAUGHN J ROTH PO BOX 1006 HOLCOMB, KS 67851-1006

Re: Water Right, File No. 11068

Dear Sir:

This is to advise you that Greg Rome has filed an application for approval of the Chief Engineer, Division of Water Resources, Kansas Department of Agriculture, for change in point of diversion under the above referenced application.

You can find the complete application posted by water right file number as referenced above at www.agriculture.ks.gov/divisions-programs/dwr/water-appropriation/notices

You are notified of this proposed point of diversion (well) so that you may furnish this office with any comments or other information you may want to submit. Such comments or other information must be received in this office within 15 days from the date of this letter.

Should you have any questions, please feel free to call this office. If you would prefer, an appointment could be arranged for additional assistance. Please refer to the file number when you contact us if you wish to discuss a specific file. Sincerely,

Sincerely,

Michael A. Meyer Water Commissioner

MAM

Pc: