## NOTICE

This scan only represents the application as filed. The information contained herein meets the requirements of K.A.R. 5-3-1 or K.A.R. 5-5-1, and has been found acceptable for filing in the office of the Chief Engineer. The application should not be considered to be a complete application as per K.A.R. 5-3-1b or K.A.R. 5-5-2a.

Submit completed application to: Kansas Department of Agriculture Division of Water Resources Field Office for your area. Call for address:

Topeka — (785) 296-5733 Stafford — (620) 234-5311 Stockton — (785) 425-6787 Garden City — (620) 276-2901 http://agriculture.ks.gov/dwr

## DWR FIELD OFFICE APPLICATION FOR APPROVAL TO CHANGE THE PLACE OF USE AND/OR THE POINT OF DIVERSION



STATE OF KANSAS

Filing Fee Must Accompany the Application, K.S.A. 82a-708b(b), as amended. Fee Schedule is on the third page of this application form.

Paragraph Nos. 1, 2, 3 & 5 must be completed. Complete all other applicable portions. If change in point of diversion is greater than 100 feet, or if place of use will be changed, include a topographic map or detailed plat showing the authorized and proposed point(s) of diversion and/or place of use.

diversion a	icoroi p	iaco o	uso.													_	-	EN/ED
					1	File No	)		1	14550	eethiy	303 (8) (8)	ar ay			h	3	EIVED : 00 pm 1 6 2021
Application	on is he	reby n	nade fo	or app	roval o	f the C	Chief E	ngine	er to ch	nange	the (ch	eck or	ne or b	oth):		Gar	den Ci	ty Field Offi
		1.			□ P	lace o	f Use			Point	of Dive	ersion				Divisio	on of V	Vater Resou
under the	water	right w	hich is	s the s	ubject	of this	applic	ation i	n acco	ordance	e with	the cor	ndition	s desc	ribed b	elow.		
The source	ce of su	ipply is	s:		⊠ G	round	water			Surfac	ce wat	er						
Name an						/E AG	COMF	PANY	Attn: G	Greg Lo	ove	Salvi Sa					10	jugusta Territoria
Phone No					-													
Name an	d addre	ess of	Water	Use C	orresp	onden	t: san	ne as a	above	- 14			EVI 7	1300				
Dhana M		,	`			100		Fm."	n al alu -				27.00		100			
Phone Ni	umber:		)					=mail	addres	ss:	1000	Section Section	epit in 1450	SALL SALE	Fi (M)			
	anthr ar	thoriz	od pla	no of I	oo io:													
The prese						ЭМРА	NY AH	n. Gre	a l ove									
	Land -	NA	ME:	LOVE		OMPA	NY Att	n: Gre	g Love						18408		20 TO	
The prese	Land -	- NA	ME:	LOVE	AG C						4111	and the			TEANS No. C. B			
The prese	Land -	- NA	ME:	LOVE vner, at	AG C		ental sh					V%			ng ig	1/4		TOTAL
The press Owner of (If there is	Land -	ADDRI	ME: ESS: landow	LOVE vner, at	AG Co	ippleme	ental sh	eets as	neces			V¼		NE1/4	SE	lan e de la com	SE¼	TOTAL ACRES
The press Owner of (If there is	Land -	ADDRI	ME: ESS: landow	LOVE vner, at	AG Co	ippleme	ental sh	eets as	neces	sary.)	SV	V¼			SE	1/4	SE¼	
The press Owner of (If there is	Land -	ADDRI	ME: ESS: landow	LOVE vner, at	AG Co	ippleme	ental sh	eets as	neces	sary.)	SV	V¼			SE	1/4	SE¼	
The press Owner of (If there is	Land -	ADDRI	ME: ESS: landow	LOVE vner, at	AG Co	ippleme	ental sh	eets as	neces	sary.)	SV	V¼			SE	1/4	SE¼	
Owner of  (If there is  ec. Twp.	Range  Dilication  Land -	NE½  NE½  NE¾	ME: Isss: Iandow NE NW/A a chair	wner, at	SE%	NE%	NW%	sw/s	SE%	NE%	SV NW½	V¼ SW¼	SE%	NE%	SE NW¼	1/4	SE%	
Owner of  (If there is ec. Twp.	Range  Dilication  Land -	NE½  NE½  NE¾	NE: Isss: Issued and Issued AME: Isss: Issued AME: Issued AME: Isss: Issued AME: Isss: Issued AME: Isss: Issued AME: Issued AM	sw/4 sw/4 sw/4	SE%	NE%	NW/A NW/A , it is p	sw// sw// sw//	SE%	NE%	SW NW%	V¼ SW¼	SE%	NE%	SE NW%	1/4	SE¼	ACRES
Owner of  (If there is  ec. Twp.  If this app Owner of  (If there is	Range  Range  Dication Land -	NE%  NE%  n is for  NDDRI  an one	NE: Iandow NE NAV'4  a chai AME: ESS: Iandow	wner, at sw/4 sw/4 sw/4 sw/4	SE¼	NE%	NW% NW% , it is p	sw// SW// SW//	SE%	NE%	SV NW%	sw/s	SE%	NE%	SE NW%	SW1/4 SW1/4		
Owner of  (If there is  ec. Twp.  If this app Owner of  (If there is	Range  Dilication  Land -	NE%  NE%  n is for  NDDRI  an one	NE: Iandow NE NAV'4  a chai AME: ESS: Iandow	wner, at sw/4 sw/4 sw/4 sw/4	SE¼	NE%	NW% NW% , it is p	sw// SW// SW//	SE%	sary.)  NE½  the pl	SV NW%	w// sw// use be	SE%	NE%	SE SE	SW1/4 SW1/4		TOTAL
Owner of  (If there is  ec. Twp.  If this app Owner of  (If there is	Range  Range  Dication Land -	NE%  NE%  n is for  NDDRI  an one	NE: Iandow NE NAV'4  a chai AME: ESS: Iandow	wner, at sw/4 sw/4 sw/4 sw/4	SE¼	NE%	NW% NW% , it is p	sw// SW// SW//	SE%	sary.)  NE½  the pl	SV NW%	w// sw// use be	SE%	NE%	SE SE	SW1/4 SW1/4		TOTAL

(	Presently a		THE POST																
	One in the		NE		Quarter o	f the	NE	0.41	_ Qu	arte	er of	the	CHER	A.J.	SV	N	SEL CO	Toler li	_ Qua
							27												
i	n	Gray		County	, Kansas, _	2530	feet North _	26	370	f	eet \	Nes	t of S	Sou	thea	st c	orne	r of	section
A	Authorized	Rate			Authorized	Quantity	UMASE	100	Dept	th o	fwel	1		268	Par	7 16	(fee	t)	SHOT,
(	DWR use	only: C	omput	er ID No.	2	GP	S	1130	feet	No	orth					fee	t We	st)	
							ed as follows:												
F	Proposed	point of	diversi	ion: (Cor	nplete onl	y if chang	ge is request	ed o	r if e	xist	ing	poir	nt is	bet	ter c	les	cribe	ed b	y GP
(	One in the		NW		Quarter o	f the	SW		Qu	arte	er of	the			SI	N			Qua
C	of Section		12	HERE HERE	, Townsh	ip	27		So	uth	, Ra	nge	SHOR	DH	2	29			
i	n	Grav		County	. Kansas,	775	_ feet North _	47	743	f	eet \	Wes	t of S	Sou	thea	st c	orne	r of	section
F	Proposed F	Rate	CHIANAL	madada I	Proposed (	Quantity	sale in maic	ensí	Prop	ose	ed we	ell de	epth	(fee	t) -	39	0	1671	tions.
							other water rig												
		141100 2												221,	IA VER	12.74	ALC:	10.21	RIVER OF
F	Presently	authoriz	zed poir	nt of dive	ersion:	and Carrier out	Marie perference and increase	arther to					_						
_						f the			O	ıartı	er of	the							Ous
	or Section.			County	, TOWNSH	ıb	_ feet North _		_00	uuii	, na	Mos	+ 06 6	2011	thoo	et c	orno	rof	cocti
							_ leet Notur_												
,	Aumonzeu	rate_		ID No	Authorized	Quartity	os_	1000	Deh	ulo	we			150	•	5	4 101		
			-		The same and the		ed as follows:			1-17-77									
							ge is request												
(	One in the				_ Quarter o	f the		Name of	_ Qu	lart	er of	the	-		7.00				_ Qua
C	of Section.				Townsh	ip	Salah dan	100	_ So	uth	, Ra	nge		1039A				36.5	(E
							feet North _												
F	Proposed F	Rate			Proposed (	Quantity _			Prop	oose	ed w	ell de	epth	(fee	t)	2 3	e al fill		
7	This point i	s: TA	dditional	Well [	7 Geo Cer	ter List o	other water rig	hts t	hat w	ill u	ise t	his p	oint						
(	The change (please be s need better	specific)_					30	0	200		100		0		100		200		300
	If a well, is t	the test h	nole log a	attached?	⊠ Yes	No		E man	-	1	-	1	Ī		State		_		E
1							200	-1	T		T	- 1	=	1	+	1	+	1-	200
	The change		)(will be)		ed by?		200		-				Ξ				_	1-	200
1			)(will be)		ed by?		200		-				Ξ				_		=
1	The change 2021		)(will be)		ed by?		200		+				Ξ				_		100
7 2		e(s) (was		) complete	ed by?		100		- + -	1	- + -	ı		1	- + -	-	- + -	1-	100
1 2	2021	e(s) (was	ion is a v	) complete			200		- + -	1	- + -	ı		1	- + -	-	- + -	1-	100
1 2	2021 If the point of	e(s) (was	ion is a v	) complete			100		+	1	- + - - -	1			- + - -	1	- + - -	-	100 +1 0 E
1 2	2021 If the point of	e(s) (was	ion is a v	) complete			100 West 0		+	1	- + - - -	1		1	- + - -	1	- + - -	-	100 +1 0 E
1 (	2021 If the point of	e(s) (was of diversi	ion is a v	) complete well:	e old well?		100 West 0		+	1	- + - - -	1		1	- + - -	1	- + - -	-	100
1 (	2021 If the point ( (a) What a	e(s) (was of diversi	ion is a v	) complete well:	e old well?		100 West 0		+	1	- + - - -	1		1	- + - -	1	- + - -	-	100 +1 0 E
1 (	of the point of th	e(s) (was of diversi	ion is a voing to do	well:	e old well?		100 West 0		+	1	- + - - -	1		1	- + - -	1	- + - -	-  -  -	100 +1 0 E
1 (	2021 If the point ( (a) What a	e(s) (was of diversi are you g will this b	ion is a voing to do	well: do with the	e old well?		100 West 0		+	1	- + - - -	1		1	- + - -	1	- + - -	-  -  -	100 E
1 (	of the point of th	e(s) (was of diversi are you g will this b	ion is a voing to done?	well: do with the	e old well?		100 West 0 100 ed? 200		-+	 	-++-+	 		-	-+	 	-++-	-  -  -	100 E
7 2 1 (	of the point of th	e(s) (was of diversione you go will this be er Manag	ion is a voing to done?  gement E	well: do with the	e old well?	1316	100 West 0 100 ed? 200		-+	 	-+	 		-	+   -   -   +   +   -	 	-+	-  -  -	100 E 100 200
1 (	2021 If the point (a) What a (b) When was	of diversion of di	ion is a voing to done?  gement E	well: do with the	e old weil?	ion attache	100 West 0 100 ed? 200		-+	 	-++-+	 		1 1 1 1 1 1 1 1 1 1 1 1 1 1 1 1 1 1 1 1	- + + - + 100		-++-	-  -  -	100 E 100 E 300

14550

14. If the proposed groundwater point of diversion is 300 or fewer fe	et from the existing point of diversion, complete the following:
(a) Does the undersigned represent all owners of the currently  Yes No (If no, all owners must sign this a	
(b) Will the ownership interest of any owner of the currently a affected if this application is approved as requested?  ☐ Yes ☐ No (If yes, all owners must sign this	authorized place(s) of use identified in this application be adversely application.)
(c) If this application is not approved expeditiously, will there be Yes No (If no, all owners must sign this a	
If the application proposes a surface water change in point of diversi or a change in place of use, the application must be signed by all ow agent (attach notarized statement authorizing representation).	ion, a groundwater change in point of diversion greater than 300 feet, vners of the currently authorized place of use, or their duly authorized
age and the owner, the spouse of the owner, or a duly aut	
(TREGORY E. LOVE	Susan M Love
(Please Print)	(Please Print)
(Owner)	(Spouse)
(Please Print)	(Please Print)
(Owner)	(Spouse)
(Please Print)	(Please Print)
State of Kansas  County of Gray	
of More Company Control of More Company Color of More Company Color of More Management of More Company Color of Kanada and More Color of Kanada an	NER ansas ( / / / / / / / / /
My Commission Expires 11-14.2024	/ Notary Public
ONLY COMPLETE APPLICATIONS WILL BE PROCESSED. To be completed accurate information; maps, if necessary, must be included; signatures of all the appropriate fee must be paid.	te, all of the applicable portions of the application form must be completed wit the appropriate owners' must be affixed to the application and notarized; and
FEE SCI	HEDULE
Each application to change the place of use or the point of diversion forth in the schedule below: Make checks payable to: Kansas Dep  (1) Application to change a point of diversion 300 feet or les  (2) Application to change a point of diversion more than 300  (3) Application to change the place of use	artment of Agriculture

## SUMMARY ORDER APPROVING APPLICATION FOR CHANGE AND IMPOSING CONDITIONS

This Summary Order is issued under authority of K.S.A. 82a-708b, as amended, and K.A.R. 5-5-1, et seq. and other applicable provisions of the Kansas Water Appropriation Law, K.S.A. 82a-701 et. seq., and rules and regulations promulgated thereunder, With the exception of those conditions expressly contained herein, this Summary Order does not change the terms, conditions and limitations of File No. 14550 A change application was received on On and after the effective date of this summary order, the authorized place(s) of use shall be located substantially as shown on the topographic map accompanying the application to change the place of use. 

Applicable Not Applicable The change in point of diversion shall not impair existing rights and shall be limited to the same source or sources of water as previously authorized. The point of diversion authorized by this summary order shall be located within a \_\_\_\_\_radius of the authorized point(s) of diversion. 

Applicable 

Not Applicable The point(s) of diversion described herein is administratively corrected to be more accurately described using the Global Positioning System (GPS), as described in the application. 

Applicable 
Not Applicable The point(s) of diversion authorized herein shall not actually be located more than authorized point(s) of diversion. 

Applicable 
Not Applicable feet from the previously 5. 6. As required by K.A.R. 5-3-5d, if the works for diversion is a well with a diversion rate of 100 gallons per minute or more, a tube or other device suitable for making water level measurements shall be installed, operated and maintained in accordance with K.A.R. 5-6-13. 

Applicable Not Applicable The owner of the authorized place(s) of use shall properly Install an acceptable water flow meter on or before December 31, 20\_\_\_\_\_, or before the first use of water, whichever occurs first. The water flow meter shall be installed, operated and maintained in accordance with K.A.R. 5-1-4 through 5-1-12. As required by K.S.A. 82a-732, as amended, and K.A.R. 5-3-5e, the owner shall maintain records and report the reading of the water flow meter and the total quantity of water diverted annually to the Chief Engineer by March 1 following the end of each calendar year. ☐ Not Applicable ☐ Applicable Installation of the works for diversion of water shall be completed on or before December 31, 20\_\_\_\_\_, or within any authorized extension of time. By March 1, 20\_\_\_\_\_ the applicant shall notify the Chief Engineer that construction of the works for diversion has been completed, on the form provided by the Chief Engineer, as required by K.A.R. 5-8-4e. ☐ Not Applicable ☐ Applicable The completed well log shall be submitted with the required notice. ☐ Applicable ☐ Not Applicable 10. All diversion works into which any type of chemical or other foreign substance will be injected into the water shall be equipped with an in-line, automatic, quick-closing check valve capable of preventing pollution of the source of the water supply. The check valve(s) shall be installed, operated and maintained in accordance with K.A.R. 5-3-5c. 

Applicable Additional Conditions are attached. ☐ Yes 12. In accordance with K.S.A. 82a-708a, as amended, and K.A.R. 5-5-14, all of the owners of the authorized place(s) of use of water appropriated under the above-referenced file number are responsible for compliance with its terms, conditions and limitations, as amended and/or supplemented by this Summary Order, and with applicable provisions of the Kansas Water Appropriation Law and the Rules and Regulations promulgated thereunder. Failure to comply with these provisions may result in civil penalties pursuant to K.S.A. 82a-737, as amended, and/or the suspension or revocation and dismissal of the water or appropriation right or any other enforcement actions authorized by law. FOR OFFICE USE ONLY Administrative Appeal and Effective Date of Order APPLICATION APPROVED AND If you are aggrieved by this order, pursuant to K.S.A. 82a-1901, SUMMARY ORDER ISSUED you may request an evidentiary hearing before the Chief Engineer or request administrative review by the Secretary of Agriculture. A request for hearing by the Chief Engineer must be filed within 15 days of service of this Order and a request for administrative review by the Secretary must be filed within 30 days pursuant to K.S.A. 77-531. Any request for administrative By: Duly Authorized Designee of the Chief Engineer (Print Name): review must state a basis for review pursuant to K.S.A. 77-527. File any request with Kansas Department of Agriculture, Division of Water Resources - Kansas Department of Agriculture Date of Issuance: Legal Division, 1320 Research Park Drive, Manhattan, KS 66502. Failure to timely request a hearing or review may State of Kansas preclude review under the Kansas Judicial Review Act. SS For Use by Register of Deeds County of Acknowledged before me on Signature: Notary Public My commission expires: \_ (Notary Seal)

3795 W. Jones Ave. Garden City, KS 67846 PH: 620-277-2389



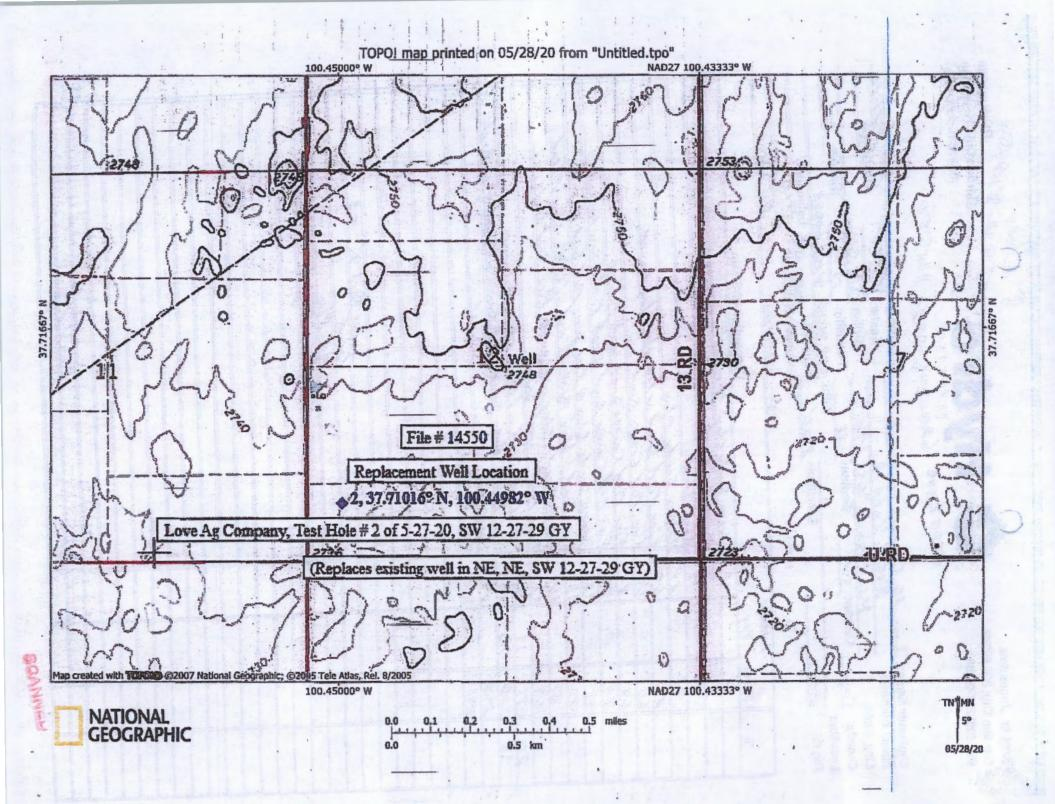
NE, NE, S W 12-97-99 Gy

Garden City, KS 67846

Fax: 620-277-0224

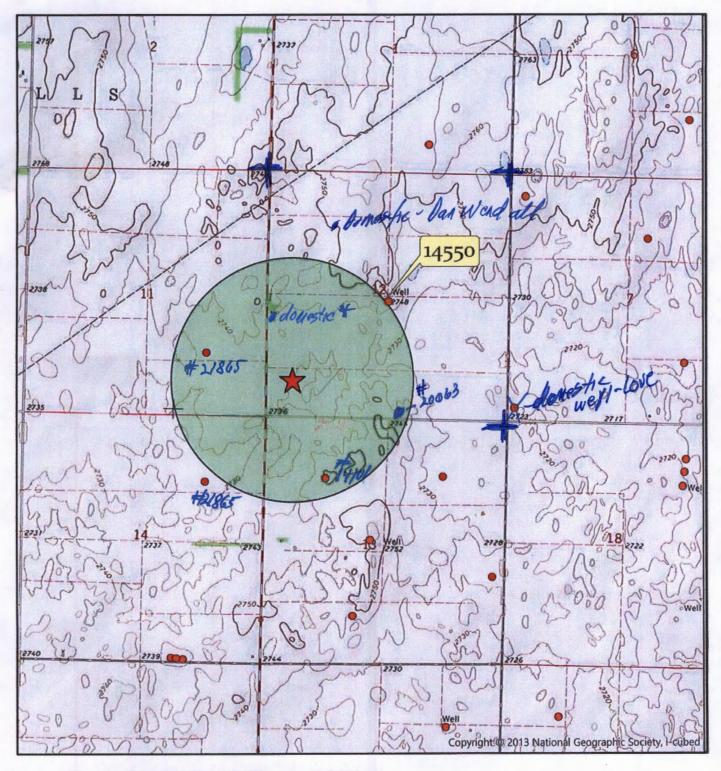
GREG LOVE 620-846-0222 14550

treet Ad			24506	R'0 A 0 14 Test #: Z ELOG: Yes
ty, State	9:	M	ONTE	Suma Kis 67867 Driller: Dale Guinn
ounty:	Gray	Quarter	SW	Section: 12 Township: 27 Range: 29
cation:		M P		GPS: N37,71016 W100,44992
g#:	10002	er ermi	1-1-	Elevation: 2726 Static WL: Approx 209 Estimated?
4		In way to the		Proposed Well Depth 5/0
			-	WEIL LOCATION 20' Sume
garan and	Withman att	Footage	. 44	
%	From	Pay	To	Description of Strata
J. J. Monador	0	the water our	2	Brown Sundy Clay "Top Sail"
- employer 3	2	201.10	5	Brown Sandy Clay
B'-w	3	31, 5, 2741	9	Fine Sand
	9	- control of control	21	Brown Sandy Clay
	21	municipal !	60	Fine Med Sind w Icosple Clay Laures
	60		16.8	Fine Med Course Sand
9.4		A's seems in	84	Fine Med Course Sand Small Gravel
7	68	**	94	Fint Med Course Sand Small Med Large Gravel
	84	The support to the su		
	94	* : *	123	Brown Sandy Clay of Fire Some Med Sand Mixed
	123	to apply and apply	137	Fine Sand & Lime Rock Mixed w/Little Clay Mixed
	137	2 9 17 mg	169	Brown Sandy Clay w / Conste Fine Sand Broks "
per resident	169		177	Fire Med Course Sand
20	177	77 12	220	Fine Med Sand w/ Some clay stringers
35	220	70	290	Fine Med Course Sand Small Gravel & Brown & Tan Roele
	290	Add No	291	Sassifeire "
-1	291	den to the second	300	Black Shale
			Same Prints	
+		Jane San	-	and the second of the second o
1		* *	-	the state of the s
A Fire books	1 1 1 mm 1	- 1 - 100 Tail - 100		
		41 sirees 13		<b>国际新疆区</b>
		1		Super Gel X -3
				Grout -2
	1.1	,1		Hok 12/49 -6
-				Perma 19/ma -1
1		-	1/12	
	-	100		
114			-	
	- 11			
*****	***	-	* 4 × Ex 100	
	20,000		-	
		-	2 24 7	
		1		
		• 44		A CONTROL OF THE CONT
		10 ml		



## Domestie Well \* John & Crystal Hetaleston 20602 12 Rd Montezuma

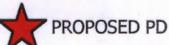
**CHANGE IN POINT OF DIVERSION 14550** 



Township 27 South Range 29 West **Gray County** 

All wells of any kind within a half mile of the proposed point of diversion are shown:

POINT OF DIVERSION







current well

11 LOCATION OF WATER WELL: Fraction ! Section Number ! Township Number Range Number COUNTY: 035 GRAY ! NE 1/4 NE 1/4 : 12 : T 27 : R 29 Distance and direction from nearest town or city street address of well if located within city? APPROX. 8 MILES SOUTH & 1/2 MILE WEST OF INGALLS 12 WATER WELL DWNER: MILLER, JOHN RR#, St. Address, Box # : 20606 12 RD Board of Agriculture, Division of Water Resources City, State, ZIP code : MONTEZUMA, KS 67867-9033 Application Number: 14,550 4 DEPTH OF COMPLETED WELL 268 ELEVATION: 13 LOCATE WELL'S LOCATION WITH : AN "X" IN SECTION BOX: Depth(s) Groundwater Encountered Oft. o ft. ! WELL'S STATIC WATER LEVEL 148 ft. below land surface measured on mo/day/yr 05/13/98 ! Pump testdata: Well water was 195 ft. after 4 hours pumping 1757 gpm; Estimated Yield 1757 gpm: Well water was 0 ft. after O hours pumping R'----; E ; Bore Hole Diameter 24 in. to 268 ft., and in. to : 1 WELL WATER TO BE USED AS: 02 IRRIGATION ; Was a chemical/bacteriological sample submitted to department? No ; ! If yes, mo/day/yr sample was submitted 11/ Water well disinfected? Yes: 15 TYPE OF BLANK CASING USED: 01 STEEL CASING JOINTS: WELDED ; Blank casing diameter 16 in. to 268 ft., Dia in. to Oft., Dia in. to O ft. Casing height above land surface 12 in., weight 39 lbs/ft. Wall thickness or gauge No. .230 TYPE OF SCREEN OR PERFORATION MATERIAL: 01 STEEL SCREEN OR PERFORATION OPENINGS ARE: 01 CONT. SLOT SCREEN PERFORATED INTERVALS: From 152 ft. to 172 ft., From 228 ft. to 258 ft. From 182 ft. to 212 ft., From 0 ft. to Oft. GRAVEL PACK INTERVALS: From 20 ft. to 268 ft., From 0 ft. to 0 ft. From 0 ft. to 0 ft., From 0 ft. to 0 ft. 16 GROUT MATERIAL 03 BENTONITE 0 ft. to 20 ft., From Oft. to Oft., From Oft. to Grout Intervals: From What is the nearest source of possible contamination: 14 ABAND. WELL Direction from well? NORTHWEST How many feet? FROM : TO : FROM : PLUGGING INTERVALS TO : LITHOLOGIC LOG 0 : 23 ; 02 SILT 27 : 04 SANDY CLAY 23 : 27 : : O7 FINE SAND O4 SANDY CLAY 69 : 04 BANDY CLAY 36 BYP ROCK 23 BANDSTONE 82 : 07 FINE SAND OB MEDIUM SAND 09 COARSE SAND 69 62 : 113 : 05 SAND 11 BRAVEL 132 : 04 SANDY CLAY OF FINE SAND OB HEDIUM SAND 113 132 ! 142 : 05 SAND 11 SRAVEL 142 : 149 ! 20 LIMESTONE O1 CLAY 172 : 05 SAND 11 SRAVEL 28 ROCK 7 CONTRACTOR'S OR LANDOWNER'S CERTIFICATION: This water well was Constructed under my jurisdiction and was completed on (mo/day/year) 05/08/98 and this record is true to the best of my knowledge and belief. Kansas

Water Well Contractor's License No. 145 This Water Well Record was completed on (mo/day/yr) 06/17/98

by (signature)

under the business name of HENKLE DRILLING & SUPPLY

	ON OF : 03!		200			; Fract		E 1/-	4 SW	1/4	Sect	ion Number	; Townsh:	and the second second		-
	WELL (					MILLER, J 20606 12					***************************************	Board of A	griculture,	Division (	of Water	Resources
ity,	State	ZIP	CO	de	1	MONTEZUMA	, KS	6786	7-9033			Applicatio	n Nuaber: 1	,550		
FROM		TO	!			L	ITHOLO	GIC LOG								
172		183	1	01	CLAY											
183	1	190	1	05	SAND	04 SANDY	CLAY				1					
190	1	197	1	05	SAND						1					
197	i i	207	1	01	CLAY	05 BAND					1					
207	1	212	1	05	SAND	01 CLAY					1					
212	1	228	1			Y CLAY 07	FINE	BAND								
228		258	1			28 ROCK					1					
258		261	3			20 LINES	TONE				1					
261	1	265	1	19	SHAL	.E										
			1													
	1		1								1					

<sup>7</sup> CONTRACTOR'S OR LANDOWNER'S CERTIFICATION: This water well was Constructed under my jurisdiction and was completed on (mo/day/year) 05/08/98 and this record is true to the best of my knowledge and belief. Kansas Water Well Contractor's License No. 145 This Water Well Record was completed on (mo/day/yr) 06/17/98 under the business name of HENKLE DRILLING & SUPPLY by (signature) Musif Prichment

Garden City Field Office 4532 W. Jones, Suite B Garden City, KS 67846



Phone: 620-276-2901 Fax: 620-276-9315 www.agriculture.ks.gov

Mike Beam, Secretary

Laura Kelly, Governor

March 17, 2021

JOHN & CRYSTAL HEDDLESTEN 20602 12 RD MONTEZUMA KS 67862

RE:

Water Right, File No. 14550

Dear Sir:

This is to advise you that Love Ag Company has filed an application for approval of the Chief Engineer, Division of Water Resources, Kansas Department of Agriculture, to point of diversion under the above referenced application. An irrigation well is proposed to be relocated.

You can find the complete application posted by water right file number as referenced above at <a href="https://www.agriculture.ks.gov/divisions-programs/dwr/water-appropriation/notices">www.agriculture.ks.gov/divisions-programs/dwr/water-appropriation/notices</a>

You are notified on this proposed point of diversion (well) so that you may furnish this office with any comments or other information you may want to submit. Such comments or other information must be received in this office within 15 days from the date of this letter.

Should you have any questions, please feel free to call this office. If you would prefer, an appointment could be arranged for additional assistance. Please refer to the file number when you contact us if you wish to discuss a specific file.

Sincerely,

Michael A. Meyer Water Commissioner

MAM

Pc:

Groundwater Management District No. 3

Garden City Field Office 4532 W. Jones, Suite B Garden City, KS 67846



Phone: 620-276-2901 Fax: 620-276-9315 www.agriculture.ks.gov

Mike Beam, Secretary

Laura Kelly, Governor

March 17, 2021

LEROY WENDEL Attn: DANIEL WENDEL PO BOX 117 INGALLS, KS 67853-0117

RE:

Water Right, File No. 14550

Dear Sir:

This is to advise you that Love Ag Company has filed an application for approval of the Chief Engineer, Division of Water Resources, Kansas Department of Agriculture, to point of diversion under the above referenced application. An irrigation well is proposed to be relocated.

You can find the complete application posted by water right file number as referenced above at www.agriculture.ks.gov/divisions-programs/dwr/water-appropriation/notices

You are notified on this proposed point of diversion (well) so that you may furnish this office with any comments or other information you may want to submit. Such comments or other information must be received in this office within 15 days from the date of this letter.

Should you have any questions, please feel free to call this office. If you would prefer, an appointment could be arranged for additional assistance. Please refer to the file number when you contact us if you wish to discuss a specific file.

Sincerely,

Michael A. Meyer

Water Commissioner

MAM

Pc:

Groundwater Management District No. 3