NOTICE

This scan only represents the application as filed. The information contained herein meets the requirements of K.A.R. 5-3-1 or K.A.R. 5-5-1, and has been found acceptable for filing in the office of the Chief Engineer. The application should not be considered to be a complete application as per K.A.R. 5-3-1b or K.A.R. 5-5-2a.

Submit completed application to: Kansas Department of Agriculture Division of Water Resources Field Office for your area. Call for address:

Topeka — (785) 296-5733 Stafford — (620) 234-5311 Stockton — (785) 425-6787 Garden City — (620) 276-2901 http://agriculture.ks.gov/dwr

DWR FIELD OFFICE APPLICATION FOR APPROVAL TO CHANGE THE PLACE OF USE AND/OR THE POINT OF DIVERSION



STATE OF KANSAS

Filing Fee Must Accompany the Application, K.S.A. 82a-708b(b), as amended. Fee Schedule is on the third page of this application form.

Paragraph Nos. 1, 2, 3 & 5 must be completed. Complete all other applicable portions. If change in point of diversion is greater than 100 feet, or if place of use will be changed, include a topographic map or detailed plat showing the authorized and proposed point(s) of diversion and/or place of use.

						F	File No	. 2350	6										25 2021
F	pplicati	on is he	reby n	nade fo	or appi	roval o	f the C	hief E	nginee	r to ch	ange	the (ch	eck or	e or b	oth):		0		
	□ P							Place of Use Point of Diversion					Bivision of We			Mater Poor			
ı	inder the	water	right w	hich is	the s	ubject	of this	applic	ation i	n acco	rdance	e with t	he cor	dition	s desc	ribed b		ion or v	valer Rest
	he sour						round					ce wate							
1	Name ar	d addre	ess of	Applica	ant: U	nruh G	Brain F	arms/F	Roger	Unruh		(april	(MA)						
6	25 S C	wgill D	Gard	en City	KS 6	7846	1					3 7 322				1		110	
	Phone Number: Email address:																		
1	lame ar	d addre	ess of	Water	Use C	orresp	onden	t: UNI	RUH, F	ROGE	RG&	RAND	ALL	200					
	25 S C	7			The state of the s				William To State										
	Phone N		The state of the s	Branch Hall Co.		221.31	1 2 3 7 7 1 1		Email	addre	ss:						1985	Marso Vi	12.18.18.18.18.18.18.18.18.18.18.18.18.18.
	The presently authorized place of use is: Owner of Land NAME:																		
(Owner of																		/
				TEN THE PER	200	200 - 5	11377		1177					1 0%	den la	Variation	11 100	/	
(If there is	more th	an one	landov	ner, at	tach su	ppleme	ental sh	eets as	neces	sary.)					West Street	/		
			NE¼				NW¼			SW¼			SE%				TOTAL		
ec.	Twp.	Range	NE¼	NW1/4	SW1/4	SE1/4	NE1/4	NW1/4	SW1/4	SE1/4	NE1/4	NW¼	SW1/4	SE1/4	NE%	NW¼	SW1/4	SE1/4	HONEO
					-	-									-	11 - 12 - 1			1937
	all byten	31. 19. 5	W(2) 1, 1,	to the factor	(St) jego		44.44	1 - 25	devise.					- 7	-		72.00		The second second
			1								/			100					
	f this ap Owner o	Land -	NA	ME:	200						7.10				T- 1				
(If there is	more th	an one	landov	vner, at	tach su	ppleme	ental sh	eets as	neces	sary.)		- H				1.51/		
	NE¼		NW¼			SW¼			SE¼				TOTAL						
ec.	Twp.	Range	NE%	NW1/4	SW1/4	SE1/4	NE1/4	NW1/4	SW1/4	SE1/4	NE1/4	NW1/4	SW1/4	SE1/4	NE1/4	NW1/4	SW1/4	SE¼	ACRES
				Lance Control									1		07/48/	TO THE	成立法	100	
	/				er in	And the		1 6/2		The sa		5 / 1 / 1 / 1 / 1 / 1 / 1 / 1 / 1 / 1 /	The	the gra		and A	- 11 /25		
					- 51 -4 -5	17.35 LA	170	100			A COLUMN	MARK LINE		THE PARTY	1000				

0.	Presently authori	3-1-1			No.		-	dans.							
			Quarter of t	The same of the sa			The state of the s		A COLUMN TO SERVICE STATE OF THE PARTY OF TH		A Principle of the Paris				
			South, Range 34												
	in Finney		_ County, Kansas,	1657	feet North_	40	18	feet V	Vest	of S	Southeast corner of section.				
	Authorized Rate _		Authorized Corer ID No. 7	uantity	1/8/		Depth	of well				IN CAR	_ (fee	t)	
	(DWR use only:	Comput			feet l	North _	7 7 6	****	le specifi	_ fee	t We	st)			
	AT THE RESIDENCE OF A PROPERTY	☐This point will not be changed ☐This point will be changed as follows: ☐ No change, point better described with GPS as follows:													
			ion: (Complete only	THE RESERVE TO SERVE THE PARTY OF THE PARTY	The second secon		1			10 10-05		LANG AREST	110,000	LEW NUMBER	V 35 21/2
			Quarter of t												
			, Township												
			_ County, Kansas,												
1	the second secon		Proposed Qu												
L	This point is: A	dditiona	Well Geo Cente	r List oth	er water rig	nts th	at will	use th	is po	int_		-	PERM	1.46	•
Г	the stander of eliginal		A AND A STATE OF THE PERSON OF		THE ROLL WOLLD	All THE	Too by	eli sar	121/11/11	LIVE TO	AN TELES	POR CAL	The state of		
	Presently authori	zed poi	nt of diversion:			/	-								
	One in the		Quarter of t	ne			_ Qua	nter of t	tne _			-			Quarter
1	of Section		, Township	- Ha		Her	Sou	tn, Ran	ige _						_ (E/VV),
	in		_ County, Kansas,		reet North_		D "	_ teet v	vest	or S	outne	ast c	corne	r or s	ection.
	Authorized Rate _	idu (S ¹ e)	Authorized C	luantity		THEOR	Depth	of well	Olar -	I ST	m gy-		_ (fee	t)	
	(DWR use only: (Comput	er ID No.	_ GPS		7	teet i	North _				_ Tee	t we	St)	
			ged This point will b	THE RESERVE OF THE STREET											
1			ion: (Complete only												
	One in the		Quarter of t	he	Jin il La		_ Qua	rter of	the _	111 1		-			Quarter
			Township												
	in		_ County, Kansas,	AUT BY	feet North_			_ feet V	Vest	of S	outhe	ast c	corne	rofs	ection.
			Proposed Qu										110		•
L	This point is:	aditiona	Well Geo Cente	LISCOUT	er water rig	וונס נו	iat will	use an	is pu	mic_	CAY S-1				
	The changes here (please be specific)		esired for the following	g reasons?		0	200	100	No HIIII	orth 0	100	, , ,	200	П П	00
	If a well, is the test	hole log	attached? Yes	No	200	-1	+	+	1 -		1 +	1	+	1-	200
	The change(s) (was	s)(will be) completed by?			-	_	-		=	_		-		
					100		+	1+	1 -		1 +	. 1	+	1-	100
										=					
0.	If the point of divers	sion is a	well:				_			4000		-		15	
	(a) What are you g	going to	do with the old well?		West 0	1111111	11/11/11	11111 111	1 1111	2) III	hinh	111	mlin	1111	0 East
					and the same of		-	_		=	-		-	-	
					100		+	1+	1 -		1 +	. 1	+	1-	100
	(b) When will this	be done	- Face - Windships	miritani	200		1.0	A STATE OF				- JACK	HARTH.	13	7112115
						494	7		- 11		Si ya		1	1	
1.			District recommendation	attached?	200	-1	+	1+	1 -	=	1+	. 1	+	1-	200
	☐ Ye	es 🛛	No		21.5			-	rul ny	=	11/1		Wigits.		
						indu	ulm	hilin	din	Ī,,,,	hol	mle	ulm	din	
2.	Assisted by Alex To	orrance		146 ALV 101 M	30	0	200	100		0	100)	200	3	100
3a	a topographic may sources, show all w of the proposed po addresses of the ov names and addresses	O feet of p or ae yells (incloint of diwners. Feeses o	rsion will be relocated methe existing point of diversial photograph. For uding domestic) within eversion and the names for surface water source of the landowner(s) of mile upstream from y	ersion, attac groundwat one-half mi and mailir es, show the	ch 13b.If the er of the diagong divente about the divente about th	ram rsion.	showr (PLI epres	point on above EASE N	diver	ersic rela	will be on, inc tion in	e relo	e its l	with locat isting	

14. If th	ne proposed groundwater point of diversion is 300 or	fewer feet from the existing point of diversion, complete the following:
(a)	Does the undersigned represent all owners of the call Yes No (If no, all owners must si	urrently authorized place(s) of use identified in this application? ign this application.)
(b)	Will the ownership interest of any owner of the cur affected if this application is approved as requested Yes No (If yes, all owners must	
(c)	If this application is not approved expeditiously, will ☐ Yes ☐ No (If no, all owners must si	there be substantial damage to property, public health or safety? ign this application.)
or a cha		f diversion, a groundwater change in point of diversion greater than 300 feet, by all owners of the currently authorized place of use, or their duly authorized).
age an	d the owner, the spouse of the owner, or a dehalf, in regards to the water right(s) to white the correct and content in this application are true, correct and content in the content	th or affirmation and under penalty of perjury, that I am of lawful luly authorized agent of the owner(s) to make this application on this application pertains. I further verify that the statements complete. Kansas, this 25 day of January, 2021.
Daleu a	2 THOSEN CITY	day of
1	Regard. Unsul	(Spouse)
×	Roger G. Unruh (Please Print)	(Please Print)
	Randal L. Untuh	(Spouse)
	(Please Print)	(Please Print)
	(Owner)	(Spouse)
	(Please Print)	(Please Print)
County		
of her	reby certify that the foregoing application was	signed in my presence and sworn to before me this 2577 day
	STREET KAISAS MY	ATHERINE REINERT NOTARY PUBLIC STATE OF KANSAS App. Exp. Sept. 14, 2022 APP. Exp. Sept. 14, 2022
	Illission Expiles	The transfer of the second
accurate	OMPLETE APPLICATIONS WILL BE PROCESSED. To be information; maps, if necessary, must be included; signatu opriate fee must be paid.	e complete, all of the applicable portions of the application form must be completed with res of all the appropriate owners' must be affixed to the application and notarized; and
Fact or	선 경기는 이 사람이 시작되었다. 이 이 이 가장들은 사이가 보고 있다면 이 아니는 이 사람이 되었다. 이 사람이 되었다. 이 사람이 되었다면 살아 없었다면 때문	EE SCHEDULE iversion under this section shall be accompanied by the application fee set
forth in	the schedule below: Make checks payable to: Kans	sas Department of Agriculture
	(2) Application to change a point of diversion more	eet or less
		\$200

SUMMARY ORDER APPROVING APPLICATION FOR CHANGE AND IMPOSING CONDITIONS

This Summary Order is issued under authority of K.S.A. 82a-708b, as amended, and K.A.R. 5-5-1, et seq. and other applicable provisions of the Kansas Water Appropriation Law, K.S.A. 82a-701 et. seq., and rules and regulations promulgated thereunder, With the exception of those conditions expressly contained herein, this Summary Order does not change the terms, conditions and limitations of File No. 23506 A change application was received on On and after the effective date of this summary order, the authorized place(s) of use shall be located substantially as shown on the topographic map accompanying the application to change the place of use.

Applicable
Not Applicable The change in point of diversion shall not impair existing rights and shall be limited to the same source or sources of water as previously authorized. The point of diversion authorized by this summary order shall be located within a ______ foot radius of the authorized point(s) of diversion.

Applicable

Not Applicable The point(s) of diversion described herein is administratively corrected to be more accurately described using the Global Positioning System (GPS), as described in the application.

Applicable
Not Applicable The point(s) of diversion authorized herein shall not actually be located more than ______ feet from the previously authorized point(s) of diversion.

Applicable Not Applicable 6. As required by K.A.R. 5-3-5d, if the works for diversion is a well with a diversion rate of 100 gallons per minute or more, a tube or other device suitable for making water level measurements shall be installed, operated and maintained in accordance with K.A.R. 5-6-13.

Applicable Not Applicable The owner of the authorized place(s) of use shall properly Install an acceptable water flow meter on or before December 31, 20____, or before the first use of water, whichever occurs first. The water flow meter shall be installed, operated and maintained in accordance with K.A.R. 5-1-4 through 5-1-12. As required by K.S.A. 82a-732, as amended, and K.A.R. 5-3-5e, the owner shall maintain records and report the reading of the water flow meter and the total quantity of water diverted annually to the Chief Engineer by March 1 following the end of each calendar year.

Applicable

Not Applicable Installation of the works for diversion of water shall be completed on or before December 31, 20____, or within any authorized extension of time. By March 1, 20____ the applicant shall notify the Chief Engineer that construction of the works for diversion has been completed, on the form provided by the Chief Engineer, as required by K.A.R. 5-8-4e.

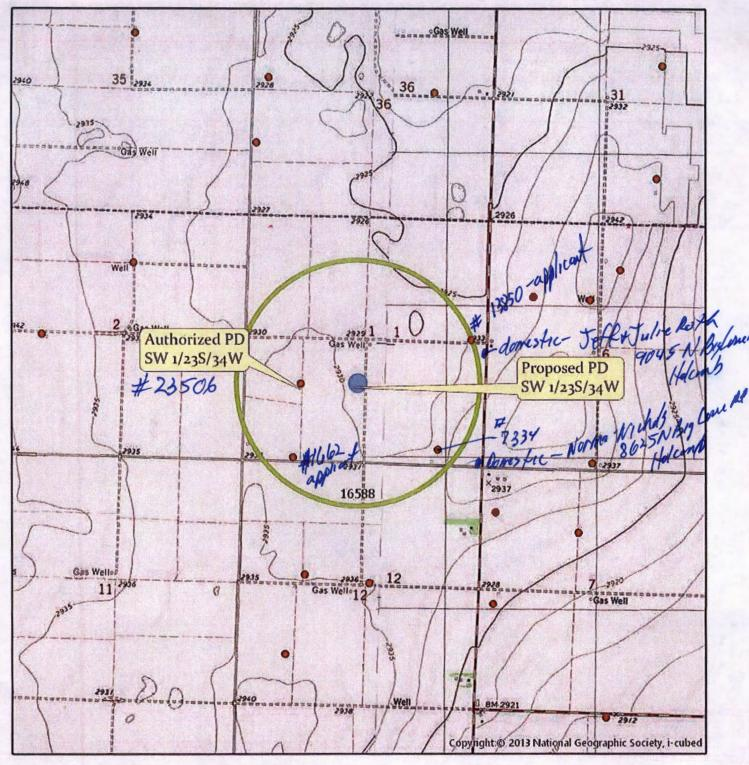
Applicable \[\Boxed{\text{NotApplicable}} \] The completed well log shall be submitted with the required notice. ☐ Applicable ☐ Not Applicable 10. All diversion works into which any type of chemical or other foreign substance will be injected into the water shall be equipped with an in-line, automatic, quick-closing check valve capable of preventing pollution of the source of the water supply. The check valve(s) shall be installed, operated and maintained in accordance with K.A.R. 5-3-5c.
Applicable Not Applicable 11. Additional Conditions are attached. ☐ Yes ☐ No 12. In accordance with K.S.A. 82a-708a, as amended, and K.A.R. 5-5-14, all of the owners of the authorized place(s) of use of water appropriated under the above-referenced file number are responsible for compliance with its terms, conditions and limitations, as amended and/or supplemented by this Summary Order, and with applicable provisions of the Kansas Water Appropriation Law and the Rules and Regulations promulgated thereunder. Failure to comply with these provisions may result in civil penalties pursuant to K.S.A. 82a-737, as amended, and/or the suspension or revocation and dismissal of the water or appropriation right or any other enforcement actions authorized by law. FOR OFFICE USE ONLY Administrative Appeal and Effective Date of Order APPLICATION APPROVED AND If you are aggrieved by this order, pursuant to K.S.A. 82a-1901, you may request an evidentiary hearing before the Chief Engineer or request administrative review by the Secretary of Agriculture. A request for hearing by the Chief Engineer must be filled within 15 days of service of this Order and a request for administrative review by the Secretary must be filed within 30 SUMMARY ORDER ISSUED By: __ Duly Authorized Designee of the Chief Engineer administrative review by the Secretary must be filed within 30 days pursuant to K.S.A. 77-531. Any request for administrative review must state a basis for review pursuant to K.S.A. 77-527. (Print Name): Division of Water Resources - Kansas Department of Agriculture File any request with Kansas Department of Agriculture, Legal Division, 1320 Research Park Drive, Manhattan, KS 66502. Failure to timely request a hearing or review may preclude review under the Kansas Judicial Review Act. Date of Issuance: State of Kansas SS For Use by Register of Deeds County of __ Acknowledged before me on _____ Signature: ___ Notary Public My commission expires: _____ (Notary Seal)

Page 4


File No.

DWR 1-121 (Revised 04/5/2018)

CHANGE IN POINT OF DIVERSION 23506



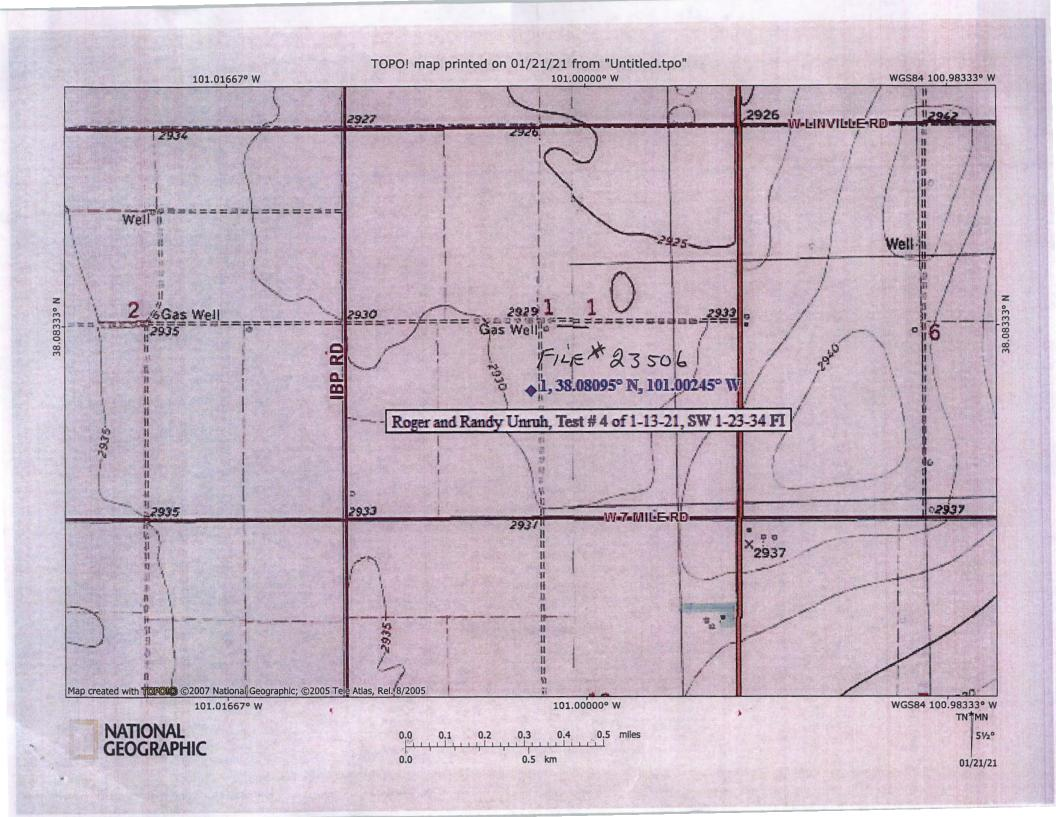
Township 23 South Range 34 West FI County



Created By: AT/GCFO

Kansas Water Wells inc.

Customer N	Name U	neuh 6	Grain Farms Date 1-13-21							
Street Adre	ess 68	RUNRUH 255, C	owaic Da. Test# 4 E. Log NO							
City/State_GARDEN City Ks. 67846 Driller Norman Shelden										
County F	nney	Quarter 51	W Section 1 Township 23 Range 34							
			N.38.080950 Long. W Tol. 002452							
Static Water	er Level_2	08 Pro	oposed Well Depth 340 Rig#874-1							
		Footage	Hole Diameter 5							
From	Pay	То	Description Of Strata							
0 30 137 155 184 223 383 302 330 333	8.0° 19°	2 30 137 155 184 283 302 330 333 335	Brown Sandy clay W/Some fine Sand Grey clays / Brown Sandy clays Sand fine to med. Coarse / Some clay Brown Sandy Clay Sand fine to med Coarse Sand fine to med Coarse Cemented fine Sand w/ Some clay Sand fine to med. Coarse w/white # tan Smallgrave! Soap Stone Shale							
Signature_	nent_ Anny o Posa	Casing 5 1 9 6 5 1 3506	Bags Of Hole Plug 2 Polymer 0 Size Feet Of Perf. From To License # 874 He for N well in Sw/4							



Garden City Field Office 2508 Johns Street Garden City, KS 67846-2804



Phone: 620-276-2901 Fax: 620-276-9315 www.agriculture.ks.gov

Mike Beam, Interim Secretary

Laura Kelly, Governor

January 27, 2021

6 R FARMS LLC PO BOX 1006 HOLCOMB, KS 67851

RE: Water Right, File No. 23506

Dear Sir and Madam:

This is to advise you that Roger & Randall Unruh have filed an application for approval of the Chief Engineer, Division of Water Resources, Kansas Department of Agriculture, to point of diversion under the above referenced application. An irrigation well is proposed to be relocated.

You can find the complete application posted by water right file number as referenced above at www.agriculture.ks.gov/divisions-programs/dwr/water-appropriation/notices

You are notified on this proposed point of diversion (well) so that you may furnish this office with any comments or other information you may want to submit. Such comments or other information must be received in this office within 15 days from the date of this letter.

Should you have any questions, please feel free to call this office. If you would prefer, an appointment could be arranged for additional assistance. Please refer to the file number when you contact us if you wish to discuss a specific file.

Sincerely,

Michael A. Meyer Water Commissioner

MAM

Pc:

Groundwater Management District No. 3

Garden City Field Office 2508 Johns Street Garden City, KS 67846-2804



Phone: 620-276-2901 Fax: 620-276-9315 www.agriculture.ks.gov

Mike Beam, Interim Secretary

Laura Kelly, Governor

January 27, 2021

NORMA J NICHOLS 8625 N BIG LOWE RD HOLCOMB KS 67851

RE: Water Right, File No. 23506

Dear Madam:

This is to advise you that Roger & Randall Unruh have filed an application for approval of the Chief Engineer, Division of Water Resources, Kansas Department of Agriculture, to point of diversion under the above referenced application. An irrigation well is proposed to be relocated.

You can find the complete application posted by water right file number as referenced above at www.agriculture.ks.gov/divisions-programs/dwr/water-appropriation/notices

You are notified on this proposed point of diversion (well) so that you may furnish this office with any comments or other information you may want to submit. Such comments or other information must be received in this office within 15 days from the date of this letter.

Should you have any questions, please feel free to call this office. If you would prefer, an appointment could be arranged for additional assistance. Please refer to the file number when you contact us if you wish to discuss a specific file.

Sincerely,

Michael A. Meyer
Water Commissioner

MAM

Pc:

Groundwater Management District No. 3

Garden City Field Office 2508 Johns Street Garden City, KS 67846-2804



Phone: 620-276-2901 Fax: 620-276-9315 www.agriculture.ks.gov

Mike Beam, Interim Secretary

Laura Kelly, Governor

January 27, 2021

JEFF & JULIE ROTH 9045 N BIG LOWE RD HOLCOMB KS 67851

RE:

Water Right, File No. 23506

Dear Sir and Madam:

This is to advise you that Roger & Randall Unruh have filed an application for approval of the Chief Engineer, Division of Water Resources, Kansas Department of Agriculture, to point of diversion under the above referenced application. An irrigation well is proposed to be relocated.

You can find the complete application posted by water right file number as referenced above at www.agriculture.ks.gov/divisions-programs/dwr/water-appropriation/notices

You are notified on this proposed point of diversion (well) so that you may furnish this office with any comments or other information you may want to submit. Such comments or other information must be received in this office within 15 days from the date of this letter.

Should you have any questions, please feel free to call this office. If you would prefer, an appointment could be arranged for additional assistance. Please refer to the file number when you contact us if you wish to discuss a specific file.

Sincerely,

Water Commissioner

MAM

Pc:

Groundwater Management District No. 3