Kansas Department of Agriculture Division of Water Resources CHANGE: P/U WORKSHEET & ORDER BETTER DESCB PD

Document Signature L	PL			
1. File Number: 26351	2. Status Change D 5/12/2021	ate: 3. Change Num:	4. Field Office: 04	5. GMD: 03
6. Status: 🛛 Approved	Denied by DWR/GMD	Dismiss by Reque	st/Failure to Return	7. Filing Date of Change: 1/4/2021
8a. Applicant(s) New to system □	Person ID 3178 Add Seq#		ner(s) ystem □	Person ID 61785 Add Seq#
LEWIS AND DEA 2804 RD E KENDALL KS 6	ANNA BONTRAGER 7857	719 UN	ELL AND TERRY NON ST RIA KS 66801	' BONTRAGER
8b. Landowner(s) New to system	Person ID 5274 Add Seq#		er(s) ystem □	Person ID 31786 Add Seq#
R & G LAND LLO RAY SONDERE 1682 S HIGHWA LEOTI KS 67861	GGER Y 25	2804 F	S AND DEANNA B RD E ALL KS 67857	BONTRAGER
8c. Landowner(s) New to system R & J SAND LLC RAY SONDERE 1682 S HIGHWA LEOTI KS 67861	GGER Y 25	New to s DON H 11900 I	ner(s) ystem ⊠ & LUCIENNE R B NE 64 TH ST \RT IOWA 50073	Person ID 67799 Add Seq#
8d. Landowner(s) New to system JARED RIEDL PO BOX 1277 LAKIN KS 67860	Person ID <u>59018</u> Add Seq#	B Bg. WUC New to s NO CH MULTIPI	ANGE	Person ID Add Seq#
	re(s): 🛛 DWR Meter(s) Date to C		N & P Date to	
	N & P Form Wate Wate Date Required:			c Comply:
10. Use Made of Water	From:	То:		
				21 Ву: LI 3/2021 ^{Ву:} oody

File No.	2635 [,]			11	. Cour	nty: KE	Basi	in: AR I	KANSA	S RIVI	ER			Strear	n:							Forma	ation Code:	211	Special Use:
	nts of Dive	ersion														Rate	and Qu	uantity							
T MOD DEL	PDIV																Authori	zed		A	dditiona	l			
ENT		Qua	alifier		S	т	R	ID	'N	۹	N	Comr	nent			Rat gpr		Quantit af	ty	Rat gpr)uantity af	Overlap	PD Files	
SEE sep	parate p	age f	or p	d gps v	well lo	ocations	updat	e								0,				0.					
10. Chara	Data						0					/6	A							م م م					
	age: Rate														Rate				NF	Add	itional Q	uantity			ac/ft
	ation: <u>R</u> ation:														ined wi	th file n	umber/	(5)							
15. 5YR	Allocation	n: <i>P</i>	Alloca	tion Typ	De <u>D4</u>		art Year		_ 51		ount		Amou			Base	Acres		Co	mment	DISCO				
16. Plac T	e of Use						NE!	4			NV	V ¼			SM	11/4			S	E¼		Total	Owner Files	Chg?	Overlap
MOD DEL 2 ENT	4327 PUSE	S	т	R	ID	NE 1⁄4	NW 1⁄4	SW 1⁄4	SE 1⁄4	NE 1⁄4	NW ¼	SW 1⁄4	SE ¼	NE 325	∾ 32,5	sw 32 5	SE	NE 1⁄4	NW 1⁄4	SW ¼	SE 1⁄4				
СНК	34327													32.25	32.25	32.25	32.25					130.0	8F	NO	NONE
СНК	39927	14	22	38W	2													31.25	31.25	31.25	31.25	125.0	8D	NO	NONE
DEL	28637	22	22	38W	1	32.5	32.5	32.5	32.5													130.0	8E	YES	NONE
DEL 6	62144	23	22	38W	3	32.5	32.5	32.5	32.5												32.5	130.0	8B	YES	NONE
СНК 3	4582	23	22	38W	2									40.0	32.5	32.5	32.5	32.5	40.0	32.5		275.0		NO	NONE
ENT 70	0396	23	22	38W						31.25	31.25	31.25	31.25									125.0	8G		NONE
Commer	nts:					i trai Nditic										N		<u> </u>							

File No.	26351	1	11. Cour	ity: KE	Bas	in: AR K	ANSAS F	RIVER	Stream:				Formatio	n Code: 211 Use:
	nts of Dive	ersion								Rate and	Quantity			
T MOD	PDIV									Autho	orized	Addit	ional	
DEL ENT	PDIV	Qualifier	S	Т	R	ID	'N	'W	Comment **	Rate gpm	Quantity af	Rate gpm	Quantity af	Overlap PD Files
СНК *	33369	CE NW SE	14	22	38W	1 *	1976	1406		01		01		NONE
CHK *	24836	NE NW SI	E 14	22	38W	2 *	2574	1386						NONE
CHK *	8189	SE NW SE	14	22	38W	3 *	1499	1392						NONE
MOD *	34459	NE NE SW	14	22	38W	4 *	2582	2883						NONE
MOD *	1840	SE NE SW	14	22	38W	5 *	1901	2814						NONE
MOD *	15991	SE NE SW	14	22	38W	6 *	1518	2857						NONE
MOD *	35201	NC W2 E2 N	W 23	22	38W	1 *	3317	3823						NONE
MOD*	46272	SE NW NW	/ 23	22	38W	2 *	3987	4433						NONE
MOD *	49121	NW SE N	W 23	22	38W	3 *	3885	3938						NONE
MOD *	43753	SE SE NV	V 23	22	38W	4 *	2851	3253						NONE
CHK *	30427	NE SW SV	N 23	22	38W	5 *	785	4135						NONE
MOD *	5207	NW SE SV	N 23	22	38W	6 *	958	3728						NONE
MOD *	30782	SW NE SE	23	22	38W	7 *	1926	1309						NONE
MOD *	48554	SE NW SE	23	22	38W	8 *	1577	1930						NONE
** ALL	MODS	ARE FEET	DISTA	NCES	ONLY	CERT	FICATE	LIMITA	TIONS ON PDS STILL					

KANSAS DEPARTMENT OF AGRICULTURE Division of Water Resources

$\underline{\mathsf{M}} \\ \underline{\mathsf{E}} \\ \underline{\mathsf{M}} \\ \underline{\mathsf{O}} \\ \underline{\mathsf{R}} \\ \underline{\mathsf{A}} \\ \underline{\mathsf{N}} \\ \underline{\mathsf{D}} \\ \underline{\mathsf{U}} \\ \underline{\mathsf{M}} \\ \underline{\mathsf{M}} \\ \underline{\mathsf{M}} \\ \underline{\mathsf{M}} \\ \underline{\mathsf{N}} \\ \underline{\mathsf{D}} \\ \underline{\mathsf{U}} \\ \underline{\mathsf{M}} \\ \underline{\mathsf{M}} \\ \underline{\mathsf{M}} \\ \underline{\mathsf{M}} \\ \underline{\mathsf{N}} \\ \underline{\mathsf{D}} \\ \underline{\mathsf{U}} \\ \underline{\mathsf{M}} \\ \underline{\mathsf{$

TO: Files

DATE: April 29, 2021

FROM: Leslie Ireland

RE: Water Right File No. 26,351

Lewis and Deanna Bontrager, Jared Riedl, Darrell and Terry Bontrager, and Ray Sonderegger, on behalf of R & G Land L.L.C. and R & J Sand, L.L.C., with the place of use owned by Don H. and Lucienne R. Buell, have filed an application for approval to change the authorized place of use under the referenced file, authorized for irrigation use in the Arkansas River Basin.

As indicated in a June 6, 2011 e-mail from Michael Meyer, Water Commissioner of the Garden City Field Office, the referenced water right does not appear abandoned as per K.S.A. 82a-718.

The referenced file number is authorized a total of 963 acre-feet to be diverted at 3,700 gallons per minute from fourteen points of diversion or in the currently authorized 790 acres authorized for irrigation use in Sections 14, 22 and 23, Township 22 South, Range 38 West, Kearny County, Kansas. In 2011 a change in place to authorize the rotation of 650 acres by adding a 130 acre pivot in the Northeast Quarter (NE¼) of Section 22 and 130 acre pivot in the Northeast Quarter (NE¼) of Section 22 and 130 acre pivot in the Northeast Quarter (NE¼) of Section 23, of the aforementioned township and range to authorized a total of 790 acres pursuant to K.A.R. 5-5-11(b)(4) *Rotation of the irrigated land within the authorized place of use.* The water right owners now propose to discontinue the Memorandum of Understanding with Southwest Kansas Groundwater Management District No. 3 to eliminate the rotation and reduce the irrigated acreage to 650 acres. The proposed acres comply with part (b) of K.A.R. 5-5-11 as they are the determined base acres.

The net irrigation requirement for the 50% chance of rainfall in Kearny County is 1.24' at a 85% efficiency yields 660 acres. The authorized 963 acre-feet on the proposed 655 acres results in an irrigation ratio of 1.47 acre-feet/acre. This appears reasonable as per K.A.R. 5-3-19 and 5-3-23.

The referenced file is authorized fourteen points of diversion of which ten of the fourteen points have been inspected and actual locations are available. All appear to comply with part (b) of K.A.R. 5-5-6 and will be updated by the change approval.

The same local source of supply will not change, which has previously determined to be Ogallala Formation (211).

In a letter dated April 15, 2021, Jason L. Norquest, Assistant Manager of Southwest Kansas Groundwater Management District No. 3 recommended that the application be approved at this time. GMD No. 3 believes the change to allow the division is best interest for all parties involved. A discrepancy in the place of use was updated with Mr. Norquest's confirmation the SW ¼ of Section 14 was remaining as authorized.

RE: File No. 26,351

In an e-mail dated April 28, 2021, Michael Meyer, Water Commissioner, Garden City Field Office, indicated that he has no objection to the approval of the referenced application.

Water flow meters are required. Check valves are required if chemigating.

Based on the above discussion, that the changes are reasonable, that impairment to existing water rights is unlikely and that no change in the local source of supply will occur, it is recommended that the referenced application be approved.

Restie Ireland

Leslie Ireland Environmental Scientist

From: Sent: To: Subject: Meyer, Mike [KDA] Wed 4/28/2021 10:43 AM Ireland, Leslie [KDA] RE: Review and Recommendation for Change in PU & PD update File No. 26351 Bontranger

approve thank you

Mike

From: Ireland, Leslie [KDA] <Leslie.Ireland@ks.gov>
Sent: Wednesday, April 28, 2021 10:00 AM
To: Meyer, Mike [KDA] <Mike.Meyer@ks.gov>
Subject: Review and Recommendation for Change in PU & PD update File No. 26351 Bontranger

Mike,

Please let me know if you could recommend this change to stop the rotation add 10 acres to the base and update the PD locations per the compliance investions.

As always comments and concerns are welcome.

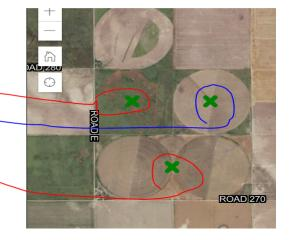
Leslie Ireland Environmental Scientist Change Application Unit Division of Water Resources



List

Parcels matching undefined

Results	
<u>)47056230000002000</u>)0000 COUNTY ROAD, LAKIN, KS 67860	BUELL, DON H & LUCIENNE
<u>)470562300000001000</u>)0000 COUNTY ROAD, LAKIN, KS 67860	R & G LAND LLC
<u>)47056230000003000</u>)0000 COUNTY ROAD, LAKIN, KS 67860	R & J SAND LLC

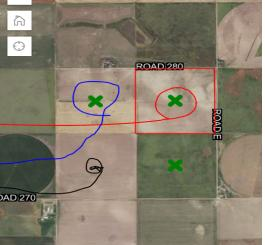




Parcels matching undefined

Results

047055220000003000 00000 COUNTY ROAD, LAKIN, KS 67860	BARNHARDT, ROGER G & STACEY R
047055220000001000 00000 COUNTY ROAD, LAKIN, KS 67860	BONTRAGER, DARRELL WAYNE & TERRY
047055220000002000 00000 COUNTY ROAD, LAKIN, KS 67860	BUELL, LUCIENNE RAE & DON HUBERT
047055220000004000 00000 COUNTY ROAD, LAKIN, KS 67860	SHANKLE, ANNETTE MARIE

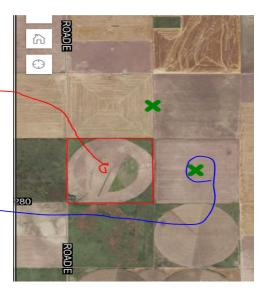


14-22-38~

Parcels matching undefined

Results

0470561400000002000 00000 COUNTY ROAD, LAKIN, KS 67860	BONTRAGER, DEANNA & LEWIS
047PPM043 611 N HWY 25 #18, Lakin, KS 67860	DAY, JOHN W & WILMA TRST
<u>0470561400000001000</u> 00000 COUNTY ROAD, LAKIN, KS 67860	FOTOPOULOS FAMILY TRUST
047056140000003000 00000 COUNTY ROAD, LAKIN, KS 67860	RIEDL, JARED



From:	Jason Norquest
Sent:	Thu 4/29/2021 7:21 AM
То:	Ireland, Leslie [KDA]
Subject:	RE: File No. 26351 PU Question

EXTERNAL: This email originated from outside of the organization. Do not click any links or open any attachments unless you trust the sender and know the content is safe.

I think you are correct. Looking back at my material, I think that part came from the reversion acres listed in the approval for the MOU back in 2011. Which is a little different that WRIS shows the higher acres at 130 but the reversion acres are lower at 125. I didn't think they did anything with that quarter when the MOU was first implemented.

Jason Norquest

Assistant Manager, GMD3 Cell: 620-271-1289 Office: 620-275-7147 www.gmd3.org

From: Ireland, Leslie [KDA] <Leslie.Ireland@ks.gov> Sent: Wednesday, April 28, 2021 6:05 PM To: Jason Norquest <norquest@gmd3.org> Subject: File No. 26351 PU Question

Jason,

Emailing you this question as I think your in contact with the Bontragers...??

Looking at the change it looks like the PU in the SW of 14 is wrong on the change.. WRIS has 130 acres and division has 130 acres.. so think the change app lists the acreage wrong.. just want to double check they are not switching out a pivot that maybe newer but is smaller?.. and maybe the division is wrong???

I updated the change as it was two sources of 130 to the 125.... but have attached the division & WRIS snippet just in case it is really changing to 125 acres.

5. It is proposed that the place of use be changed to:

Owner of Land — NAME: Jared Riedl

ADDRESS: 1552 Road M, Lakin, KS 67860

			NE	=1/4			NV	V1/4			SV	V1/4			_
Twp.	Range	NE ¹ /4	NW1/4	SW1/4	SE¼	NE ¹ ⁄ ₄	NW1/4	SW1/4	SE1/4	NE ¹ /4	NW1/4	SW1/4	SE¼	NE¼	N
22s	38w								-					31.25	31
	_	-						224 A.	16.0						
				Twp. Range NE¼ NW¼		Twp. Range NE¼ NW¼ SW¼ SE¼	Twp. Range NE¼ NW¼ SW¼ SE¼ NE¼	Twp. Range NE¼ NW¼ SW¼ SE¼ NE¼ NW¼	Twp. Range NE¼ NW¼ SW¼ SE¼ NE¼ NW¼ SW¼	Twp. Range NE¼ NW¼ SW¼ SE¼ NE¼ NW¼ SW¼ SE¼	Twp. Range NE¼ NW¼ SW¼ SE¼ NE¼ NW¼ SW¼ SE¼ NE¼	Twp. Range NE¼ NW¼ SW¼ SE¼ NE¼ NW¼ SW¼ SE¼ NW¼	Twp. Range NE¼ NW¼ SE¼ NE¼ NW¼ SW¼ SE¼ NW¼ SW¼ SE¼ NW¼ SW¼ SE¼ NE¼ SW¼ SE¼ NE¼ SW¼ SW¼<	Twp. Range NE¼ NW¼ SE¼ NE¼ NW¼ SW¼ SE¼ NW¼ SW¼ SE¼ NE¼ SW¼ SE¼ NE¼ SW¼ SE¼ NE¼ NW¼ SW¼ SE¼ NE¼ SW¼ SE¼ NE¼ SW¼ SE¼ SE¼ SW¼ SE¼ SE¼ SW¼ SE¼ SE¼ SU¼ SU¼ SE¼ SU¼ SU¼<	Twp. Range NE¼ NW¼ SE¼ NE¼ NW¼ SW¼ SE¼ NE¼ NW¼ SE¼ NE¼ NW¼ SE¼ NE¼ NW¼ SE¼ NE¼ NW¼ SW¼ SE¼ NE¼ NW¼ SW¼ SE¼ NE¼ NW¼ SW¼ SE¼ NE¼ NE¼ NW¼ SW¼ SE¼ NE¼ NE¼ NW¼ SW¼ SE¼ NE¼ NE¼ NW¼ SW¼ SE¼ NE¼

List any other water rights that cover this place of use.

Owner of Land — NAME: Lewis & Deanna Bontrager

ADDRESS: 2804 RD E, Kendall, KS 67857

E¼ NW¼ SW¼ SE¼ NE¼
.25 31.25 31.25 31.25
2.25 32.25 32.25 32.25
_

List any other water rights that cover this place of use.

to match the existing pivot as authorized a agreement 4/28/2021 LI/DWR

DIVISON PAGEI.

5. The currently authorized place of use is:

or Office Use Only:		atem.		NE	Ξ1/4	an(er	uder	NV	V1/4	niter (1105	SV	V1/4	1 60	1012	
23 22s 38w 31.25 31.25 31.25 31.25 31.25 32.5 32.5 32.5 32.5 40.0 Image: Source G/S County Image: Source G	Sec. Twp.	Range	NE ¹ / ₄	NW1/4	SW1/4	SE1/4	NE1/4	NW1/4	SW1/4	SE1/4	NE ¹ / ₄	NW1/4	SW1/4	SE1/4	NE1/4	NW
Image: Source G/S County	14 22s	38w	niotr					1000		10.00	32.5	32.5	32.5	32.5	31.25	31.2
WR 1-674 (Revised 11/15/2012)	23 22s	38w		Vitos	bu		31.25	31.25	31.25	31.25	40.0	32.5	32.5	32.5	32.5	40.0
WR 1-674 (Revised 11/15/2012)	attroit ac et	DUR VIG	o sup	10 00	1.564	hots	3,211	201 761	30. 65	t of t	ele let	2400	1.00	Isco!	000	19
WR 1-674 (Revised 11/15/2012)	Baronnar	The La			Just 1									1	150,	
WR 1-674 (Revised 11/15/2012)										_		-		-		
VR 1-674 (Revised 11/15/2012)		-														
					Fee	s <u>3</u>	So	ource (TR #	g/s c #	County		Receiț	ot Date	E 1 · 2	8y	_ 0
	WR 1-674 (Re	vised 11, 722,	/15/201 R38	12) W, 1	ID 1	(In							ot Date	E	By	_ c
2804 RD E KENDALL, KS 67857	WR 1-674 (Re tion: 14, ER: LEU ress: 280	vised 11, , T22, VIS & 04 RD	/15/201 R381 DEAN E	W, J NA BO	ID 1 DNTRA	(In							ot Date		8y	_ c
2804 RD E KENDALL, KS 67857 tal acres authorized = 130.00 Acres NE NW SW	WR 1-674 (Re tion: 14, ER: LEW ress: 280 KE	vised 11 T22, VIS & 04 RD VDALL, autho	/15/201 R381 DEAN E KS	W, J NA BC	ID 1 ONTRA	(In: GER	terna	 1 PU	SE_II				ot Date	E		_ c

Environmental Scientist Change Application Unit Division of Water Resources





KANSAS DEPARTMENT OF AGRICULTURE Mike Beam, Secretary of Agriculture DIVISION OF WATER RESOURCES Earl D. Lewis Jr., Chief Engineer

APPROVAL OF APPLICATION FOR CHANGE IN PLACE OF USE AND ORDER BETTER DESCRIBING THE AUTHORIZED POINTS OF DIVERSION WATER RIGHT FILE NO. 26,351

The Chief Engineer, Division of Water Resources, Kansas Department of Agriculture, after due consideration of the written application of Lewis and Deanna Bontrager, 2804 Road E, Kendall, Kansas, 67857, Jared Riedl, PO Box 1277, Lakin, Kansas, 67860-1277, Darrell and Terry Bontrager, 719 Union, Emporia, Kansas, 66801, and Ray Sonderegger, on behalf of R and G Land L.L.C., and R and J Sand L.L.C., 1682 South Highway 25, Leoti, Kansas, 67861, and Don H. and Lucienne Buell, 11900 NE 64th Street, Elkhart, Iowa 50073 received in this office on January 4, 2021, for approval of a change in the location of the place of use under the certificate of appropriation issued pursuant to the permit to appropriate water for beneficial use, as modified and amended by the Order of the Chief Engineer dated June 23, 2011, approving the application to change the place of use, finds that the change is reasonable and will not impair existing rights, and that the application should be and is hereby approved.

This order effectively removes the additional limitation which established the rotation on the authorized acres as set forth by the Approval of the Change in Place of Use dated June 23, 2011.

The effective date of the change shall be the date this order is executed by the Chief Engineer, after which the authorized location of the place of use shall be:

		NE	Ξ1/4			NV	V1/4			sv	V1/4			SE	=1/4		er af e
Sec. Twp. Range	NE¼	NW1/4	SW1⁄4	SE¼	NE¼	NW1/4	SW1/4	SE1⁄4	NE¼	NW1/4	SW1/4	SE¼	NE¼	NW1⁄4	SW1/4	SE¼	TOTAL
14 22S 38W									32.5	32.5	32.5	32.5	31.25	31.25	31.25	31.25	255
23 22S 38W					31.25	31.25	31.25	31.25	40.0	32.5	32.5	32.5	32.5	40.0	32.5	32.5	400

a total of 655 acres in Township 22 South, Range 38 West, Kearny County, Kansas, and the location of the authorized points of diversion are more accurately described as being:

one (1) well located near the center of the East side of the Northwest Quarter of the Southeast Quarter (NW¹/₄ SE¹/₄) of Section 14, more particularly described as being near a point 1,976 feet. North and 1,406 feet West of the Southeast corner of said section,

one (1) well located in the Northeast Quarter of the Northwest Quarter of the Southeast Quarter (NE¹/₄ NW¹/₄ SE¹/₄) of Section 14, more particularly described as being near a point 2,574 feet North and 1,386 feet West of the Southeast corner of said section,

one (1) well located in the Southeast Quarter of the Northwest Quarter of the Southeast Quarter (SE¹/₄ NW¹/₄ SE¹/₄) of Section 14, more particularly described as being near a point 1,499 feet North and 1,392 feet West of the Southeast corner of said section,

one (1) well located in the Northeast Quarter of the Northeast Quarter of the Southwest Quarter (NE¹/₄ NE¹/₄ SW¹/₄) of Section 14, more particularly described as being near a point 2,582 feet North and 2,883 feet West of the Southeast corner of said section,

one (1) well located in the Southeast Quarter of the Northeast Quarter of the Southwest Quarter (SE¹/₄ NE¹/₄ SW¹/₄) of Section 14, more particularly described as being near a point 1,901 feet North and 2,814 feet West of the Southeast corner of said section,

one (1) well located in the Southeast Quarter of the Northeast Quarter of the Southwest Quarter (SE¹/₄ NE¹/₄ SW¹/₄) of Section 14, more particularly described as being near a point 1,518 feet North and 2,857 feet West of the Southeast corner of said section,

one (1) well located near the center of the West Half of the East Half of the Northwest Quarter ($W^{1/2}$ E^{1/2} NW^{1/4}) of Section 23, more particularly described as being near a point 3,317 feet North and 3,823 feet West of the Southeast corner of said section,

one (1) well located in the Southeast Quarter of the Northwest Quarter of the Northwest Quarter (SE¹/₄ NW¹/₄ NW¹/₄) of Section 23, more particularly described as being near a point 3,987 feet North and 4,433 feet West of the Southeast corner of said section,

one (1) well located in the Northwest Quarter of the Southeast Quarter of the Northwest Quarter (NW¹/₄ SE¹/₄ NW¹/₄) of Section 23, more particularly described as, being near a point 3,885 feet North and 3,938 feet West of the Southeast corner said section,

one (1) well located in the Southeast Quarter of the Southeast Quarter of the Northwest Quarter (SE¹/₄ SE¹/₄ NW¹/₄) of Section 23, more particularly described being near a point 2,851 feet North and 3,253 feet West of the Southeast corner of said section,

one (1) well located in the Northeast Quarter of the Southwest Quarter of the Southwest Quarter (NE¹/₄ SW¹/₄ SW¹/₄) of Section 23, more particularly described as being near a point 785 feet North and 4,135 feet West of the Southeast corner of said section,

one (1) well located in the Northwest Quarter of the Southeast Quarter of the Southwest Quarter (NW¹/₄ SE¹/₄ SW¹/₄) of Section 23, more particularly described as being near a point 958 feet North and 3,728 feet West of the Southeast corner of said section,

one (1) well located in the Southwest Quarter of the Northeast Quarter of the Southeast Quarter (SW1/4 NE1/4 SE1/4) of Section 23, more particularly described as being near a point 1,926 feet North and 1,309 feet West of the Southeast corner of said section,

one (1) well located in the Southeast Quarter of the Northwest Quarter of the Southeast Quarter (SE¹/₄ NW¹/₄ SE¹/₄) of Section 23, more particularly described as being near a point 1,577 feet North and 1,930 feet West of the Southeast corner of said section,

all in Township 22 South, Range 38 West, Kearny County, Kansas,

located substantially as shown on the topographic map accompanying the application to change the place of use.

All diversion works into which any type of chemical or other foreign substance will be injected into the water pumped from the diversion works shall be equipped with an in-line, automatic, quick-closing check valve capable of preventing pollution of the source of the water supply. The type of valve installed shall meet specifications adopted by the Chief Engineer and shall be maintained in an operating condition satisfactory to the Chief Engineer.

The water right owner shall properly install an acceptable water meter on the diversion works authorized under this water right, prior to the use of water, in strict accordance with the Kansas Administrative Regulations 5-1-4 through 5-1-12 adopted by the Chief Engineer. The water right owner shall notify the Chief Engineer when installation of the water meter has been completed. The water right owner shall maintain the water meter in an operating condition satisfactory to the Chief Engineer, at all times during diversion of water and shall maintain records from which the total quantity of water diverted may be determined. The water right owner shall also report the reading of said water meter and the total quantity of water diverted annually to the Chief Engineer. Such records shall be furnished to the Chief Engineer by March 1 following the end of each calendar year.

In all other respects, the Certificate of Appropriation issued pursuant to Approval of Application, File No. 26,351, for permit to appropriate water for beneficial use, is as stated and set forth in the Certificate of Appropriation dated September 15, 2000, as modified and amended by the aforementioned order.

Ordered this IZ-day of May, 2021, in Manhattan, Riley County, Kansas.

Have P. Letourveau

Lane P. Letourneau, P.G. Water Appropriation Program Manager Division of Water Resources Kansas Department of Agriculture

State of Kansas

SS

County of Riley

The foregoing instrument was acknowledged before me this vZ day of , 2021, by Lane P. Letourneau, P.G., Program Manager, Division of Water Resources, Kansas Department of Agriculture.



1320 Research Park Drive Manhattan, KS 66502 785-564-6700 www. agriculture.ks.gov

Mike Beam, Secretary

Laura Kelly, Governor

900 SW Jackson, Room 456

LEWIS & DEANNA BONTRAGER 2804 RD E KENDALL, KS 67857

May 14, 2021

RE: Water Right, File No. 26,351

Dear Mr. & Mrs. Bontrager:

Enclosed is the Order executed by the Chief Engineer, Division of Water Resources, Kansas Department of Agriculture, approving the application for change under the referenced file. Your attention is directed to the enclosures and to the terms, conditions, and limitations specified in the approval for change. A condition of the approval for is that an acceptable water flowmeter must be installed on the diversion works.

Also enclosed is an Order which divides Water Right, File No. 26,351 into four (4) portions. The portion of the water right retained by Jared Riedl will henceforth be identified as "Water Right, File No. 26,351-D1"; the portion of the water right retained by Lewis & Deanna Bontrager will henceforth be identified as "Water Right, File No. 26,351-D2."; the portion of the water right retained by Don H. & Lucienne R. Buell will henceforth be identified as "Water Right, File No. 26,351-D3."; and the portion of the water right retained by R&J Sand, LLC will henceforth be identified as "Water Right, File No. 26,351-D4." As a matter of information, the owner of the right, or his or her legally designated agent, is held responsible for submitting annual water use reports. Future water use reports will be sent to the respective owner(s) for each portion as described above.

Since these Orders modify the original document referred to above, they should be recorded with the Register of Deeds as other instruments affecting real estate.

If you have any questions, please contact our office at (785) 564-6640, or our staff at the Garden City Field Office, (620) 276-2901. If you wish to discuss a specific file, please have the file number ready so that we may help you more efficiently.

Sincerely,

Kristen Baum

Kristen A. Baum New Application and Change Unit Supervisor Water Appropriation Program

KAB:li Enclosure Garden City Field Office pc: Groundwater Management District No. 3 Darrell & Terry Bontrager Jared Riedl Don H. & Lucienne Buell Ray Sonderegger, R & G Land, LLC & R&J Sand, LLC



Topeka, KS 66612

785-296-3556

RIGHT TO PETITION FOR REVIEW UNDER THE KANSAS JUDICIAL REVIEW ACT

This is a final agency action. If you choose to appeal this decision or any finding part thereof, you must do so by filing a petition for review in the manner prescribed by the Kansas Act for Judicial Review and Civil Enforcement of Agency Actions (KJRA K.S.A. 77-601 et seq.) within 30 days of service of this order. Your appeal must be made with the appropriate district court for the district of Kansas. The Chief Legal Counsel for the Kansas Department of Agriculture, 1320 Research Park Drive, Manhattan, Kansas 66502, is the agency officer who will receive service of a petition for judicial review on behalf of the Kansas Department of Agriculture, Division of Water Resources. If you have questions or would like clarification concerning this order, you may contact the Chief Engineer.

CERTIFICATE OF SERVICE

On this 14 day of May , 2021, I hereby certify that the attached Order, dated 12 May , 2021, was mailed postage prepaid, first class, U.S. mail to the following:

<u>Original to:</u> R & J SAND LLC 1682 S HWY 25 LEOTI, KS 67861-6230

Photocopy to: Garden City Field Office

Groundwater Management District No. 3

JARED RIEDL 1552 ROAD M LAKIN, KS 67860

LEWIS & DEANNA BONTRAGER 2804 RD E KENDALL, KS 67857

DON H & LUCIENNE BUELL 11900 NE 64TH ST ELKHART, IA 50073

Shluther

Page 9 of 10

In all other respects, the Certificate of Appropriation for Beneficial Use of Water, issued pursuant to Water Right, File No. 26,351, dated September 15, 2000, subsequently modified and amended on June 24, 2011 and <u>12</u> May 2021, remains as authorized.

Ordered this day of

, 2021, Manhattan, Riley County, Kansas.

ane P. T

Lane P. Letourneau, P.G. Water Appropriation Program Manager Division of Water Resources Kansas Department of Agriculture

State of Kansas

County of Riley

SS

The foregoing instrument was acknowledged before me this 12 day of 2021, by Lane P. Letourneau, P.G., Water Appropriation Program Manager, Division of Water Resources, Kansas Department of Agriculture.

ASHLEE FREEMAN My Appointment Expires April 21, 2024

Notary Public