## **NOTICE**

This scan only represents the application as filed. The information contained herein meets the requirements of K.A.R. 5-3-1 or K.A.R. 5-5-1, and has been found acceptable for filing in the office of the Chief Engineer. The application should not be considered to be a complete application as per K.A.R. 5-3-1b or K.A.R. 5-5-2a.

## Submit To: CHIEF ENGINEER Division of Water Resources Kansas Department of Agriculture 1320 Research Park Drive Manhattan, Kansas 66502 http://agriculture.ks.gov/dwr

## APPLICATION FOR APPROVAL TO CHANGE THE PLACE OF USE, THE POINT OF DIVERSION OR THE USE MADE OF THE WATER UNDER AN EXISTING WATER RIGHT



Filing Fee Must Accompany the Application

(Please refer to Fee Schedule on signature page of application form.)

Paragraph Nos. 1, 2, 3, 4 & 8 must be completed. Complete all other applicable portions. A topographic map or detailed plat showing the authorized and proposed points(s) of diversion and /or place of use must accompany this application.

	snowing the authorized and proposed points(s) of diversion and for place of use mi	ust accompany this application.
		10/20/2022, 10:33 AM
1.	Application is hereby made for approval of the Chief Engineer to change the  Place of Use  (Check one or more) Point of Diversion  Use Made of Water	Water Resources Received KS Dept Of Agriculture
	File No. <u>17644</u>	
2.	Name of applicant: JOHNSON GROWERS LLC	
	Address: 548 S RD I	
	City, State and Zip: <u>JOHNSON KS 67855</u>	
	Phone Number: (620) 492-4101 E-mail address: carywimmer@y	ahoo.com
	What is your relationship to the water right; ⊠ owner ☐ tenant ☐ agent ☐ other	? If other, please explain
	Name of water use correspondent: SAME AS ABOVE	
	Address:	
	City, State and Zip:	
	Phone Number: () E-mail address:	
3.	The change(s) proposed herein are desired for the following reasons (please be speci ADD IN THE PROPOSED EXPANSION IN THE SE¼ OF SECTION 4.	
	EXPANSION C.U. WILL BE COVERED BY CONVERTING WR 21038 INTO DUAL US	SE.
	The change(s) (was) (will be) completed by	
F.C	or Office Use Only:  O. 4 GMD 3 Meets K.A.R. 5-5-1 (YES NO) Use Source G S County  Ode CPU Fee \$ 200.00 TR # Receipt Date	ST ALB 10/20/22 /

RECEIVED

OCT 1 9 2022

Assisted by: AM / GCFO

-ile	No	17644

4. The presently authorized place of use is:

Owner of Land — NAME: JOHNSON GROWERS LLC

ADDRESS: 548 S RD I JOHNSON KS 67855

				NE	Ξ1∕4		NW¼			SW1/4					TOTAL				
Sec.	Twp.	Range	NE1/4	NW1/4	SW1/4	SE1/4	NE1/4	NE¼ NW¼ SW¼ SE¼ NE¼ NW¼ SV					SW1/4	SE1/4	NE1/4	NW1/4	SW1/4	SE1/4	ACRES
33		40W					FEEDI	FEEDLOT SE, EXCEPT N. 260' AND EXCEPT RAILROAD											
4	29S	40W					FE	FEEDLOT L-1 (NE NE), L-2 (NW NE) & (S2 NE)											
	.,																		

List any other water rights that cover this place of use. <u>17644</u>; <u>31925</u>; <u>36373</u>; <u>36552</u> & <u>36553</u>

Owner of Land — NAME: \_\_\_\_\_

ABDRESS:

				NE	=1/4			NW1/4				SW1/4				SE1/4				
Sec.	Twp.	Range	NE1/4	NW1/4	SW1/4	SE1/4	NE1/4	NW1/4	SWY	SE1/4	NE1/4	NW1/4	SW1/4	SE1/4	NE1/4	NW1/4	SW1/4	SE1/4	TOTAL ACRES	

List any other water rights that cover this place of use.

(If there are more than two landowners, attach additional sheets as necessary.)

5. It is proposed that the place of use be changed to:

Owner of Land — NAME: JOHNSON GROWERS LLC

ADDRESS: 548 S RD I JOHNSON KS 67855

				NE	=1/4			NW1/4				SW1/4				TOTAL			
Sec.	Twp.	Range	NE1/4	NW1/4	SW1/4	SE1/4	NE1/4	NW1/4	SW1/4	SE1/4	NE1/4	NW1/4	SW1/4	SE1/4	NE1/4	NW1/4	SW1/4	SE1/4	ACRES
33	28S	40W					FEED	FEEDLOT SE, EXCEPT N. 260' AND EXCEPT RAILROAD											
4	29S	40W					FEEC	LOT L	-1 (NE	NE), L-	2 (NW I	VE), (S	2 NE) 8	(SE)					

List any other water rights that cover this place of use. 17644; 21038; 31925; 36373; 36552 & 36553

Owner of Land — NAME: \_\_\_\_\_

ADDRESS:

			NE1/4			NW1/4			SW¼				SE1/4				TOTAL		
Sec.	Twp.	Range	NE1/4	NW1/4	SW1/4	SE1/4	NE½	NWY	SW1/4	SE1/4	NE1/4	NW1/4	SW1/4	SE1/4	NE1/4	NW1/4	SW1/4	SE1/4	ACRES

List any other water rights that cover this place of use.

		File No. 17644
3	The presently authorized point(s) of diversion (is) (are) ONE WE	III · PUMP· MOTOR
٥.	The presently dutionized point(e) of diversion (is) (are) ONE WE	(Provide description and number of points)
7.	The proposed point(s) of diversion (is) (are) ONE WELL; PUMP	: MOTOR .
		(Provide description and number of points)
	List all presently authorized point(s) of diversion:	
В.	Presently authorized point of diversion:	
	One in the NE Quarter of the NI	Quarter of the <u>SE</u> Quarter
	of Section, Township28	South, Range(W),
	in <u>STANTON</u> County, Kansas, <u>2537</u> feet N	North 235 feet West of Southeast corner of section.
	Authorized Rate 230 GPM Authorized Quantity 82.3	MGY
	(DWR use only: Computer ID No. 12 GPS	feet North feet West)
	☐ This point will not be changed ☐ This point will be cha	anged as follows:
	Proposed point of diversion: (Complete only if change is re	quested)
	One in the Quarter of the	-
	of Section, Township	
	in County, Kansas, feet N	
	Proposed Rate Proposed Quantity	
	This point is: Additional Well Geo Center List other wa	
ı	The point of Entroller Wa	tor rigino that will doe the point
). [	Presently authorized point of diversion:	
	One in the Quarter of the	Quarter of the Quarter
	of Section, Township	
	in County, Kansas, feet N	
	Authorized Rate Authorized Quantity	
	(DWR use only: Computer ID No GPS	
	☐ This point will not be changed ☐ This point will be cha	anged as follows:
	Proposed point of diversion: (Complete only if change is re-	quested)
	One in the Quarter of the	
	of Section, Township	South, Range(E/W),
	in County, Kansas, feet N	Jorth feet West of Southeast corner of section
	Proposed Rate Proposed Quantity	
	This point is: Additional Well Geo Center List other wa	
·	The point of Entertain Test of Section Entertain	to rigino that this doc the point
0.	Presently authorized point of diversion:	
	One in the Quarter of the	Quarter of the Quarter
	of Section, Township	
	in County, Kansas, feet N	lorthfeet West of Southeast corner of section.
	Authorized Rate Authorized Quantity	
	(DWR use only: Computer ID No GPS	
	☐ This point will not be changed ☐ This point will be cha	
	Proposed point of diversion: (Complete only if change is re-	(hastad)

11. Describe the current condition of and future plans for any point(s) of diversion which will no longer be used. \_

of Section \_\_\_\_\_, Township \_\_\_\_\_ South, Range \_\_\_\_\_

One in the \_\_\_\_\_ Quarter of the \_\_\_\_ Quarter of the \_\_\_\_

This point is: Additional Well Geo Center List other water rights that will use this point

Proposed Rate \_\_\_\_\_ Proposed Quantity \_\_

County, Kansas, \_\_\_\_\_ feet North \_\_\_\_\_ feet West of Southeast corner of section.

Quarter

(E/W),

13. If changing the place of use and/or use made of water, describe how the consumptive use will not be increased.  ADDITIONAL CONSUMPTIVE USE WILL BE COVERED BY THE CONVERSION OF WR 21038 INTO A DUAL  USE IRR / STK PERMIT  (Please show any calculations here.)  14. It is requested that the maximum annual quantity of water be reduced to N/A (acre-feet or million gallons)  15. It is requested that the maximum rate of diversion of water be reduced to N/A gallons per minute (c.f.s.)  16. The application must include either a topographic map or detailed plat. A U.S. Geological Survey Topographic Map, scale 1:24,000, is available through the Kansas Geological Survey, 1930 Constant Avenue, University of Kansas, Lawrence Kansas 66047-3726 (www.usgs.gov). The map should show the location of the presently authorized point(s) of diversion Distances North and West of the Southeast corner of the section must be shown. The presently authorized place of use should also be shown. Identify the center of the section, the section lines and the section corners and show the appropriate section, township, and range numbers on the map. In addition the following information must also be shown on the map.  a. If a change in the location of the point(s) of diversion. Distances North and West of the Southeast corner of the section must be shown. Please be certain that the information shown on the map agrees with the information shown in Paragraph Nos. 9, 10 and 11 of the application.  2) If the source of supply is groundwater, please show the location of existing water wells of any kind, including domestic wells, within ½ mile of the proposed well or wells. Identify each well as to its use and furnish name and mailing address of the property owner or owners. If there are no wells within ½ mile, please indicate so on the map	12.			sently authorized use of water is for <u>STOCKWATERING</u> purposes.  posed that the use be changed to <u>STOCKWATERING</u> purposes.
<ul> <li>14. It is requested that the maximum annual quantity of water be reduced to N/A</li></ul>	13.	If c	hanç <u>DITI</u>	ing the place of use and/or use made of water, describe how the consumptive use will not be increased.  ONAL CONSUMPTIVE USE WILL BE COVERED BY THE CONVERSION OF WR 21038 INTO A DUAL
<ul> <li>14. It is requested that the maximum annual quantity of water be reduced to N/A</li></ul>		7 <u>DI</u> 6	2260	how any calculations here \
<ul> <li>16. The application must include either a topographic map or detailed plat. A U.S. Geological Survey Topographic Map, scale 1:24,000, is available through the Kansas Geological Survey, 1930 Constant Avenue, University of Kansas, Lawrence Kansas 66047-3726 (www.usgs.gov). The map should show the location of the presently authorized place of use shores North and West of the Southeast corner of the section must be shown. The presently authorized place of use should also be shown. Identify the center of the section, the section lines and the section corners and show the appropriate section, township, and range numbers on the map. In addition the following information must also be shown on the map.</li> <li>a. If a change in the location of the point(s) of diversion is proposed, show:</li> <li>1) The location of the proposed point(s) of diversion. Distances North and West of the Southeast corner of the section must be shown. Please be certain that the information shown on the map agrees with the information shown in Paragraph Nos. 9, 10 and 11 of the application.</li> <li>2) If the source of supply is groundwater, please show the location of existing water wells of any kind, including domestic wells, within ½ mile of the proposed well or wells. Identify each well as to its use and furnish name and mailing address of the property owner or owners. If there are no wells within ½ mile, please indicate so on the map.</li> <li>3) If the source of supply is surface water, the names and mailing addresses of all landowner(s) ½ mile downstream and ½ mile upstream from your property lines must be shown.</li> <li>b. If a change in the place of use is desired, show the proposed place of use by crosshatching on the map. Please be certain that the information shown on the map agrees with the information shown in Paragraph No. 5 of the application.</li> <li>17. Attach documentation to show the change(s) proposed herein will not impair existing water rights and regulations for which you request a waiver. State the reason wh</li></ul>	14.	100		
<ol> <li>1:24,000, is available through the Kansas Geological Survey, 1930 Constant Avenue, University of Kansas, Lawrence Kansas 66047-3726 (www.usgs.gov). The map should show the location of the presently authorized point(s) of diversion Distances North and West of the Southeast corner of the section must be shown. The presently authorized place of use should also be shown. Identify the center of the section, the section lines and the section corners and show the appropriate section, township, and range numbers on the map. In addition the following information must also be shown on the map.</li> <li>a. If a change in the location of the point(s) of diversion is proposed, show:</li> <li>1) The location of the proposed point(s) of diversion. Distances North and West of the Southeast corner of the section must be shown. Please be certain that the information shown on the map agrees with the information shown in Paragraph Nos. 9, 10 and 11 of the application.</li> <li>2) If the source of supply is groundwater, please show the location of existing water wells of any kind, including domestic wells, within ½ mile of the proposed well or wells. Identify each well as to its use and furnish name and mailling address of the property owner or owners. If there are no wells within ½ mile, please indicate so on the map.</li> <li>3) If the source of supply is surface water, the names and mailing addresses of all landowner(s) ½ mile downstream and ½ mile upstream from your property lines must be shown.</li> <li>b. If a change in the place of use is desired, show the proposed place of use by crosshatching on the map. Please be certain that the information shown on the map agrees with the information shown in Paragraph No. 5 of the application.</li> <li>17. Attach documentation to show the change(s) proposed herein will not impair existing water rights and relates to the same local source of supply as to which the water right relates. This information may include statements, plats, geology reports we</li></ol>	15.	It is	s req	uested that the maximum rate of diversion of water be reduced to N / A gallons per minute ( c.f.s.).
<ol> <li>The location of the proposed point(s) of diversion. Distances North and West of the Southeast corner of the section must be shown. Please be certain that the information shown on the map agrees with the information shown in Paragraph Nos. 9, 10 and 11 of the application.</li> <li>If the source of supply is groundwater, please show the location of existing water wells of any kind, including domestic wells, within ½ mile of the proposed well or wells. Identify each well as to its use and furnish name and mailing address of the property owner or owners. If there are no wells within ½ mile, please indicate so on the map</li> <li>If the source of supply is surface water, the names and mailing addresses of all landowner(s) ½ mile downstream and ½ mile upstream from your property lines must be shown.</li> <li>If a change in the place of use is desired, show the proposed place of use by crosshatching on the map. Please be certain that the information shown on the map agrees with the information shown in Paragraph No. 5 of the application.</li> <li>Attach documentation to show the change(s) proposed herein will not impair existing water rights and relates to the same local source of supply as to which the water right relates. This information may include statements, plats, geology reports well logs, test hole logs, and other information as necessary information to show the above. Additional comments may be made below.</li> <li>NO CHANGE IN SOURCE OF SUPPLY</li> </ol>	16.	1:2 Kar Dis	4,00 nsas tand ould	0, is available through the Kansas Geological Survey, 1930 Constant Avenue, University of Kansas, Lawrence, 66047-3726 ( <a href="www.usgs.gov">www.usgs.gov</a> ). The map should show the location of the presently authorized point(s) of diversion. es North and West of the Southeast corner of the section must be shown. The presently authorized place of use also be shown. Identify the center of the section, the section lines and the section corners and show the appropriate
must be shown. Please be certain that the information shown on the map agrees with the information shown in Paragraph Nos. 9, 10 and 11 of the application.  2) If the source of supply is groundwater, please show the location of existing water wells of any kind, including domestic wells, within ½ mile of the proposed well or wells. Identify each well as to its use and furnish name and mailing address of the property owner or owners. If there are no wells within ½ mile, please indicate so on the map  3) If the source of supply is surface water, the names and mailing addresses of all landowner(s) ½ mile downstream and ½ mile upstream from your property lines must be shown.  b. If a change in the place of use is desired, show the proposed place of use by crosshatching on the map. Please be certain that the information shown on the map agrees with the information shown in Paragraph No. 5 of the application.  17. Attach documentation to show the change(s) proposed herein will not impair existing water rights and relates to the same local source of supply as to which the water right relates. This information may include statements, plats, geology reports well logs, test hole logs, and other information as necessary information to show the above. Additional comments may be made below.  NO CHANGE IN SOURCE OF SUPPLY  18. If the proposed change(s) does not meet all applicable rules and regulations of the Kansas Water Appropriation Act, please identify the rules and regulations for which you request a waiver. State the reason why a waiver is needed and why the request should be granted. Attach documentation showing that granting the request will not impair existing water rights and will not prejudicially and unreasonably affect the public interest.  N / A		a.	If a	change in the location of the point(s) of diversion is proposed, show:
domestic wells, within ½ mile of the proposed well or wells. Identify each well as to its use and furnish name and mailing address of the property owner or owners. If there are no wells within ½ mile, please indicate so on the map 3) If the source of supply is surface water, the names and mailing addresses of all landowner(s) ½ mile downstream and ½ mile upstream from your property lines must be shown.  b. If a change in the place of use is desired, show the proposed place of use by crosshatching on the map. Please be certain that the information shown on the map agrees with the information shown in Paragraph No. 5 of the application.  17. Attach documentation to show the change(s) proposed herein will not impair existing water rights and relates to the same local source of supply as to which the water right relates. This information may include statements, plats, geology reports well logs, test hole logs, and other information as necessary information to show the above. Additional comments may be made below.  NO CHANGE IN SOURCE OF SUPPLY  18. If the proposed change(s) does not meet all applicable rules and regulations of the Kansas Water Appropriation Act, please identify the rules and regulations for which you request a waiver. State the reason why a waiver is needed and why the request should be granted. Attach documentation showing that granting the request will not impair existing water rights and will not prejudicially and unreasonably affect the public interest.  N / A			1)	must be shown. Please be certain that the information shown on the map agrees with the information shown in
<ul> <li>and ½ mile upstream from your property lines must be shown.</li> <li>b. If a change in the place of use is desired, show the proposed place of use by crosshatching on the map. Please be certain that the information shown on the map agrees with the information shown in Paragraph No. 5 of the application.</li> <li>17. Attach documentation to show the change(s) proposed herein will not impair existing water rights and relates to the same local source of supply as to which the water right relates. This information may include statements, plats, geology reports well logs, test hole logs, and other information as necessary information to show the above. Additional comments may be made below.</li> <li>NO CHANGE IN SOURCE OF SUPPLY</li> <li>18. If the proposed change(s) does not meet all applicable rules and regulations of the Kansas Water Appropriation Act, please identify the rules and regulations for which you request a waiver. State the reason why a waiver is needed and why the request should be granted. Attach documentation showing that granting the request will not impair existing water rights and will not prejudicially and unreasonably affect the public interest.</li> <li>N / A</li> </ul>			2)	If the source of supply is groundwater, please show the location of existing water wells of any kind, including domestic wells, within $\frac{1}{2}$ mile of the proposed well or wells. Identify each well as to its use and furnish name and mailing address of the property owner or owners. If there are no wells within $\frac{1}{2}$ mile, please indicate so on the map.
certain that the information shown on the map agrees with the information shown in Paragraph No. 5 of the application.  17. Attach documentation to show the change(s) proposed herein will not impair existing water rights and relates to the same local source of supply as to which the water right relates. This information may include statements, plats, geology reports well logs, test hole logs, and other information as necessary information to show the above. Additional comments may be made below.  NO CHANGE IN SOURCE OF SUPPLY  18. If the proposed change(s) does not meet all applicable rules and regulations of the Kansas Water Appropriation Act, please identify the rules and regulations for which you request a waiver. State the reason why a waiver is needed and why the request should be granted. Attach documentation showing that granting the request will not impair existing water rights and will not prejudicially and unreasonably affect the public interest.  N / A			3)	If the source of supply is surface water, the names and mailing addresses of all landowner(s) $\frac{1}{2}$ mile downstream and $\frac{1}{2}$ mile upstream from your property lines must be shown.
local source of supply as to which the water right relates. This information may include statements, plats, geology reports well logs, test hole logs, and other information as necessary information to show the above. Additional comments may be made below.  NO CHANGE IN SOURCE OF SUPPLY  18. If the proposed change(s) does not meet all applicable rules and regulations of the Kansas Water Appropriation Act, please identify the rules and regulations for which you request a waiver. State the reason why a waiver is needed and why the request should be granted. Attach documentation showing that granting the request will not impair existing water rights and will not prejudicially and unreasonably affect the public interest.  N / A		b.		
18. If the proposed change(s) does not meet all applicable rules and regulations of the Kansas Water Appropriation Act, please identify the rules and regulations for which you request a waiver. State the reason why a waiver is needed and why the request should be granted. Attach documentation showing that granting the request will not impair existing water rights and will not prejudicially and unreasonably affect the public interest.  N / A	17.	loc: wel	al so Il log	urce of supply as to which the water right relates. This information may include statements, plats, geology reports, s, test hole logs, and other information as necessary information to show the above. Additional comments may be
identify the rules and regulations for which you request a waiver. State the reason why a waiver is needed and why the request should be granted. Attach documentation showing that granting the request will not impair existing water rights and will not prejudicially and unreasonably affect the public interest.  N / A		NO	CH.	ANGE IN SOURCE OF SUPPLY
identify the rules and regulations for which you request a waiver. State the reason why a waiver is needed and why the request should be granted. Attach documentation showing that granting the request will not impair existing water rights and will not prejudicially and unreasonably affect the public interest.  N / A				
	18.	ide req	ntify uest	the rules and regulations for which you request a waiver. State the reason why a waiver is needed and why the should be granted. Attach documentation showing that granting the request will not impair existing water rights and
		<u>N /</u>	Α	
		_		

File No. <u>17644</u>

File	No.	17644	
110	110.	11077	

Any use of water that is not as authorized by the water right or permit to authorize water <u>before</u> the chief engineer approves this application is a violation of the Kansas Water Appropriation Act for which criminal or civil penalties may be assessed. Such violation is a class C misdemeanor, punishable by a fine not to exceed \$500 and/or a term of confinement not to exceed one month in the county jail. K.S.A. 82a-728(b). Civil penalties shall be not less than \$100 nor more than \$1,000 per violation. In the case of a continuing violation, each day such violation continues may be deemed a separate violation. In addition to these penalties the water right may be modified or suspended. K.S.A. 82a-737, as amended.

The application must be signed by all owners of the place of use authorized under the water right and his or her spouse, if married. Please indicate if there is no spouse. If land is being purchased under contract, the seller must sign as landowner until such time as the contract is completed.

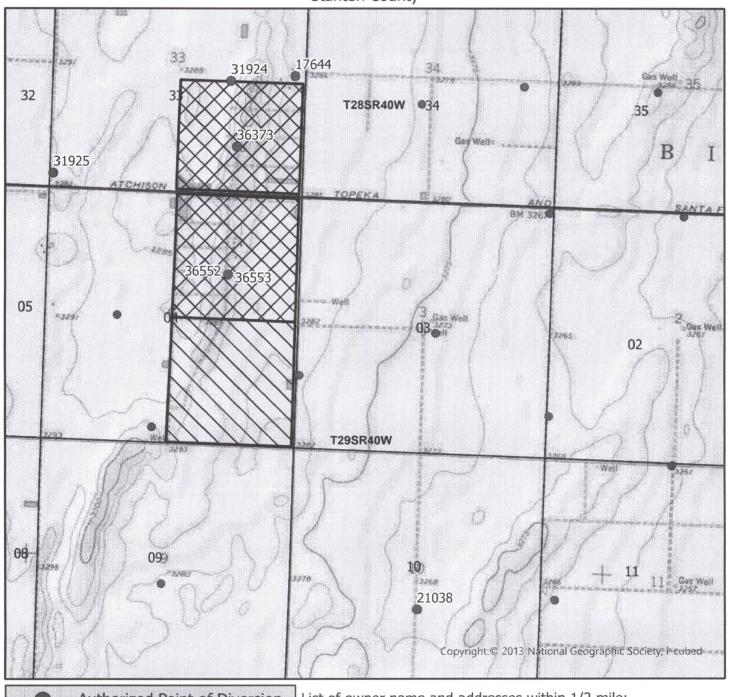
In the event that all applicants cannot appear before one notary public, they may as necessary sign separate copies of the application before any notary public conveniently available to them. All copies signed in this manner shall be considered to be valid parts of the application.

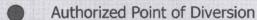
If the request is signed on behalf of any Owner by someone with legal authority to do so (for example, an agent, one who has power of attorney, or an executor, executrix, conservator), it will be necessary to attach proper documents showing such authority.

I declare that I am an owner of the currently authorized p authorized to make this application on their behalf, and complete. By filing this application I authorize the chief e as specified in sections 14 and 15 of this application.	declare furthe ngineer to per	r that the s manently re	tatements duce the q	contained hereinguantity of water	n are true, c	orrect, and
Dated at Johnson City	, Kansas, this _	18_	day of	October	, 20	22
Cary Limmer				(Spouse)		
(Please Print)				(Please Print)		
(Owner)				(Spouse)		
(Please Print)				(Please Print)		
(Owner)				(Spouse)		
(Please Print)	****		-	(Please Print)		
State of Kansas  County of Stanton  Ss	DERWOOD series	KIMBERLY UN	OFFICE OF STREET		10th	
I hereby certify that the foregoing application was sig	ned in my pr	esence and	sworn to	el	18.1	day of
My Commission Expires <u>U-24-23</u> .				Notary Public		
	FEE SCHEDU	<u>LE</u>				
Each application to change the place of use, the point of divers application fee set forth in the schedule below:	sion or the use	made of the	water under	r this section shall	be accompar	nied by the
<ul> <li>(1) Application to change a point of diversion 300 fee</li> <li>(2) Application to change a point of diversion more th</li> <li>(3) Application to change the place of use</li> <li>(4) Application to change the use made of the water .</li> </ul>	ian 300 feet					200

Make check payable to Kansas Department of Agriculture.

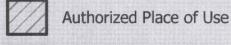
## CHANGE IN PLACE OF USE WATER RIGHT, FILE NOS. **17644**; **31925**; **36373**; **36552** & **36553** Stanton County





Permitted Water Right

Domestic Well within 1/2 mile



Proposed Place of Use

List of owner name and addresses within 1/2 mile:



By signing below I agree that all wells, including domestic, and owners names and addresses within 1/2 mile of the proposed point of diversion have been shown on the map

(Signature)

Date AM/GCFO 1:24,000 Scale