Submit To: CHIEF ENGINEER
Division of Water Resources
Kansas Department of Agriculture
1320 Research Park Drive
Manhattan, Kansas 66502
http://agriculture.ks.gov/dwr

APPLICATION FOR APPROVAL TO Dept. of Agric CHANGE THE PLACE OF USE, THE POINT OF DIVERSION OR THE USE MADE OF THE WATER UNDER AN EXISTING WATER RIGHT



Filing Fee Must Accompany the Application (Please refer to Fee Schedule on signature page of application form.)

Paragraph Nos. 1, 2, 3, 4 & 8 must be completed. Complete all other applicable portions. A topographic map or detailed plat showing the authorized and proposed points(s) of diversion and /or place of use must accompany this application.

	☐ Place of Use	
(Check one or more)	□ Point of Diversion	
	☐ Use Made of Water	
	File No. <u>38651</u>	
Name of applicant: CIT	Y OF ROLLA	
Address: PO BOX 125		
City, State and Zip: RC	DLLA KS 67954	
	593-4777 E-mail address: ROLLACTY@PLD.C	OM
What is your relationsh	nip to the water right; $oxtimes$ owner \odots tenant $oxtimes$ agent \odots other? If o	other, please explain.
	respondent: SAME AS ABOVE	
Phone Number: () E-mail address:	
	ed herein are desired for the following reasons (please be specific): _	
The change(s) (was) (v	will be) completed by <u>UPON APPROVAL</u>	
	(Date)	8/2/2024

File No. 38651

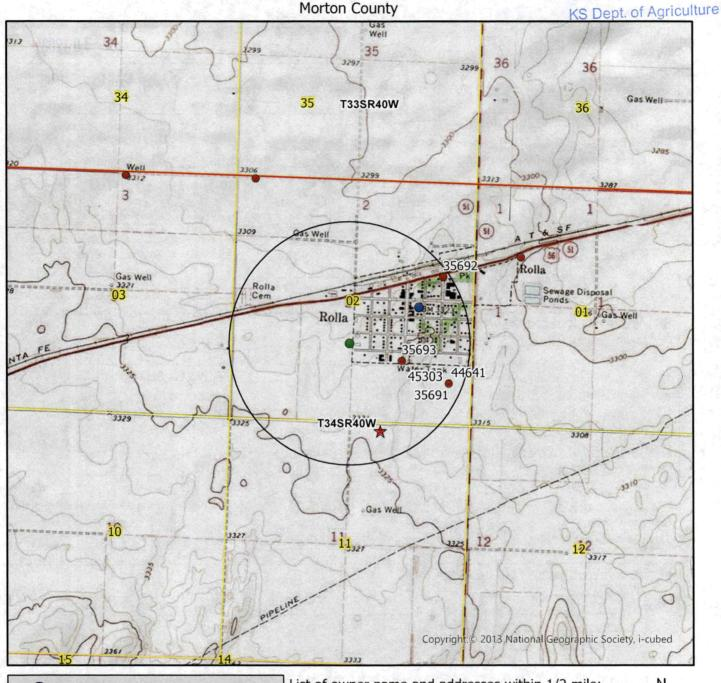
5			ADI	DRES	S: <u>PC</u>	BOX	125 I	ROLLA	A KS 6	37954			of Ag						
		0.71		NE	- 19784			NW				A	V1/4			SE		-	TOTAL
Sec.	Twp.	Range	NE1/4	NW1/4	SW1/4	SE1/4	NE1/4	NW1/4	SW1/4	SE1/4	NE1/4	NW1/4	SW1/4	SE1/4	NE1/4	NW1/4	SW1/4	SE1/4	7.0.1.20
2	34S	40W	1			1.5%	С	TY OF	ROLLA	AKS&	IMMED	DIATE \	/ICINIT	Υ					
			0.5										n i	1 Take					
16.				N.V	24.5		Maria			1 200					100	4	S. 10 1		
ot onv	other v	uotor r	iahta t	hat an	vor th	is plac	o of u	co M	T 001:	3560	1 : 356	02: 35	603. 1	88651	. 4464	1 & 4	5303		
st arry													,000, 0	0001	, 4404	1 4 40	,,,,,,,,,,,,,,,,,,,,,,,,,,,,,,,,,,,,,,,	Law.	1
	Owner	r of La													-				
			AD	DRES	S:														
				NE	THE THE	\sim		NV	SOLUC" 1568			B. R. W.	V1/4				=1/4		TOTAL
Sec.	Twp.	Range	NE¼	NW1/4	SW1/4	SE1/4	NE74	AW1/4	SW1/4	SE1/4	NE1/4	NW1/4	SW1/4	SE1/4	NE1/4	NW1/4	SW1/4	SE1/4	
					-									Mar.	1.				
					100														
			77					9-11					E						7
(A) 54			X -1		1 50						- 19		l'ally						
	other v	re are	more 1	than tv	vo lan	downe	ers, att	tach a	dditior	nal she	eets as	s nece	essary)					
	(If ther	re are	more that the pand	than two	wo lan of use IE: <u>N(</u>	downer be ch	ers, att	tach a	dditior	nal she	eets as	s nece	essary)					
	(If ther	re are	more that the pand	place NAM	wo lan of use IE: <u>N(</u> SS:	downer be ch	ers, att	tach a		nal she	eets as)					
. It is	(If there	re are sed tha	more that the part and — AD	nan tvoolace	wo land	be ch	ers, att	tach a	V½			SV	N¼		NE%	U. J. 1997	E¼ sw/.	SF%	TOTAL
	(If ther	re are	more that the pand	place NAM	wo lan of use IE: <u>N(</u> SS:	downer be ch	ers, att	tach a		se¼	eets as) SE½	NE½	SI NW¼	11.	SE1/4	
It is	(If there	re are sed tha	more that the part and — AD	nan tvoolace	wo land	be ch	ers, att	tach a	V½			SV	N¼		NE1/4	U. J. 1997		SE¼	
. It is	(If there	re are sed tha	more that the part and — AD	nan tvoolace	wo land	be ch	ers, att	tach a	V½			SV	N¼		NE½	U. J. 1997		SE½	
. It is	(If there	re are sed tha	more that the part and — AD	nan tvoolace	wo land	be ch	ers, att	tach a	V½			SV	N¼		NE1/4	U. J. 1997		SE1/4	
Sec.	(If ther propos Owner Twp.	re are sed tha r of La Range	more that the part and — AD NE%	nan tv place NAM DRES NE NW%	wo land	be ch	ers, att	tach add to:	V% SW%			SV	N¼		NE1/4	U. J. 1997		SE1/4	
. It is	(If there proposed Owner of the reconstruction of the reconstructi	re are sed that r of La	more that the part and — AD NE%	NAM DRES	wo land of use IE: NO SS: SW½	be choose be cho	NE½	NW/4	V¼ SW¼	SE¼	NE%	SV NW¼	N¼		NE½	U. J. 1997		SE1/4	
It is	(If there proposed Owner of the reconstruction of the reconstructi	re are sed tha r of La Range	more that the part of the part	NAM DRES NW%	wo land of use IE: NO SS: SW¼	be cho CHA	NGE NE%	NW/4	V¼ SW¼	SE¼	NE%	SV NW¼	N¼		NE1/4	U. J. 1997		SE1/4	
It is	(If there proposed Owner of the reconstruction of the reconstructi	re are sed that r of La	more that the part of the part	NAM DRES NW%	wo land of use IE: NO SS: SW¼	be choose be cho	NGE NE%	NW/4	V¼ SW¼	SE¼	NE%	SV NW¼	N¼		NE1/4	U. J. 1997		SE1/4	
It is	(If there proposed Owner of the reconstruction of the reconstructi	re are sed that r of La	more that the part of the part	NAM DRES NE NW%	wo land of use IE: NO SS: SW¼	be cho CHA	NGE NE%	NV NW%	V¼ SW¼	SE¼	NE%	SV NW¼	N¼		NE1/4	NW1/4		SE1/4	ACRES
It is	Owner Twp. other v	re are sed that r of La	nd — AD NE%	NAM DRES NE NW%	sw/	be cho CHA	NGE	NW%	W/4 SW/4	SE¼	NE%	SV NW4	N¼ SW¼	SE1/4		NW¼	SW%		ACRES
It is	Owner Twp. other v	re are sed that r of La	nd — AD NE%	NAM DRES NW that co	sw/	be cho CHA	NGE	NW%	W/4 SW/4	SE¼	NE%	SV NW4	N¼ SW¼	SE1/4		NW¼	SW%		ACRES
Sec.	Owner Twp. other v	re are sed that r of La	nd — AD NE%	NAM DRES NW that co	sw/	be cho CHA	NGE	NW%	W/4 SW/4	SE¼	NE%	SV NW4	N¼ SW¼	SE1/4		NW¼	SW%		ACRES
Sec.	Owner Twp. other v	re are sed that r of La	nd — AD NE%	NAM DRES NW that co	sw/	be cho CHA	NGE	NW%	W/4 SW/4	SE¼	NE%	SV NW4	N¼ SW¼	SE1/4		NW¼	SW%		ACRES

The presently aut	horized point(s) of diversion (is) (are) (ONE WELL; PUM	IP & MOTOR (Provide description and num	ber of points)	BESOURCE
The proposed poi	nt(s) of divers	ion (is) (are) <u>ONE WELL</u>	: PUMP & MOTO			CEIVED
		2		(Provide description and num	ber of points)	3 0 2024
List all presently	authorized p	point(s) of diversion:			JUL	3 0 2024
Presently author	ized point of	diversion:			KS Dept.	of Agricult
One in the	NW	Quarter of the	NE	Quarter of the	SE	Qua
of Section	2	, Township	34	South, Range	40	
A CANADA PROPERTY OF THE PARTY OF		ounty, Kansas, <u>2536</u>		845 feet West of	Southeast co	rner of section
		Authorized Quantity				
Appendix of a second language to the first parties		No. <u>07</u> GF		이 그들은 사람이 되었습니다. 그리고 이렇게 그 작가를 잃었다는 그렇게	feet	West)
☐ This point will	I not be chan	iged 🛛 This point wi	II be changed as	s follows:		
Proposed point	of diversion:	(Complete only if chan	ge is requested	1		
One in the	SE	Quarter of the	NE	Quarter of the	SW	Qua
of Section	2	, Township	34	South, Range	40	
in MORTON	Co	ounty, Kansas, <u>1682</u>	feet North	2656 feet West of	Southeast co	rner of section
Proposed Rate _	150 GPM	Proposed Quantity _	51.797 MGY			
This point is: 🗌 A	Additional We	II ☐ Geo Center List of	other water rights	that will use this point	MT-001	State Survivor
Rresently author	ized point of	diversion:				
One in the		Quarter of the		Quarter of the		Qua
of Section		Township		0 " 0		
		, rownonp		South, Range		(E/
in	Co	ounty, Kansas,	feet North	feet West of		
in Authorized Rate	Co	ounty, Kansas, Authorized Quantity	feet North	feet West of	Southeast co	rner of section
in Authorized Rate _ (DWR use only:	Computer ID	ounty, Kansas, Authorized Quantity O No GI	feet North PS	feet West of feet North	Southeast co	rner of section
in	Computer ID I not be char	ounty, Kansas, Authorized Quantity O No GI nged	feet North PS II be changed as	feet West of feet North s follows:	Southeast co	rner of section
inAuthorized Rate (DWR use only: ☐ This point wil Proposed point	Computer IE I not be char of diversion:	ounty, Kansas, Authorized Quantity O No GI nged	feet North PS II be changed as ge is requested	feet West of feet North s follows:	Southeast co	rner of section
in	Computer ID I not be char of diversion:	ounty, Kansas, Authorized Quantity O No Gl nged	feet North PS II be changed as	feet West of feet North s follows:] Quarter of the	Southeast co	west)
in	Computer ID I not be char of diversion:	ounty, Kansas, Authorized Quantity No Gi nged	feet North PS II be changed as ge is requested	feet West of feet North follows: Quarter of the South, Range	Southeast co	west) Qua
in	Computer IE I not be char of diversion:	ounty, Kansas, Authorized Quantity No GI nged	feet North PS II be changed as ge is requested feet North	feet West of feet North follows: Quarter of the South, Range	Southeast co	west) Qua
Authorized Rate (DWR use only: This point will Proposed point of One in the of Section in Proposed Rate	Computer IE I not be char of diversion:	ounty, Kansas, Authorized Quantity No Ginged	feet North PS II be changed as ge is requested feet North	feet West of feet North feet North Grant G	Southeast co	west) Qua
Authorized Rate (DWR use only: This point will Proposed point of One in the of Section in Proposed Rate	Computer IE I not be char of diversion:	ounty, Kansas, Authorized Quantity No GI nged	feet North PS II be changed as ge is requested feet North	feet West of feet North feet North Grant G	Southeast co	west) Qua
Authorized Rate	Computer IEI not be char of diversion: Co	ounty, Kansas, Authorized Quantity No GI nged	feet North PS II be changed as ge is requested feet North	feet West of feet North feet North Grant G	Southeast co	west) Qua
Authorized Rate	Computer IEI not be char of diversion: Additional We rized point of	Authorized Quantity No GI Inged	feet North PS II be changed as ge is requested feet North other water rights	feet West of feet North follows: Quarter of the South, Range feet West of that will use this point	Southeast co	West) Qua (E/
Authorized Rate	Computer IE I not be char of diversion: Co Additional We	ounty, Kansas, Authorized Quantity No GI ged	feet North PS II be changed as ge is requested feet North other water rights	feet West of feet North follows: Quarter of the South, Range feet West of that will use this point Quarter of the	Southeast co	West) Qua (E/
Authorized Rate	Computer ID I not be char of diversion: Co Additional We	Authorized Quantity No GI ged	feet North PS II be changed as age is requested feet North other water rights	feet West of feet North follows: Quarter of the feet West of feet West of Guarter of the Carter of the Guarter of the Carter of the Guarter of the South, Range Quarter of the South, Range	Southeast co	West) Qua (E/ rner of section
Authorized Rate	Computer IEI not be char of diversion: Conditional Westized point of	ounty, Kansas, Authorized Quantity O No Gl nged	reet North PS II be changed as age is requested feet North other water rights	feet West of feet North feet North Gollows: Quarter of the feet West of that will use this point Quarter of the South, Range feet West of	Southeast co	West) Qua (E/ rner of section
Authorized Rate	Computer IE I not be char of diversion: Co Additional We	ounty, Kansas, Authorized Quantity No GI ged	feet North PS II be changed as age is requested feet North other water rights feet North	feet West of feet North for follows: Quarter of the feet West of feet West of Guarter of the South, Range feet West of Guarter of the South, Range feet West of	Southeast co	West) Qua (E/ rmer of section
Authorized Rate	Computer ID I not be char of diversion: Co Additional We rized point of	Authorized Quantity No GI ged	feet North PS II be changed as age is requested feet North other water rights feet North PS	feet West of feet North follows: Quarter of the feet West of that will use this point Quarter of the South, Range feet West of Guarter of the Feet West of Guarter of the Feet West of feet West of	Southeast co	West) Qua (E/ rmer of section
Authorized Rate	Computer ID I not be char of diversion: Co Additional We rized point of	ounty, Kansas, Authorized Quantity No GI ged	feet North PS II be changed as age is requested feet North other water rights feet North PS	feet West of feet North follows: Quarter of the feet West of that will use this point Quarter of the South, Range feet West of Guarter of the Feet West of Guarter of the Feet West of feet West of	Southeast co	West) Qua (E/ rmer of section
Authorized Rate	Computer IDI not be char of diversion: Conditional Westized point of Computer IDI not be char	Authorized Quantity No GI ged	feet North PS II be changed as age is requested feet North other water rights feet North If the changed as II be changed as II be changed as	feet West of feet North for follows: Quarter of the feet West of that will use this point Quarter of the South, Range feet West of feet West of feet West of for feet North for follows:	Southeast co	West) Qua (E/ rmer of section
Authorized Rate	Computer ID I not be char of diversion: Co Additional We rized point of Co Computer ID I not be char of diversion:	Authorized Quantity No GI ged	reet North PS II be changed as age is requested feet North other water rights feet North It be changed as age is requested	feet West of feet North follows: Quarter of the feet West of that will use this point Quarter of the South, Range feet West of that will use this point feet West of feet North follows:	Southeast co	West) Qua (E/ rmer of section
Authorized Rate	Computer IDI not be char of diversion: Computer IDI not be char of diversion: Computer IDI not be char of diversion:	Authorized Quantity No GI ged	reet North PS II be changed as age is requested feet North feet North feet North It be changed as age is requested	feet West of feet North feet North Goldows: Quarter of the feet West of Cuarter of the South, Range feet West of Quarter of the South, Range feet West of Goldows: Quarter of the Goldows: Quarter of the Goldows:	Southeast co	Qua (E/ rner of section
Authorized Rate	Computer ID I not be char of diversion: Co Additional We rized point of Co Computer ID I not be char of diversion:	Authorized Quantity No GI ged	feet North PS II be changed as age is requested feet North other water rights feet North feet North feet North gluested as age is requested	feet West of feet North feet North Gouarter of the South, Range feet West of Quarter of the South, Range feet West of Quarter of the South, Range feet West of Quarter of the South, Range feet West of Gouarter of the South, Range South, Range	Southeast co	Qua (E/ priner of section Qua (E/ priner of section
Authorized Rate	Computer ID I not be char of diversion: Co Additional We rized point of Co Computer ID I not be char of diversion:	Authorized Quantity No GI ged	reet North Il be changed as age is requested feet North feet North feet North Il be changed as age is requested If the changed as age is requested feet North	feet North feet North Gollows: Quarter of the feet West of feet North Gollows: Quarter of the feet West of feet North Gollows: Quarter of the feet West of feet North Gollows: Quarter of the feet West of	Southeast co	Qua (E/ priner of section Qua (E/ priner of section

WELL HAS COLLAPSED - PLUG / CAP

CHANGE IN POINT OF DIVERSION VESTED RIGHT MT-001 & WATER RIGHT 38651

JUL 30 2024



Authorized Point of Diversion

Proposed Point of Diversion

Permitted Water Right

★ Domestic Well within 1/2 mile 1/2 mile buffer

List of owner name and addresses within 1/2 mile:



By signing below I agree that all wells, including domestic, and owners names and addresses within 1/2 mile of the proposed point of diversion have been shown on the map

AM/GCFO 1:24,000 Scale

Sec	Blk
Survey	co. Morton
N.37.11733°	w. 101. 63708°



No. 30214

P.O. Box 784 Sunray, Texas 79086 (806) 948-4421


City of Rolla

WATER RESOURCES RECEIVED

JUL 30 2024

Test Waterwell O

FROM	то	DESCRIPTION	KS Dept. of Agrice
0	68	Surface top soil fine sand w/coarse sand + gravel strips	WATER 15:20
68	200	Sandy clay w/ clay + sandstrips stops	
200	220	fine fairly loose sand w/brown clay nor + brown randy clay	7
220	240	fine fairly loose dirty sand of brown clay mix + sandy clay stry pr	5
240	260	Brown sandy clay w/ fine fairly loose didy sand w/chy rux	6
260	280	Brown sondy clay + clay of finedirty sand strips + clay mix	6
280	300	Brown sandy elay by fine dirty sand storps + clay mex	8
300	320	Fine fourly loose dirty sand w/clay mix to hown sandy chy + clay	5
320	340	fine fairly loave sand in chymix to brown sandy clay +clay	7
340	360	Fine Party longe sand Wsome brown clay mix	20
360	380	Fine fairly loose sand in brown clay mir+sandy clay staps	17
380	400	Brown/gray clay w/ fine sand straps	9
400	420	fine little tight sand w/some brown clay MIX	20
420	440	Fine little right sand of brownish clay mix to brown + red sandy clay	11
440	460	Fine tight dirty sand w brown + red clay MIX + Clay strips	18
460	4.80	Fine tight dirty sand by brown + red chy MIX + chay strips	18
480	500	Gine tight sand sand it one to red shale + clay strip	7
500	540	Tight red clay + shale w/s. It sand stops	0
	Pressure	plugged from 520' to 20' W 18 sks of Otro granular growt	
		Mugged from 20' to 5' W/2 SKS OF QUINRETE	



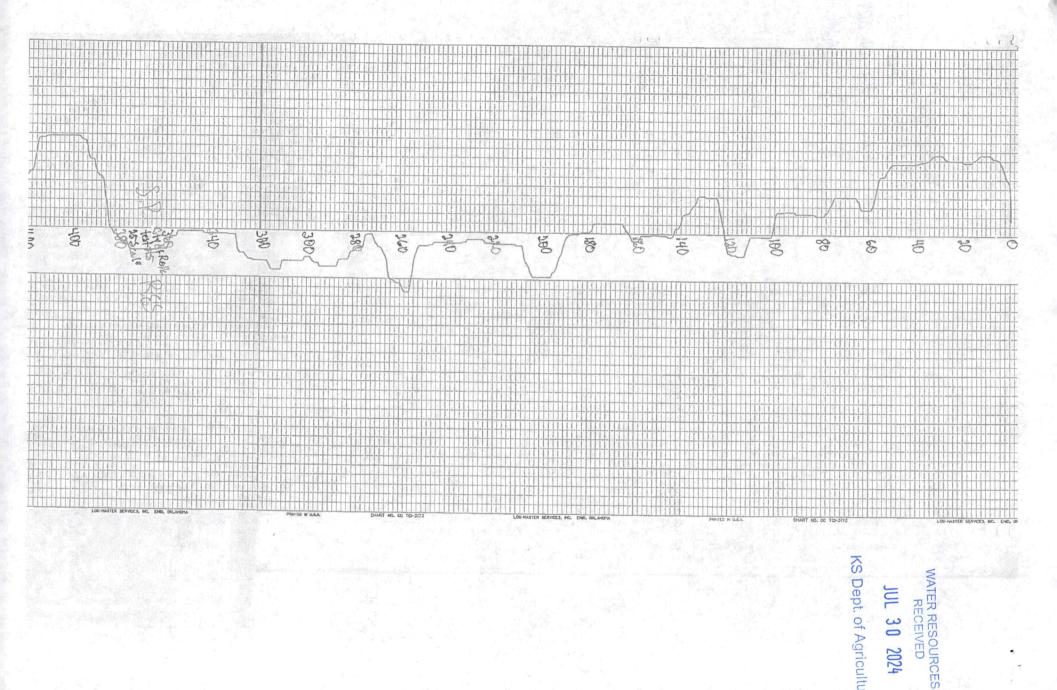
JUL 30 2024

KS Dept. of Agriculture

WATER RESOURCES RECEIVED

JUL 30 2024

KS Dept. of Agriculture



KS Dept. of Agriculture

		File No. <u>38651</u>
12	The presently outhorized use of water is for MHNICIDAL	
12.	The presently authorized use of water is for MUNICIPAL purpose lt is proposed that the use be changed to NO CHANGE - MUNICIPAL	purposes.
3.	. If changing the place of use and/or use made of water, describe how the consumptive use wi	ill not be increased.
	NO PROPOSED CHANGE IN PLACE OF USE / USE MADE OF WATER	WATER RESOURCES
	NO ANTICIPATED INCREASE IN CONSUMPTIVE USE	RECEIVED
		JUL 3 0 2024
	(Please show any calculations here.)	KS Dept. of Agriculture
	고 있다. 그 그 그 그 그 그 그 그 그 그 그 그 그 그 그 그 그 그 그	
4.	. It is requested that the maximum annual quantity of water be reduced to	(acre-feet or million gallons).
15.	. It is requested that the maximum rate of diversion of water be reduced to g	gallons per minute (c.f.s.).
16.	The application must include either a topographic map or detailed plat. A U.S. Geological S 1:24,000, is available through the Kansas Geological Survey, 1930 Constant Avenue, U Kansas 66047-3726 (www.usgs.gov). The map should show the location of the presently Distances North and West of the Southeast corner of the section must be shown. The presented also be shown. Identify the center of the section, the section lines and the section consection, township, and range numbers on the map. In addition the following information must	niversity of Kansas, Lawrence, authorized point(s) of diversion. esently authorized place of use orners and show the appropriate
	a. If a change in the location of the point(s) of diversion is proposed, show:	
	 The location of the proposed point(s) of diversion. Distances North and West of the must be shown. Please be certain that the information shown on the map agrees Paragraph Nos. 9, 10 and 11 of the application. 	
	2) If the source of supply is groundwater, please show the location of existing war domestic wells, within ½ mile of the proposed well or wells. Identify each well as t mailing address of the property owner or owners. If there are no wells within ½ mile	to its use and furnish name and
	3) If the source of supply is surface water, the names and mailing addresses of all la and ½ mile upstream from your property lines must be shown.	ndowner(s) ½ mile downstream
	b. If a change in the place of use is desired, show the proposed place of use by crosshad certain that the information shown on the map agrees with the information shown in Para	
17.	Attach documentation to show the change(s) proposed herein will not impair existing water local source of supply as to which the water right relates. This information may include state well logs, test hole logs, and other information as necessary information to show the above made below.	tements, plats, geology reports,
	NO CHANGE IN LOCAL SOURCE OF SUPPLY - NO IMPAIRMENT ANTICIPATED	
40		
18.	If the proposed change(s) does not meet all applicable rules and regulations of the Kansas identify the rules and regulations for which you request a waiver. State the reason why a request should be granted. Attach documentation showing that granting the request will not will not prejudicially and unreasonably affect the public interest.	waiver is needed and why the
	REQUEST WAIVER OF K.A.R. 5-23-3 WELL TO WELL SPACING TO OUR OWN MUNICIP	PAL WELL
	PROPOSED WELL WILL BE LOCATED 1215' FROM THE WELL AUTHORIZED UNDER W	ATER RIGHT FILE NO. 35693
	MULTIPLE TEST HOLES DONES FOR AQUIFER CHARACTERISTICS - THIS WAS THE	BEST LOCATION

IF MORE SPACE IS NEEDED, ATTACH ADDITIONAL SHEETS AS NECESSARY

JUL 30 2024

KS Dept. of Agriculture

File No. 38651

Any use of water that is not as authorized by the water right or permit to authorize water <u>before</u> the chief engineer approves this application is a violation of the Kansas Water Appropriation Act for which criminal or civil penalties may be assessed. Such violation is a class C misdemeanor, punishable by a fine not to exceed \$500 and/or a term of confinement not to exceed one month in the county jail. K.S.A. 82a-728(b). Civil penalties shall be not less than \$100 nor more than \$1,000 per violation. In the case of a continuing violation, each day such violation continues may be deemed a separate violation. In addition to these penalties the water right may be modified or suspended. K.S.A. 82a-737, as amended.

The application must be signed by all owners of the place of use authorized under the water right and his or her spouse, if married. Please indicate if there is no spouse. If land is being purchased under contract, the seller must sign as landowner until such time as the contract is completed.

In the event that all applicants cannot appear before one notary public, they may as necessary sign separate copies of the application before any notary public conveniently available to them. All copies signed in this manner shall be considered to be valid parts of the application.

If the request is signed on behalf of any Owner by someone with legal authority to do so (for example, an agent, one who has power of attorney, or an executor, executrix, conservator), it will be necessary to attach proper documents showing such authority.

Dated at Kollo	his 5th day of October 20 23
D-Octilit Mayor	
(Owner)	(Spouse)
David Clight (Please Print)	(Please Print)
(Owner)	(Spouse)
(Please Print)	(Please Print)
(Owner)	(Spouse)
(Please Print)	(Please Print)
State of Kansas	PUBLIC - State of Kansas LACEE MILLER ppt. Exp
I heraby cartify that the fc ping application was signed in m	y presence and sworn to before me this day o
My Commission Expires 8-9-20	Notary Public
	EDULE.
FEE SCH	

Make check payable to Kansas Department of Agriculture

1320 Research Park Drive Manhattan, KS 66502 785-564-6700 www. agriculture.ks.gov



900 SW Jackson, Room 456 Topeka, KS 66612 785-296-3556

Mike Beam, Secretary

Laura Kelly, Governor

August 9, 2024

CITY OF ROLLA PO BOX 125 ROLLA KS 67954

RE: File No(s). 38651

Dear Sir or Madam:

The Division of Water Resources (Division) has received your application(s) to change the place of use, point of diversion or use made of water for the file number(s) referenced above. Please be aware that the Division may have a large number of pending applications on hand at times and makes every attempt to process them in the order in which they are received. You will be contacted if additional information is required.

Please note, this letter only acknowledges receipt of your application(s) and does not guarantee approval. In accordance with the provisions of the Kansas Water Appropriation(s) Act, the use of water as proposed prior to approval of the application(s) is unlawful.

Additional information about the process may be found on our website at <u>agriculture.ks.gov/divisions-programs/dwr</u>. If you have any other questions, please contact our office at 785-564-6640 or your local Garden City Field Office at 620-276-2901. If you call, please reference the file number so we can help you more efficiently.

Sincerely,

Kristen Baum

New Applications and Changes Supervisor

Water Appropriation Program

Krister a Baum