# Kansas Department of Agriculture / Division of Water Resources Stafford Field Office

<sup>-</sup> O:
RE
Enclosed are the following checked items:
AFIR Full Partial Inspection Return to Field Office Proposed Certificate to deliver to Certificate Unit
A Compliance Check Inspection on  Meter Install New App Chg App Other In Compliance Not in Compliance, why  Modify Point of Diversion No Yes, document attached Indicate all overlapping p/d files
An application and judgment sheet with recommendation.  A memorandum dated
A request for an extension of
A verified report.  A closure request.
A field investigation report.
Notice of Non-Compliance
An ownership change (name(s) and address(es) below).
A water use report for
A letter dated
☐ A copy of an Approval to Change the ☐ place of use and/or ☐ point of diversion, ☐ Filing Fee attached.
An Advanced <u>copy</u> of a change application and the filing fee, to be processed at the fie office.
An original field office change application and the filing fee needing headquarters offi review and further processing.
Other:
all little
Water Commissioner Date

# **CHECK SHEET** Short Change

-	,			(TO be con	прівсва апс	rattacnet	i to <u>eacii</u> a	ippiication)		
F	ile No. <u>49</u>	485		_	Fie	ld Offic	e No. <u>2</u>		GMD No	
1. <b>P</b>	lugging a	greement	obtained for			No		Non Applic	able 🛛	<u>-</u>
2. <b>Is</b>	Landow	ner correct	as currenti	y shown	in WRIS?	Yes	s 🖂	No □	Address	s Change? <u>NO</u>
lf	applicable	e, list Place	of Use Over	lap File N	los. <u>none</u>					
3. <b>Is</b>	Water U	se Corresp	ondent corr	ect as c	urrently sl	nown in	WRIS?	Yes⊠ N	lo 🗌 Addres:	s Change? <u>NO</u>
N	ame of Fo	ormer WUC				Naı	ne of Nev	w WUC <u></u>		
4. a	Point o	of diversion	computer l	D No(s).	1, 2, 3, 4	1 & 5	for point	(s) being	changed.	
b	Show f	eet distand	es from the	!	SE	cori	ner of the	e section f	or the new point(s)	of diversion:
	Action	PDIV ID	Geo Ctr?	Sec	Twp	Rng	'N	W	County	Qualifiers
•	ENT		YEŞ	28	19	1W	3102	4861	McPherson	SW SW NW
	ENT		NO	28	19	1W	3402	4861	McPherson	NW SW NW
	ENT		NO	28	19	1W	2802	4861	McPherson	SW SW NW
	ENT		NO	28	19	1W	3102	4561	McPherson	SE SW NW
	ENT		NO	28	19	1W	3102	5161	McPherson	SW SW NW
	DEL	84735	YES	28	19	1W	3102	4611	McPherson	SE SW NW
	DEL	85003	NO	28	19	1W	3402	4611	McPherson	NE SW NW
	DEL	85004	NO	28	19	1W	2802	4611	McPherson	SE SW NW
	DEL	85005	NO	28	19	1W	3102	4311	McPherson	SE SW NW
	DEL	85006	NO	28	19	1W	3102	4911	McPherson	SW SW NW
C.	lf multi	ple points	of diversion	exist an	ıd rates ar	ıd quant	tities are	individua	lly assigned, show:	
	Old PD	IVID /	Authorized R	ate	Additio	nal Rate	A	uthorized (	Quantity Addition	al Quantity
			9	pm/cfs		gpm	ı/cfs		af/mgy	af/mgy
٦	Nama	of Drainage	Pagin Little	Arkanca	c Divor		la 4h	ic correct	ly chown in WPIS2	™ Voc. □ No.
d.									ly shown in WRIS?	⊠ 1 <i>e</i> 3 □ 140
e.	Format	ion Name a	& No. <u>Undiffe</u>	erentiated	d Kansas/N	<u>lebraska</u>	<u>ın 180</u>	Special U	se Area <u>none</u>	
5. <b>D</b>	istances	from the or	riginal p/d (C	SEOCEN	TER):			' N /	s	' E / W
6. <b>W</b>	ATER RI	GHT ACTIO	ON TRAIL CO	OMMENT	S					
	<u> 18/16</u>				<del></del>	Applicati	on Recei	ved (date a	accepted for priority)	
<u>7</u> /	27 /16				Change	Approve	d			
	1 :	,			Notice ar				Change No. C)	
_	/				Completi	on Nequ	mement i	temoveu (	Change No. C/	
	_		L COMMEN	<u>TS</u>						
<u>7</u> /	<u>27 /16</u>				DWR Me	·	-			
_	/								_//	
_					Meter Se	al Requ		/		•
8. B	ase Acres			Yea	ır <u></u>		Minir	mum Reas	onable Quantity	
							D:	ate Create	d <b>7/19/16</b> by <b>FKF</b>	

Date Entered

by

### CHECK SHEET ATTACHMENT

9. Changes to the place of use will be:

File Number	49485
-------------	-------

	Owner	Place Use						NE	=1/4			NV	V1/4			SV	V1/4			SE	=1/4		TOTAL
Action	Person ID	ID#	Sec.	Twp.	Range		NE1/4	NW1/4	SW1/4	SE1/4	TOTAL ACRES												
NO CHG	CHG 56945 67333 28 19 1W Acres Authorized																						
NO CING	30943	07333	20	19	100	New Acres																	
						Acres Authorized																	
						New Acres																	
						Acres Authorized																	
						New Acres																	
				,		Acres Authorized																	
						New Acres																	

٨	lames	and	Δdd	race

1. Pe	erson ID # <u>56945</u>	2.	Person ID #	3.	Person ID #
Arlen R & Nona G Bec	ker				
1293 26 <sup>th</sup> Ave		Maria Cara Cara Cara Cara Cara Cara Cara			
Canton KS 67428	· · · · · · · · · · · · · · · · · · ·			WARRANGO L.	
				***************************************	***************************************

- 1. Give to Applicant:
  - a. Original application/approval
  - b. Original receipt (one for each application)
  - c. Information packet containing:
  - · Notice and Proof form
  - · Water Meter Specifications
  - Acceptable Meter list
  - · Water level measurement tube specifications
  - · Check Valve specifications
  - Pink Sheet K.S.A. 82a-728 letter
  - Form stating to record in Register of Deeds Office (OPTIONAL AS NEEDED)

### **GENERAL INSTRUCTIONS**

- 2. Send to headquarters:
- a. Good, <u>scannable</u> copy of application and/or approval and this check sheet
- b. Original check and copy of receipt
- c. Test hole log
- d. GMD recommendation, if any
- e. Map or aerial photograph, if any
- 3. Send to KDHE: Letter (KDHE.LT) advising of location of abandoned well. 

  ☐

### CONDITIONS

- 1. Insert notice and proof date.
- 2. Type or print applicant's/owner's name on line.
- 3. Complete notary statement.

- 4. Date stamp received and approved.
- 5. Complete ownership and WUC change information.

### **ADDITIONAL PHOTOCOPIES**

HQ

	 •
 ***************************************	 



Stafford Field Office 300 S. Main Street Stafford, Kansas 67578-1521

Jackie McClaskey, Secretary David W. Barfield, Chief Engineer Jeff Lanterman, Water Commissioner Fax: (620) 234-6900 www.agriculture.ks.gov Sam Brownback, Governor

Phone: (620) 234-5311

July 27, 2016

Arlen R & Nona G Becker 1293 26<sup>th</sup> Ave Canton KS 67428

Re: Water Right, File No(s). 49485

Dear Water Right Owner:

Enclosed is the order executed by the Chief Engineer, Division of Water Resources, Kansas Department of Agriculture, approving the application for change under the above referenced file number(s).

Your attention is directed to the enclosures and to the terms, conditions and limitations specified in this approval for change. An acceptable water flow meter must be installed on your well before any water is applied as authorized under this change approval. A copy of the approved list of <u>Certified Water Flowmeters</u> as well as the regulations regarding the installation of flowmeters, measurement tubes and check valves can be found at <a href="http://agriculture.ks.gov/divisions-programs/dwr/water-appropriation/water-flowmeters">http://agriculture.ks.gov/divisions-programs/dwr/water-appropriation/water-flowmeters</a>. If you do not have access to the internet, please contact this office and we will send you a paper copy of the referenced information.

Since this order modifies the original document referred to above, it should be recorded with the Register of Deeds as other instruments affecting real estate.

This order requires that a notice and completion of works form be submitted once the diversion works are completed, including a properly installed flowmeter. This form is available at the referenced website.

Any abandoned well must be plugged in accordance with the requirements of Article 30 of the Rules and Regulations as adopted by the Kansas Department of Health and Environment.

Should you have any questions, please feel free to contact this office. If you wish to refer to a specific file, please reference it when you contact us.

Sincerely,

Jeff Lanterman

Water Commissioner

Enclosures

pc: Water Rights Section

Submit completed application to: Kansas Department of Agriculture Division of Water Resources Field Office for your area. Call for address:

Topeka -- (785) 296-5733 Stafford -- (620) 234-5311 Stockton -- (785) 425-6787 Garden City -- (620) 276-2901 http://agriculture.ks.gov/dwr

# DWR FIELD OFFICE APPLICATION FOR APPROVAL TO CHANGE THE PLACE OF USE AND/OR THE POINT OF DIVERSION



MATER RECURED STATE OF KANSAS

Filing Fee Must Accompany the Application, K.S.A. 82a-708b(b), as amended. Fee Schedule is on the third page of this application form.

lhan	agraph N 100 fee t(s) of di	t, or if	place	of use	will b	e cha	e <b>ted.</b> nged,	Comp include	lete al e a top	ll othe pograp	r appl hic m	icable ap or	portide portida portide portide portide portide portide portide portide portid	ons. I d plat	f chan showi	ge in p ng the	ooint o autho	f divers	sion is greated the second of	ater sed
POILI	u(s) or ar	ACI 21011	anuru	piace	OI USC														1005	XXV\_
								- suppression and a	lika periori processi ir karis	manifestiment of this inventor		Communication of the second						J	IUL 18	2016
						!	File No	). <u>49,4</u>	85			· · · · · · · · · · · · · · · · · · ·	•••	=					fford Field	
1.	Applicati	ion is he	ereby i	nade f	or app	roval	of the (	Chief E	ingine	er to cl	nange	the (cl	neck o	ne or b	oth):			Divisio	n of Woter	Resources
							lace o					of Div								
	under th	e water	right v	vhich i	s the s	ubject	of this	applic	ation i	n acco	ordanc	e with	the co	ndition	s desc	ribed I	below.			
	The sou	rce of s	upply i	s:		$\boxtimes$	Pround	water			Surfa	ce wat	er							
	Name at						. Beck	er								······································				<del></del>
	Phone N								Email	addre	ss: <u>ar</u>	lenbfar	ms@c	ımail.c	om					
	Name a	nd addr	ess of	Water	Use C	orrest	onder	t: <u>Arle</u>	n R &	Nona	G Bec	ker								
	1293 26	<u>lh Aven</u>	ue, Ca	inton,	KS 674	128														W
	Phone N					<del></del> .			Email	addre	ss: <u>ar</u>	enbfar	ms@g	<u>ımail.c</u>	om					····
	The pres	•		-			_													
	Owner o			AME: ESS:						27420	······································	<del></del>	<del></del>						11.1.1.1.1.1.1.1.1.1.1.1.1.1.1.1.1.1.1.1	
	(If there is																			
	(ii thore is	· more u	an one				ppiorn			110000	(	CU	N¼		I	e.	<u> </u>		TOTAL	
<b>~</b>	Tun	Range	NE¼	T	sw//	SE¼	NE%	<u> </u>	SW1/4	SE%	NE¼	1	SW1/4	SE¼	NE%	[	sw <sub>1</sub> / <sub>4</sub>	SEV	ACRES	
<u>Sec</u> 28		1W	NEZA	1444.74	347/4	GE/A	34	1447/4	33	33	INC.A	1117/2	01174	0.27	112/3	1	0,	02/1	100	
20	190	144					07		-50						<b> </b>					
	***************************************	· · · · · · · · · · · · · · · · · · ·																		
	if this ap Owner o	f Land -	N/ ADDR	AME: ESS:	NO CI	IANG							use be							
-	(If there is	more th	an one	landov	vner, al	tach su	ppleme	ental sh	eets as	neces	sary.)									*********
					<u> </u>	r	<u> </u>		V¼		<u></u>		V¼	<u> </u>			1/4		TOTAL ACRES	
Sec	. Тwp.	Range	NE%	NW1/4	SW%	SE14	NE1/4	NW1/4	SW14	SE14	NE%	NWX	SW%	SE14	NEW	NWX	SW'4	SE¼	NONEO	
		, <del>,</del>		<u>_</u>											<b> </b>					CALCILOR
											ļ				ļ					
		, Jan									<u> </u>	<u> </u>	<u> </u>		<u> </u>		<u> </u>			
<b></b>	Ear Offi		Onles	Code		En	08//	) <i>(</i> )	TD ·			D.	ceint	Dato			Chec	k #	031	

5.	Presently author										
	One in the	SE	Quai	rter of the	SW	Qı	uarter of the	<del></del>	NW		_ Quarter
	of Section	28	, To	wnship	19	Sc	outh, Range	<del></del>	1_		(W),
	in McPherson		County, Kans	as, <u>3,102</u>	feet No	rth <u>4,611</u>	feet We	st of Soul	theast c	orner of	section.
	Authorized Rate										
ı	(DWR use only:	Computer	· ID No. <u>1</u>	GF	'S	fee	t North		fee	t West)	
1	This point will no	ot be change	id 🖾This poir	nt will be change	ed as follov	vs:					
- {	Proposed point	of diversio	n: (Complete	only if chan	ge is reg	uested) (Geo	center)				
ł	One in the	SW	Quar	ter of the	SW	Q(	uarter of the	<del></del>	NW		Quarter
	of Section	28	, To\	wnship	19	Sc	outh, Range		. 1		(W),
	in McPherson										
	Proposed Rate _	no chang	e Propos	sed Quantity _	no cha	nge Pro	osed well d	lepth (feel	t)	n/a	
	This point is:	Additional V	Vell 🛛 Geo	Center List of	other water	r rights that w	ill use this	point <u>non</u>	e		·
-											
6. ĺ	Presently author	ized point	of diversion	: (north well c	of battery	}					
	One in the	NE	Quar	ter of the	SW	Qı	arter of the		NW		Quarter
	of Section	28	, Tov	wnship	19	Sc	uth, Range	·	1		(W),
	in McPherson		County, Kans	as, <u>3,402</u>	_ feet No	rth <u>4,611</u>	feet Wes	st of Sout	heast c	orner of	section.
	Authorized Rate_	see geo	Author	ized Quantity	see g	eo Dep	th of well	~80-not d	Irilled	(feet)	
ŀ	(DWR use only:	Computer	ID No. 2	GF	'S	feet	t North		fee	t West)	
l	This point will no	it be change	d 🗵 This poin	t will be change	d as follov	/s:					
	Proposed point of	<u>of diversio</u>	<u>n: (Complete</u>	only if chang	qe is requ	<mark>rested) (</mark> nort	ı well of ba	ittery)			
	One in the	NW	Quar	ter of the	SW	Qı	arter of the	·	NW		Quarter
	of Section	28	, Tov	vnship	19	So	uth, Range	!	1		(W),
- 1	in McPherson										
1	Proposed Rate	no chang	e Propos	sed Quantity _	no cha	<u>nge</u> Prop	osed well d	epth (feet	)	~80	·
L	This point is: 🗌 A	Additional V	Vell 🗌 Geo	Center List of	ther wate	r rights that w	ill use this	point <u>non</u>	<u>e</u>		· .
7.	Why do you need a					If the proposite of the diagram I	disting point below in rela OTE: The	of divers ation to the "X" in	ion, indi e existin center	icate its I g point of of diagra	ocation on diversion. am below
	will be completed.					represents p	resently at		point o	r aiversi	on. <i>)</i>
				573		400	50	North	<i>5</i> 0	400	
8.	If a well, is the test	•									
9.	When do you p diversion?	ropose to	complete the	e new point	οτ	50 F	<b>-</b> -	_	4	= 50	
	as soon as possible	<u>a</u>				30 E	`		Ť	∃‴	
10	If the point of divers	sion is a wa	II.			E					
IU.	' <u>-</u> '			uo.		West 0	-11111	11 <b>X</b> 11	11   1	1-0 E	East
	(a) What are you	going to ao	with the old we	9H?		F					
	no wells have been	ı completed	at this time			50		****		= 50	
		•				30	- +		+		
	(b) When will this	be done? <u>n</u>	othing needs to	o be done		E		 			
11.	Groundwater M	anagement	District	recommendation	on	100	50	0	50	100	
• • •	attached?	es 🛛 No						South			
					13h	If the propose				elocated	more than
12.	Assisted by <u>CRC-S</u>	tafford Field	d Office		100.	100 feet but diversion, att For groundwa	within 2,6 ach a topo	40 feet f graphic r	from the	e existino aerial pl	g point of notograph.
	RECEIVED					within one-ha names and r water source	If mile of the nailing add	propose resses of	d point of the low	of diversion ners Fo	on and the or surface
	JUL 1 8 2016					landowner(s) upstream from	one-half n	nile down	stream	and one	-half mile

DWR 1-121 (Revised 96/16/2014)

# APPLICATION FOR APPROVAL TO CHANGE THE PLACE OF USE AND/OR POINT OF DIVERSION SUPPLEMENTAL SHEET

FILE NO. 49,485

One in the SE	Presently author	ized point of c	liversion: (south well c	of battery)			
Authorized Nate:    DWR use only: Computer ID No. 3   Gest North   Gest North   Gest West)	One in the	SE	Quarter of the	SW	Quarter of the	NW	Quarter
Authorized Nate:    DWR use only: Computer ID No. 3   Gest North   Gest North   Gest West	of Section	28	. Township	19	South, Range	1	(W),
Authorized Nate:    DWR use only: Computer ID No. 3   Gest North   Gest North   Gest West	in McPherson	Cou	ntv. Kansas. 2.802	feet North	4,611 feet West of S	outheast corne	r of section.
Computer ID No. 3	Authorized Rate		Authorized Quantity	see geo	Depth of well ~80-n	ot drilled (fee	et)
Proposed point of diversion: (Complete only if change is requested) (south wat of betters)   Proposed point of diversion: (Complete only if change is requested) (south wat of betters)   One in the SW Quarter of the SE Quarter of the SW Quarter of the SW Quarter of the SW Quarter of Section 128 Township 19 South, Range 1 (W), In McPherson County, Kansas, 3,102 feet North 4,311 feet West of Southeast corner of section, In McPherson County (Sansas, 3,102) feet North feet West)   This point will not be changed ST This point will not be changed ST Township 19 South, Range 1 (W), In McPherson County (Sansas, 3,102) feet North (Sansas, 3,102) feet North feet West)   This point will not be changed ST This point will be changed in the SE Quarter of the SW Quarter of the North feet West)   This point will not be changed ST This point will be changed in the SE Quarter of the SW Quarter of the North (Sansas, 3,102) feet North (Sansas, 3,102) fe	/DIMD upo only:	Computer ID	Mo 3 GP	S	feet North	feet We	est)
Proposed point of diversion: (Complete only if change is requested) (south well of bettery)	Divin use only.	t be changed	XIThis point will be change	ed as follows:			•
One in the SW Quarter of the SW Quarter of the NW Quarter of Section 28 Township 19 South, Range 1 (W), in McPherson County, Kansas 2,802 feel North 4,861 feet West of Southeast corner of section. Proposed Rate no change Proposed Quantity no change Proposed well depth (feet) ~80 Proposed Rate no change Proposed Quantity no change Proposed well depth (feet) ~80 Proposed Rate no change Proposed Quantity see goo. Depth of well —80 Rate North —80 Rate Nort					4h / 22 .44 £2 .48	)	
Presently authorized point of diversion: (east well of battery)   One in the SE Quarter of the SW Quarter of the SE Quarter of the SW Quarter of the SE Quarter of the SW Quarter of twell -80-not drilled (feet) (PWR use only: Computer ID No. 4 GPS feet North Section 28 Township 19 South, Range 1 (W), In McPherson (County, Kansas, 3.102 feet North Section 28 Township 19 South, Range 1 (W), In McPherson County, Kansas, 3.102 feet North 4,561 feet West of Southeast corner of section. Proposed Rate no change Proposed Quantity no change Proposed Well depth (feet) (W) (In McPherson County, Kansas, 3.102 feet North 4,561 feet West of Southeast corner of section. Presently authorized point of diversion: (west well of battery) (N) (In McPherson County, Kansas, 3.102 feet North 4,561 feet West of Southeast corner of section. Presently authorized point of diversion: (west well of battery) (N) (In McPherson County, Kansas, 3.102 feet North 4,561 feet West of Southeast corner of section. Presently authorized point of diversion: (west well of battery) (N) (In McPherson County, Kansas, 3.102 feet North 4,911 feet West of Southeast corner of section. Proposed Rate no change Northerade Quantity see geo Depth of well -80-not drilled (feet) (W), In McPherson County, Kansas, 3.102 feet North 4,911 feet West of Southeast corner of section. Proposed Quanter of the SW Quarter of the NW Quarter of the SW Quarter of the NW Quarter of Section 28 Township 19 South, Range 1 (W), In McPherson County, Kansas, 3.102 feet North 5,161 feet West of Southeast corner of section. Proposed Rate no change Proposed Quantity Northerade Proposed Well depth (feet) -80 (W), In McPherson County, Kansas, Section Feet West of Southeast corner of section. Proposed Rate no change Proposed Quantity Depth of well -80-not drilled (feet) (Eet) (Presently authorized Doint of diversion: (Complete only if	Proposed point of	of diversion: (	Complete only if chang	<u>le is requeste</u>	a) (south well of patter	Y.L	_
Presently authorized point of diversion: (east well of battery)   One in the SE Quarter of the SW Quarter of the SE Quarter of the SW Quarter of the SE Quarter of the SW Quarter of twell -80-not drilled (feet) (PWR use only: Computer ID No. 4 GPS feet North Section 28 Township 19 South, Range 1 (W), In McPherson (County, Kansas, 3.102 feet North Section 28 Township 19 South, Range 1 (W), In McPherson County, Kansas, 3.102 feet North 4,561 feet West of Southeast corner of section. Proposed Rate no change Proposed Quantity no change Proposed Well depth (feet) (W) (In McPherson County, Kansas, 3.102 feet North 4,561 feet West of Southeast corner of section. Presently authorized point of diversion: (west well of battery) (N) (In McPherson County, Kansas, 3.102 feet North 4,561 feet West of Southeast corner of section. Presently authorized point of diversion: (west well of battery) (N) (In McPherson County, Kansas, 3.102 feet North 4,561 feet West of Southeast corner of section. Presently authorized point of diversion: (west well of battery) (N) (In McPherson County, Kansas, 3.102 feet North 4,911 feet West of Southeast corner of section. Proposed Rate no change Northerade Quantity see geo Depth of well -80-not drilled (feet) (W), In McPherson County, Kansas, 3.102 feet North 4,911 feet West of Southeast corner of section. Proposed Quanter of the SW Quarter of the NW Quarter of the SW Quarter of the NW Quarter of Section 28 Township 19 South, Range 1 (W), In McPherson County, Kansas, 3.102 feet North 5,161 feet West of Southeast corner of section. Proposed Rate no change Proposed Quantity Northerade Proposed Well depth (feet) -80 (W), In McPherson County, Kansas, Section Feet West of Southeast corner of section. Proposed Rate no change Proposed Quantity Depth of well -80-not drilled (feet) (Eet) (Presently authorized Doint of diversion: (Complete only if	One in the	SW	Quarter of the	SW	Quarter of the	NW	Quarter
Presently authorized point of diversion: (east well of battery)   One in the SE Quarter of the SW Quarter of the SE Quarter of the SW Quarter of the SE Quarter of the SW Quarter of twell -80-not drilled (feet) (PWR use only: Computer ID No. 4 GPS feet North Section 28 Township 19 South, Range 1 (W), In McPherson (County, Kansas, 3.102 feet North Section 28 Township 19 South, Range 1 (W), In McPherson County, Kansas, 3.102 feet North 4,561 feet West of Southeast corner of section. Proposed Rate no change Proposed Quantity no change Proposed Well depth (feet) (W) (In McPherson County, Kansas, 3.102 feet North 4,561 feet West of Southeast corner of section. Presently authorized point of diversion: (west well of battery) (N) (In McPherson County, Kansas, 3.102 feet North 4,561 feet West of Southeast corner of section. Presently authorized point of diversion: (west well of battery) (N) (In McPherson County, Kansas, 3.102 feet North 4,561 feet West of Southeast corner of section. Presently authorized point of diversion: (west well of battery) (N) (In McPherson County, Kansas, 3.102 feet North 4,911 feet West of Southeast corner of section. Proposed Rate no change Northerade Quantity see geo Depth of well -80-not drilled (feet) (W), In McPherson County, Kansas, 3.102 feet North 4,911 feet West of Southeast corner of section. Proposed Quanter of the SW Quarter of the NW Quarter of the SW Quarter of the NW Quarter of Section 28 Township 19 South, Range 1 (W), In McPherson County, Kansas, 3.102 feet North 5,161 feet West of Southeast corner of section. Proposed Rate no change Proposed Quantity Northerade Proposed Well depth (feet) -80 (W), In McPherson County, Kansas, Section Feet West of Southeast corner of section. Proposed Rate no change Proposed Quantity Depth of well -80-not drilled (feet) (Eet) (Presently authorized Doint of diversion: (Complete only if	of Section	28	, Township	19	South, Range	<u> </u>	(W),
Presently authorized point of diversion: (east well of batteny)   One in the SE Quarter of the SW Quarter of the SE Quarter of the SW Quarter of the SE County, Kansas, 3.102 feet North 4.311 feet West of Southeast corner of section. Authorized Rate see geo Authorized Quantity see geo Depth of well -80-not drilled (feet) (DWR use only: Computer ID No. 4 GPS feet North feet West of Southeast corner of section. Authorized Authorized Quantity see geo Depth of well -80-not drilled (feet) (Proposed point of diversion: (Complete only If change is requested) (seat well of battery)	in McPherson	Cou	nty, Kansas, 2,802	feet North _		outheast corne	r of section.
Presently authorized point of diversion: (east well of batteny)   One in the SE Quarter of the SW Quarter of the SE Quarter of the SW Quarter of the SE County, Kansas, 3.102 feet North 4.311 feet West of Southeast corner of section. Authorized Rate see geo Authorized Quantity see geo Depth of well -80-not drilled (feet) (DWR use only: Computer ID No. 4 GPS feet North feet West of Southeast corner of section. Authorized Authorized Quantity see geo Depth of well -80-not drilled (feet) (Proposed point of diversion: (Complete only If change is requested) (seat well of battery)	Proposed Rate	no change	Proposed Quantity	no change	Proposed well depth	(feet)~	80
Presently authorized point of diversion: (east well of battery)   One in the SE Quarter of the SW Quarter of the SE Quarter of the SW Quarter of the SE Quarter of the SW Quarter of twell -80-not drilled (feet) (PWR use only: Computer ID No. 4 GPS feet North Section 28 Township 19 South, Range 1 (W), In McPherson (County, Kansas, 3.102 feet North Section 28 Township 19 South, Range 1 (W), In McPherson County, Kansas, 3.102 feet North 4,561 feet West of Southeast corner of section. Proposed Rate no change Proposed Quantity no change Proposed Well depth (feet) (W) (In McPherson County, Kansas, 3.102 feet North 4,561 feet West of Southeast corner of section. Presently authorized point of diversion: (west well of battery) (N) (In McPherson County, Kansas, 3.102 feet North 4,561 feet West of Southeast corner of section. Presently authorized point of diversion: (west well of battery) (N) (In McPherson County, Kansas, 3.102 feet North 4,561 feet West of Southeast corner of section. Presently authorized point of diversion: (west well of battery) (N) (In McPherson County, Kansas, 3.102 feet North 4,911 feet West of Southeast corner of section. Proposed Rate no change Northerade Quantity see geo Depth of well -80-not drilled (feet) (W), In McPherson County, Kansas, 3.102 feet North 4,911 feet West of Southeast corner of section. Proposed Quanter of the SW Quarter of the NW Quarter of the SW Quarter of the NW Quarter of Section 28 Township 19 South, Range 1 (W), In McPherson County, Kansas, 3.102 feet North 5,161 feet West of Southeast corner of section. Proposed Rate no change Proposed Quantity Northerade Proposed Well depth (feet) -80 (W), In McPherson County, Kansas, Section Feet West of Southeast corner of section. Proposed Rate no change Proposed Quantity Depth of well -80-not drilled (feet) (Eet) (Presently authorized Doint of diversion: (Complete only if	This point is:	Additional Well	☐ Geo Center List o	ther water rigt	nts that will use this point !	none	,
One in the   SE	Timo point to: (_)	TOTAL TOTAL				·····	
One in the SE Quarter of the SW Quarter of the NW Quarter of Section 28 Township 19 South, Range 1 (W), in McPherson County, Kansas, 3,102 feet North 4,311 feet West of Southeast corner of section. Authorized Rate see geo Authorized Quantity see geo Depth of well ∞80-not drilled (feet) [OWR use only: Computer ID No. 4 GPS feet North feet West) Feet West of Southeast corner of section. This point will not be changed SThis point will be changed as follows:  Proposed point of diversion: (Complete only If change is requested) / feast well of battery.  One in the SE Quarter of the SW Quarter of the NW Quarter of Section 28 Township 19 South, Range 1 (W), in McPherson County, Kansas, 3,102 feet North 4,561 feet West of Southeast corner of section. Proposed Rate no change Proposed Quantity no change Proposed well depth (feet) -80  This point is: Additional Well Geo Center List other water rights that will use this point none.  Presently authorized point of diversion: west well of battery.  One in the SW Quarter of the SW Quarter of the NW Quarter of Section 28 Township 19 South, Range 1 (W), in McPherson County, Kansas, 3,102 feet North 4,911 feet West of Southeast corner of section. Authorized Rate see geo Authorized Quantity see geo Depth of well -80-not drilled (feet) [OWR use only: Computer ID No. 5 GPS feet North 4,911 feet West of Southeast corner of section. Authorized Rate see geo Township 19 South, Range 1 (W), in McPherson County, Kansas, 3,102 feet North 4,911 feet West of Southeast corner of section. Authorized Rate see geo Authorized Quantity (South See GPS feet North 4,911 feet West of Southeast corner of section. Authorized Proposed Rate no change Proposed Quarter of the SW Quarter of the NW Quarter of the SW Quarter of			the section of well of	inninnii			
Computer ID No. 4   GPS	Presently author	ized point of c	<u>liversion: (east well of</u>	Daitery			
Computer ID No. 4   GPS	One in the	SE	Quarter of the	SW	Quarter of the	<u>NW</u>	Quarter
Computer ID No. 4   GPS	of Section	28	, Township	19	South, Range	11	(VV),
Computer ID No. 4   GPS	in McPherson	Cou	nty, Kansas, <u>3,102</u>	_ feet North _	4,311 feet West of S	outheast corne	r of section.
Computer   DNo. 4   Computer   DNo. 5   Computer   DNo. 5   Computer   DNo. 6   Comp	I AUDODIZACI KAIA	090 992	AUTHORIZED CARRIEV	SEE UEU	DODGE OF WELL -00-16	ot annoa - Tio	<i>,</i> ,,
This point will not be changed   Sthis point will be changed as follows:   Proposed point of diversion: (Complete only if change is requested) (east well of bettery)	(DWR use only:	Computer ID	No. 4 GP	S	feet North	feet We	est)
Proposed point of diversion: (Complete only if change is requested) (sast well of battery)  One in the SE Quarter of the SW Quarter of the NW Quarter of Section 28 , Township 19 South, Range 1 (W), in McPherson County, Kansas, 3,102 feet North 4,561 feet West of Southeast corner of section. Proposed Rate no change Proposed Quantity no change Proposed well depth (feet) ~80  This point is: □ Additional Welli □ Geo Center List other water rights that will use this point none  Presently authorized point of diversion: (west well of battery)  One in the SW Quarter of Section 28 , Township 19 South, Range 1 (W), in McPherson County, Kansas, 3,102 feet North 4,911 feet West of Southeast corner of section. Authorized Rate see geo Authorized Quantity see geo Depth of well ~80-not drilled (feet) (DWR use only: Computer ID No. 5 GPS feet North 10 feet West)  □ This point will not be changed □ This point will be changed as follows:  Proposed point of diversion: (Complete only if change is requested) (west well of battery)  One in the SW Quarter of the SW Quarter of the NW Quarter of Section 28 Township 19 South, Range 1 (W), in McPherson County, Kansas, 3,102 feet North 5,161 feet West of Southeast corner of section. Proposed Rate no change Proposed Quantity no change Proposed Quantity no change Proposed Quarter of the Geo Center List other water rights that will use this point none  Presently authorized point of diversion:  One in the Quarter of the Quarter of the Quarter of the Quarter of the Geo Center List other water rights that will use this point none  Proposed Rate Authorized Quantity Depth of well (feet) (Edw), in County, Kansas, feet North feet West of Southeast corner of section. Township Geo Center List other water rights that will use this point none  Proposed Rate Authorized Quantity Depth of well (feet) (Edw), in County, Kansas, feet North feet North feet West	This point will no	t be changed	☑This point will be change	ed as follows:	<del></del>		
One in the SE Quarter of the SW Quarter of the NW Quarter of Section 28 Township 19 South, Range 1 (W), in McPherson County, Kansas, 3,102 feet North 4,561 feet West of Southeast corner of section. Proposed Rate no change Proposed Quantity no change Proposed well depth (feet) ~80  Presently authorized point of diversion: (west well of battery)  One in the SW Quarter of the SW Quarter of the SW Quarter of the SW Quarter of Section 28 Township 19 South, Range 1 (W), in McPherson County, Kansas, 3,102 feet North 4,911 feet West of Southeast corner of section. Authorized Rate see geo Authorized Quantity see geo Depth of well ~80-not drilled (feet) (DWR use only: Computer ID No. 5 GPS feet North 4,911 feet West of Southeast corner of section. Proposed point of diversion: (Complete only if change is requested) [west well of battery)  One in the SW Quarter of the SW Quarter of the SW Quarter of the NW Quarter of Section 28 Township 19 South, Range 1 (W), in McPherson County, Kansas, 3,102 feet North 5,161 feet West of Southeast corner of section. Proposed Rate no change Proposed Quantity no change Proposed Guantity no change Proposed Idepth (feet) ~80  Presently authorized point of diversion: Geocenter List other water rights that will use this point none  Presently authorized point of diversion: Geocenter List other water rights that will use this point none  Presently authorized point of diversion: Geocenter List other water rights that will use this point none  Presently authorized Rate Quarter of the Quarter of the Quarter of the Get West of Southeast corner of section. Township Get North feet West of Southeast corner of section. One in the Quarter of the Quarter of the Quarter of the Get West of Southeast corner of section. Township Feet West of Southeast corner of section. One in the Get West of Southeast corner of section. Township Feet North Feet West of Southeast corner of section. Proposed Point of diversion: Complete only if change is requested)    Proposed Rate	·				(Nather) (Nathery)		
Proposed Rate   No change   Proposed Quantity   No Unange   Proposed Well of battery	Proposed point of	or diversion: (	Complete only it chang	le la lequeace	O of the	NBA/	Quarter
Proposed Rate   no change   Proposed Quantity   This point is:   Additional Well   Geo Center List other water rights that will use this point none	One in the	SE	Quarter of the	SW	Quarter of the	MAA	Quanei
Proposed Rate   no change   Proposed Quantity   This point is:   Additional Well   Geo Center List other water rights that will use this point none	of Section	28	, Township	19	South, Range	<u>1</u>	(VV),
Proposed Rate   no change   Proposed Quantity   This point is:   Additional Well   Geo Center List other water rights that will use this point none	in McPherson	Cou	nty, Kansas, <u>3,102     </u>	_ feet North _	4,561 feet West of S	outheast corne	r of section.
Presently authorized point of diversion: (west well of battery)   Cone in the SW Quarter of the SW Quarter of the SW Quarter of Section 28 , Township 19 South, Range 1 (W), in McPherson County, Kansas, 3,102 feet North 4,911 feet West of Southeast corner of section. Authorized Rate see geo Authorized Quantity see geo Depth of well ~80-not drilled (feet) (DWR use only: Computer ID No. 6 GPS feet North feet North feet West)   This point of diversion: (Complete only if change is requested) (west well of battery)   One in the SW Quarter of the SW Quarter of the NW Quarter of Section 28 , Township 19 South, Range 1 (W), in McPherson County, Kansas, 3,102 feet North 5,161 feet West of Southeast corner of section. Proposed Rate no change Proposed Quantity no change Proposed well depth (feet) ~80 This point is: Additional Weil Geo Center List other water rights that will use this point none	L Proposed Rate	no change	Proposeo Quantity	no change	Liobosea Meli gebui	(1001)	
Presently authorized point of diversion:   West well of battery	This point is:	Additional Well	☐ Geo Center List o	ther water righ	nts that will use this point i	none	
One in the SW Quarter of the SW Quarter of the NW Quarter of Section 28 . Township 19 . South, Range 1 . (W), in McPherson County, Kansas, 3,102 feet North 4,911 feet West of Southeast corner of section. Authorized Rate see geo Authorized Quantity see geo Depth of well ~80-not drilled (feet) (DWR use only: Computer ID No. 5 GPS feet North feet North feet West)    This point will not be changed   This point will be changed as follows:	<u></u>						
One in the SW Quarter of the SW Quarter of the NW Quarter of Section 28 . Township 19 . South, Range 1 . (W), in McPherson County, Kansas, 3,102 feet North 4,911 feet West of Southeast corner of section. Authorized Rate see geo Authorized Quantity see geo Depth of well ~80-not drilled (feet) (DWR use only: Computer ID No. 5 GPS feet North feet North feet West)    This point will not be changed   This point will be changed as follows:	Procently author	ized point of c	liversion: (west well o	f battery)	· · · · · · · · · · · · · · · · · · ·		
of Section 28	1 TOSCIALLY GRADIOI	CIA	Overtor of the	CIM	Quarter of the	MAI	Quarter
in McPherson County, Kansas, 3,102 feet North 4,911 feet west of Southeast corner of section.  Authorized Rate see geo Authorized Quantity see geo Depth of well ~80-not drilled (feet) (feet) feet West)  This point will not be changed This point will be changed as follows:  Proposed point of diversion: (Complete only if change is requested) (west well of battery)  One in the SW Quarter of the SW Quarter of the NW Quarter of Section 28 Township 19 South, Range 1 (W), in McPherson County, Kansas, 3,102 feet North 5,161 feet West of Southeast corner of section. Proposed Rate no change Proposed Quantity no change Proposed well depth (feet) ~80  This point is: Additional Well Geo Center List other water rights that will use this point none  Presently authorized point of diversion:  One in the Quarter of the Quarter of the Get West of Southeast corner of section. Township South, Range (E/W), in County, Kansas, feet North feet West of Southeast corner of section. Authorized Rate Authorized Quantity Depth of well (feet) (feet) (DWR use only: Computer ID No. GPS feet North feet West of Southeast corner of section. This point will not be changed This point will be changed as follows:  Proposed point of diversion: (Complete only if change is requested)  Proposed point of diversion: (Complete only if change is requested)  Proposed Rate Quarter of the Quarter of the Quarter of the Quarter of South, Range (E/W), in Goutheast corner of section. Township South, Range (E/W), in Goutheast corner of section. Township South, Range (E/W), in Goutheast corner of section. Township South, Range (E/W), in Goutheast corner of section. Township South, Range (E/W), in Goutheast corner of section. Township South, Range (E/W), in Goutheast corner of section. Township South, Range (E/W), in Goutheast corner of section. Township South, Range (E/W), in Goutheast corner of section. Township South, Range (E/W), in Goutheast corner of section.	One in the	577	Quarter of the	40	Couth Panas	1	QUARTOR
Authorized Rate see geo Authorized Quantity see geo Depth of well ~80-not drilled (feet) (DWR use only: Computer ID No. 5 GPS feet North feet West)    This point will not be changed   This point will be changed as follows:    Proposed point of diversion: (Complete only if change is requested) (west well of battery)   One in the	of Section	28	, rownship	fact North	4 011 foot West of S	outhonet corne	r of section
CDWR use only: Computer ID No. 5   GPS   feet North   feet West	in McPherson	Cou	nty, Kansas. <u>3,102</u>	_ teet North _	7,911 leet vvest of 3	ot drilled /for	1 01 3600011.
This point will not be changed   This point will be changed as follows:   Proposed point of diversion: (Complete only if change is requested)   (west well of battery)	Authorized Rate _	see geo	Authorized Quantity _	see geo	Deput of well <u>~oo-ni</u>	os urilleu (166	3t/ .c#\
Proposed point of diversion: (Complete only if change is requested) (west well of battery)  One in the SW Quarter of the SW Quarter of the NW Quarter of Section 28 , Township 19 South, Range 1 (W), in McPherson County, Kansas, 3,102 feet North 5,161 feet West of Southeast corner of section. Proposed Rate no change Proposed Quantity no change Proposed well depth (feet) ~80	(DWR use only:	Computer in i	NO. 5 GF	o	reet North	IGG! AAG	·3()
One in the SW Quarter of the SW Quarter of the NW Quarter of Section 28 , Township 19 South, Range 1 (W), in McPherson County, Kansas, 3,102 feet North 5,161 feet West of Southeast corner of section. Proposed Rate no change Proposed Quantity no change Proposed well depth (feet) ~80 This point is: Additional Well Geo Center List other water rights that will use this point none    Presently authorized point of diversion:	1						
One in the SW Quarter of the SW Quarter of the NW Quarter of Section 28 , Township 19 South, Range 1 (W), in McPherson County, Kansas, 3,102 feet North 5,161 feet West of Southeast corner of section. Proposed Rate no change Proposed Quantity no change Proposed well depth (feet) ~80 This point is: Additional Well Geo Center List other water rights that will use this point none    Presently authorized point of diversion:	Proposed point of	of diversion: (	Complete only if chang	<u>ie is requeste</u>	d) (west well of battery	)	
of Section 28 , Township 19 South, Range 1 (W), in McPherson County, Kansas, 3,102 feet North 5,161 feet West of Southeast corner of section. Proposed Rate no change Proposed Quantity no change Proposed well depth (feet) ~80 This point is: Additional Well Geo Center List other water rights that will use this point none  Presently authorized point of diversion: One in the Quarter of the Quarter of the Quarter of Section Township South, Range (E/W), in County, Kansas, feet North feet West of Southeast corner of section. Authorized Rate Authorized Quantity Depth of well (feet) (feet) (DWR use only: Computer ID No. GPS feet North feet North feet West)  This point will not be changed This point will be changed as follows:  Proposed point of diversion: (Complete only if change is requested)  Proposed Proposed Quarter of the Quarter of the Quarter of Section Township South, Range (E/W), in County, Kansas, feet North feet West of Southeast corner of section.  Proposed Water of Section Southeast corner of Section Feet West of Southeast corner of Section Proposed Quantity Proposed well depth (feet)	On a la th a	CIM	Quarter of the	NAS	Quarter of the	NW	Quarter
Proposed Rate no change Proposed Quantity no change Proposed well depth (reet)   This point is: Additional Well Geo Center List other water rights that will use this point none  Presently authorized point of diversion: One in the Quarter of the Quarter of the Quarter of Section , Township South, Range (E/W), in County, Kansas, feet North feet West of Southeast corner of section. Authorized Rate Authorized Quantity Depth of well (feet) (DWR use only: Computer ID No. GPS feet North feet West)  This point will not be changed This point will be changed as follows:  Proposed point of diversion: (Complete only if change is requested)  Quarter of the Quarter of the Quarter of Section , Township South, Range (E/W), in County, Kansas, feet North feet West of Southeast corner of section.  Proposed Rate Proposed Quantity Proposed well depth (feet)	of Section	28	Township	19	South, Range	1	(W),
Proposed Rate no change Proposed Quantity no change Proposed well depth (reet)   This point is: Additional Well Geo Center List other water rights that will use this point none  Presently authorized point of diversion: One in the Quarter of the Quarter of the Quarter of Section , Township South, Range (E/W), in County, Kansas, feet North feet West of Southeast corner of section. Authorized Rate Authorized Quantity Depth of well (feet) (DWR use only: Computer ID No. GPS feet North feet West)  This point will not be changed This point will be changed as follows:  Proposed point of diversion: (Complete only if change is requested)  Quarter of the Quarter of the Quarter of Section , Township South, Range (E/W), in County, Kansas, feet North feet West of Southeast corner of section.  Proposed Rate Proposed Quantity Proposed well depth (feet)	in McDharson	Cou	nty Kansas 3 102	feet North	5.161 feet West of S	outheast corne	r of section.
Presently authorized point of diversion:  One in the Quarter of the Quarter of the Quarter of Section, Township South, Range (E/W), in County, Kansas, feet North feet West of Southeast corner of section.  Authorized Rate Authorized Quantity Depth of well (feet) (DWR use only: Computer ID No GPS feet North feet West)  This point will not be changed This point will be changed as follows:  Proposed point of diversion: (Complete only if change is requested)  Come in the Quarter of the Quarter of the Quarter of Section, Township South, Range (E/W), in County, Kansas, feet North feet West of Southeast corner of section.  Proposed Rate Proposed Quantity Proposed well depth (feet)	Dranged Pate	no change	Proposed Quantity	no change	Proposed well depth	(feet) ~	80 .
Presently authorized point of diversion:  One in the Quarter of the Quarter of the Quarter of Section, Township South, Range (E/W), in County, Kansas, feet North feet West of Southeast corner of section.  Authorized Rate Authorized Quantity Depth of well (feet) (DWR use only: Computer ID No GPS feet North feet West)  This point will not be changed This point will be changed as follows:  Proposed point of diversion: (Complete only if change is requested)  Come in the Quarter of the Quarter of the Quarter of Section, Township South, Range (E/W), in County, Kansas, feet North feet West of Southeast corner of section.  Proposed Rate Proposed Quantity Proposed well depth (feet)	This point is:	Additional Well	1 Toposca addritity	ther water righ	nts that will use this point i	none	
One in theQuarter of theQuarter of theQuarter of Section, TownshipSouth, Range(E/W), inCounty, Kansas, feet North feet West of Southeast corner of section.  Authorized Rate Authorized Quantity Depth of well(feet) (feet) (pWR use only: Computer ID No GPS feet North	This point is.	Additional vven	Oco Ocinici List o	and water rigi	to that the document		
One in the Quarter of the Quarter of the Quarter of the Quarter of Section, Township South, Range (E/W), in County, Kansas, feet North feet West of Southeast corner of section.  Authorized Rate Authorized Quantity Depth of well (feet)  (DWR use only: Computer ID No GPS feet North feet West)  This point will not be changed This point will be changed as follows:  Proposed point of diversion: (Complete only if change is requested)  Proposed point of diversion: (Complete only if change is requested)  Quarter of the Quarter of the Quarter of Section, Township South, Range (E/W), in County, Kansas, feet North feet West of Southeast corner of section.  Proposed Rate Proposed Quantity Proposed well depth (feet)							
This point will not be changedThis point will be changed as follows:  Proposed point of diversion: (Complete only if change is requested)    One in the Quarter of the Quarter of the Quarter of Section, Township South, Range (E/W), in County, Kansas, feet North feet West of Southeast corner of section.    Proposed Rate	Presently author	ized point of c	<u>liversion:</u>				
This point will not be changedThis point will be changed as follows:  Proposed point of diversion: (Complete only if change is requested)    One in the Quarter of the Quarter of the Quarter of Section, Township South, Range (E/W), in County, Kansas, feet North feet West of Southeast corner of section.    Proposed Rate	One in the		Quarter of the		Quarter of the		Quarter
This point will not be changed	of Section		. Township		South, Range		(E/W),
This point will not be changed	in .	Cou	ntv Kansas	feet North	feet West of S	outheast corne	r of section.
This point will not be changed	Authorized Rate		Authorized Quantity		Depth of well	(fee	et)
This point will not be changedThis point will be changed as follows:  Proposed point of diversion: (Complete only if change is requested)    One in the Quarter of the Quarter of the Quarter of Section, Township South, Range (E/W), in County, Kansas, feet North feet West of Southeast corner of section.    Proposed Rate	/DWR use only	Computer ID I	GP	S	feet North	feet We	est)
Proposed point of diversion: (Complete only if change is requested)    Complete only if change is requested	The state of the	A to a learner of	This point will be above	vi se followe:			•
Quarter of the Quarter of the Quarter of the Quarter of the CE/W), of Section Township South, Range (E/W), in County, Kansas, feet North feet West of Southeast corner of section.    Proposed Rate Proposed Quantity Proposed well depth (feet)		_					
Quarter of the Quarter of the Quarter of the Quarter of the CE/W), of Section Township South, Range (E/W), in County, Kansas, feet North feet West of Southeast corner of section.    Proposed Rate Proposed Quantity Proposed well depth (feet)	Proposed point of	of diversion: (	Complete only if chang	<u>je is requeste</u>	<u>:d)</u>		
of Section, Township South, Range (E/W), in County, Kansas, feet North feet West of Southeast corner of section.	Digme in the		Quarter of the		Quarter of the		Quarter
in County, Kansas, feet North feet West of Southeast corner of section.    Proposed Rate Proposed Quantity Proposed well depth (feet)    This point is:   Additional Well     Geo Center   list other water rights that will use this point	The Section		Township		South, Range		(E/W),
Proposed Rate	in October	Cou	ntv. Kansas	feet North	feet West of S	outheast corne	r of section.
This point is: Additional Well   Geo Center   List other water rights that will use this point	Drankean Date		Proposed Quantily		Proposed well depth	(feet)	,
THE TIME IS THE CONTROL OF THE TRANSPORT OF THE LAST OFFICE WORLD IN THE TRANSPORT OF THE WORLD WITH A PARTY OF THE PARTY	The interest in the	Additional Well	Geo Center List o	ther water righ	its that will use this point	· /	

14. If t	he proposed groundwater point of diversion is 300 or fewer feet fro	om existing	g point of div	version, complete	e the following:	
(a)	Does the undersigned represent all owners of the currently auth  ⊠ Yes ☐ No (If no, all owners must sign this appli	orized plac cation.)	e(s) of use	identified in this	application?	
	Will the ownership interest of any owner of the currently author affected if this application is approved as requested?  ☐ Yes ☑ No (If yes, all owners must sign this application)	ication.)				
(c)	If this application is not approved expeditiously, will there be sut ⊠ Yes □ No (If no, all owners must sign this appli	stantial da cation.)	image to pro	operly, public he	alth or safety?	
or a ch	pplication proposes a surface water change in point of diversion, a ange in place of use, the application must be signed by all owners attach notarized statement authorizing representation).	groundwa of the cur	ater change rently autho	in point of divers orized place of us	sion greater than 300 fee ie, or their duly authorize	it.
age at their t	by verify, being first duly sworn upon my oath or affirm nd the owner, the spouse of the owner, or a duly author behalf, in regard to the water right(s) to which this app ined in this application are true, correct and complete.	ized age dication	nt of the o pertains.	wner(s) to ma I further verif	y that the statement	S
Dated	al <u>Canton</u> , Kansas, this	14	_ day of	July	, 20 <u>//</u> .	
	al Canton , Kansas, this  (Owner)  Arlen Becker (Please Print)		Do	a Be	che	
	(Owner)			(Spouse)		
/	Arlen Becker		Non	a Becke	2 /-	
	(Please Print)			(Please Print)		
	(Owner)			(Spouse)		
	(Please Print)			(Please Print)		
	(Owner)			(Spouse)		
	(Please Print)			(Please Print)		
	of Kansas of Mc Pherson					
l he	reby certify that the foregoing application was signed in m	y presend	e and swe	orn to before r	ne this <u>/</u> day of	
-0	. 20,00	Bl	il H.	Surlit	Land of the second	
Му Со	mmission Expires 3-27-/7			Notary Public	MOTARY PUBLIC	e e
accurat	COMPLETE APPLICATIONS WILL BE PROCESSED. To be complete, all e information; maps, if necessary, must be included; signatures of all the a propriate fee must be paid.	of the applippropriate of	cable portion owners' must	De an <del>mon wano a</del>	Tomera Mod Lung Grom	1
	FEE SCHEDI	<u>ILE</u>				
Each a	application to change the place of use or the point of diversion und	er this sec	tion shall be	accompanied by	y the application fee set	
forth ir	the schedule below: Make checks payable to: Kansas Departm (1) Application to change a point of diversion 300 feet or less (2) Application to change a point of diversion more than 300 fee (3) Application to change the place of use					
RE	CEIVED				•	

JUL 18 2016

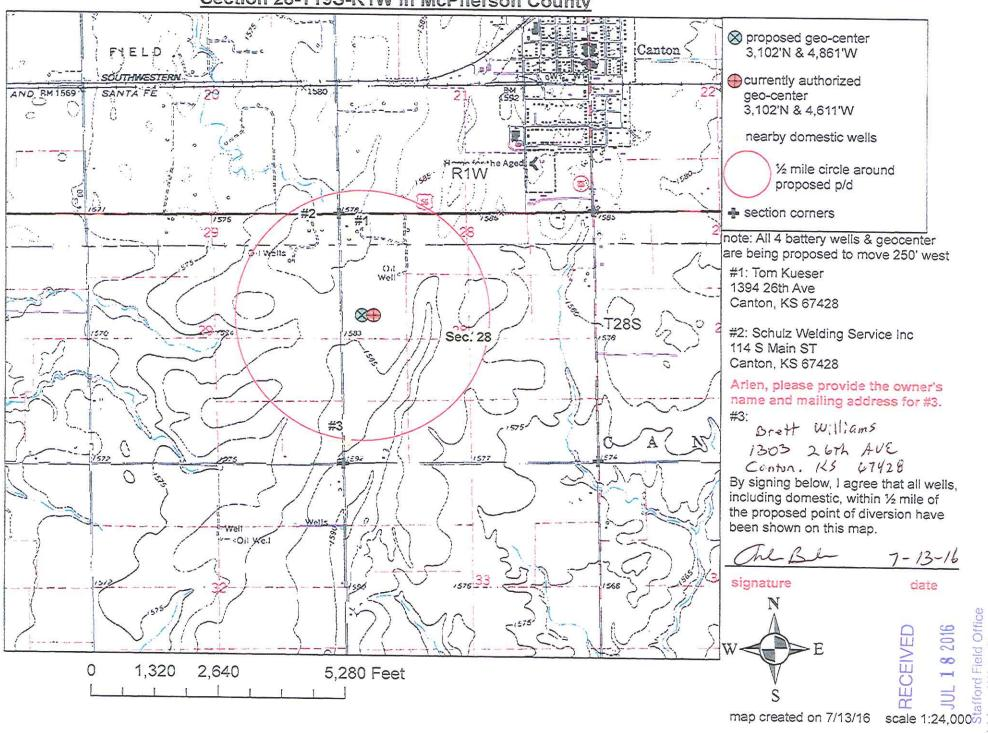
Page 3

# SUMMARY ORDER APPROVING APPLICATION FOR CHANGE AND IMPOSING CONDITIONS

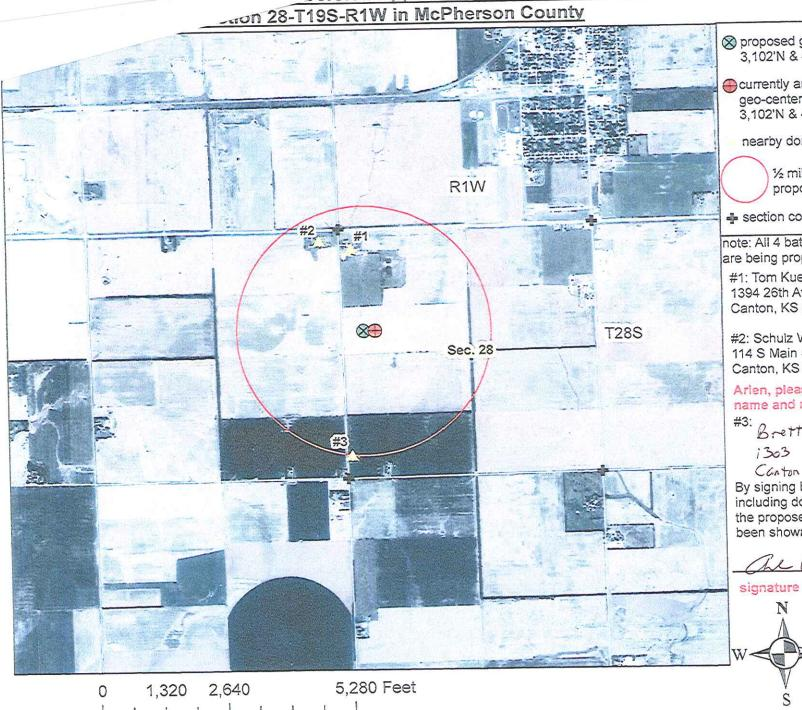
pro K.A	visions of the Kansas Water Appropriation Law K.S.A. 82a-	a-708b, as amended, and K.A.R. 5-14-3 and other applicable 701 et. seq., and rules and regulations promulgated thereunder, ressly contained herein, this Summary Order does not change the
1,	A change application was received on July 18 20 diversion authorized under the above-referenced file number	requesting that the place of use and / or point of be changed as described in the application.
2.		uthorized place(s) of use shall be located substantially as shown
3.	The change in point of diversion shall not impair existing right previously authorized. The point of diversion authorized by tradius of the authorized point(s) of diversion.	nts and shall be limited to the same source or sources of water as his summary order shall be located within a 50 foot le Not Applicable
4.	The point(s) of diversion authorized herein shall not actually authorized point(s) of diversion.	be located more than 300 feet from the previously t Applicable
5.	As required by K.A.R. 5-3-5d, if the works for diversion is a tube or other device suitable for making water level measure with K.A.R. 5-6-13.   ☐ Applicable ☐ Not Applicable	well with a diversion rate of 100 gallons per minute or more, a ements shall be installed, operated and maintained in accordance
6.	December 31, 2016, or before the first use of water, whiche and maintained in accordance with K.A.R. 5-1-4 through 5-1 3-5e, the owner shall maintain records and report the readir annually to the Chief Engineer by March 1 following the end  ☐ Not Applicable	
7.	Installation of the works for diversion of water shall be authorized extension of time. By March 1, 2017 the applicant diversion has been completed, on the form provided by the C Applicable ☐ Not Applicable	e completed on or before December 31, 2016, or within any nt shall notify the Chief Engineer that construction of the works for Chief Engineer, as required by K.A.R. 5-8-4e.
8.	The completed well log shall be submitted with the requi	ired notice. 🛭 Applicable 🔲 Not Applicable
9.	with an in-line automatic quick-closing check valve capable	foreign substance will be injected into the water shall be equipped e of preventing pollution of the source of the water supply. The accordance with K.A.R. 5-3-5c. ⊠ Applicable ☐ Not Applicable
	Additional Conditions are attached.	
11.	water appropriated under the above-referenced file numbe limitations, as amended and/or supplemented by this Summan appropriation Law and the Rules and Regulations promule	.R. 5-5-14, all of the owners of the authorized place(s) of use of are responsible for compliance with its terms, conditions and mary Order, and with applicable provisions of the <i>Kansas Water</i> gated thereunder. Failure to comply with these provisions may ended, and/or the suspension or revocation and dismissal of the sauthorized by law.
:	Administrative Appeal and Effective Date of Order	FOR OFFICE USE ONLY
Υοι	have the right to a hearing in accordance with K.A.R. 5-14-3	APPLICATION APPROVED AND SUMMARY ORDER ISSUED
	ore this Summary Order becomes final action of the Kansas partment of Agriculture. Any request for a hearing must be	
filed	with the Chief Engineer, Division of Water Resources, insas Department of Agriculture, 1320 Research Park	By: All Lenteron
Driv	ve, Topeka, Kansas 66502, within 15 days after the date wn on the Certificate of Service attached hereto. If a hearing	Oaly Authorized Designee of the Chief Engineer
is n	ot requested in accordance with K.A.R. 5-14-3, this Summary er will become effective on the 15 <sup>th</sup> day after the date shown	(Print Name): <u>Jett Lateman</u> Division of Water Resources - Kansas Department of Agriculture
on t	he Certificate of Service.	Date of Issuance: 7/27/16
	For Use by Register of Deeds	State of Kansas )
		County of Star Porch ) SS
		Acknowledged before me on 1/12/11/0
		by the antennag.
		Signature: / MULW WILLIAM Public
		JESSICA ENGELBRECHT My Appointment Expires
RE	CEIVED	My commission expires:  My commission expires:
.11.11_	1 8 2016	(Notary Seal)

DWR 1-121 (Revised 06/16/2014) Stafford Held Office Division of Water Resources

# Change in Point of Diversion Application Map, File No. 49,485 Section 28-T19S-R1W in McPherson County



# rsion Application Map, File No. 49,485



proposed geo-center 3,102'N & 4,861'W

-currently authorized geo-center 3,102'N & 4,611'W

nearby domestic wells

1/2 mile circle around proposed p/d

section corners

note: All 4 battery wells & geocenter are being proposed to move 250' west

#1: Tom Kueser 1394 26th Ave Canton, KS 67428

#2: Schulz Welding Service Inc 114 S Main ST Canton, KS 67428

Arlen, please provide the owner's name and mailing address for #3.

Brett Williams 1303 26+1 AVE Canton , 125 67428

By signing below, I agree that all wells, including domestic, within 1/2 mile of the proposed point of diversion have been shown on this map.

date

signature

Stafford Field Office

# KANSAS DEPARTMENT OF AGRICULTURE **Division of Water Resources** <u>MEMORANDUM</u>

TO:

Files

**DATE:** July 19, 2016

FROM:

Elizabeth K Fitch

**RE:** Water Appropriation, File No.

49485

Arlen Becker has filed an application for approval to change the authorized point of diversion under File No. 49485 on behalf of Arlen R & Nona G Becker. This file is for irrigation use in the Little Arkansas River Basin and there are no overlaps.

The referenced water right does not appear abandoned as per K.S.A. 82a-718. This file was approved on February 1, 2016 and a notice of completion has not yet been filed. The current completion deadline is December 31, 2017.

File No. 49485 authorizes a battery of three wells in the Northwest Quarter of Section 28, Township 19 South, Range 1 West, McPherson County, Kansas. The owner was concerned that the location where he wants to drill the wells was far enough off that the geographic center would be more than 300 feet from the authorized location.

The proposed geographic center is located 3,102 feet North and 4,861 feet West of the southeast corner of Section 28. This is a move of approximately 250 feet west of the authorized geographic center location of 3,102 feet North and 4,611 feet West of the southeast corner of the same section.

The proposed well location appears to meet K.A.R. 5-25-2 Well spacing to other nearby wells. WRIS and the application map indicate there are no irrigation wells besides the wells permitted by File No. 49485 and three (3) domestic wells within one-half mile of the proposed well. Because the proposed move is less than 300 feet, no notification letters were sent.

The same local source of supply will not change, which appears to be Undifferentiated Kansan/Nebraskan (180) based on available information. Because the file has not yet been formally completed, a safe-yield was run at the proposed location. The safe yield indicates that there are 33 acre-feet available at the proposed location in addition to the quantity that is already permitted for File No. 49485.

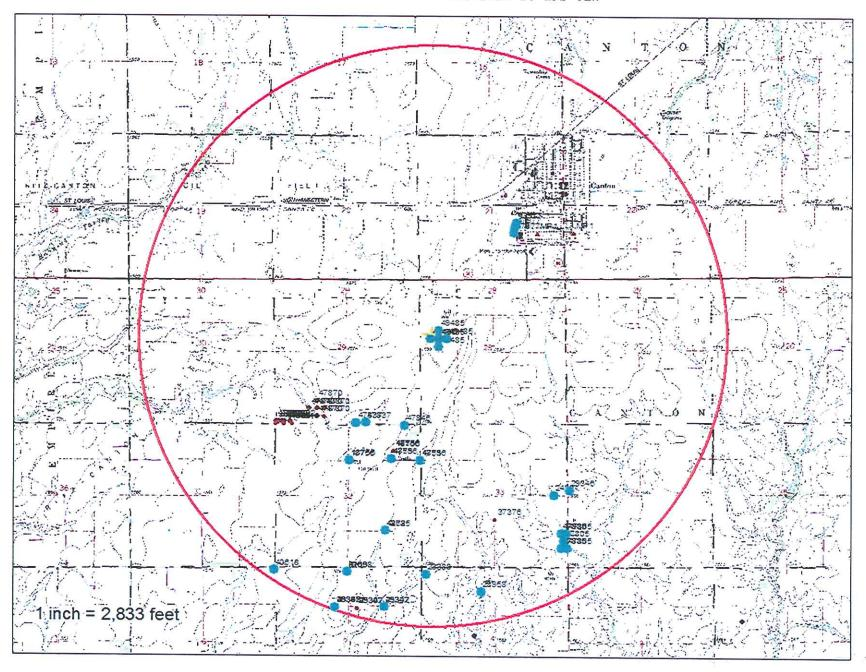
The file is not located in a groundwater management district.

A water flow meter is required. A check valve is required if any chemical or foreign substance is injected into the water through the diversion works.

Based on the above discussion, that the change is reasonable, that impairment to existing water rights is unlikely and that no change in the local source of supply will occur, it has been recommended that the referenced application be approved.

Elizabeth K. Fitch **Environmental Scientist** 

### Safe Yield Report Sheet Proposed Water Right Application Point of Diversion in NESWSWNW 28-19S-01W



## Analysis Results

\_\_\_\_\_\_

The selected PD is in an area to new appropriations. The safe yield, based on the variables listed below is 1,427.46 AF. Total prior appropriation in the circle is 1,394.17 AF. Total quantity of water available for appropriation is 33.28 AF.

Meets S.V. at P.P.
New location S.V.

### Safe Yield Variables

The area used for the analysis is set at 8,042 acres. Potential annual recharge of the area is estimated to be 2.84 inches. The percent of recharge available for appropriation is 75%.

Authorized Quantity values are as of 18-JUL-2016 and are based on Appropriated and Vested ground water right and possible stream nodes for GMD #2. Domestic, Term and Temporary water rights have been excluded.

There are 19 water right(s) and 28 point(s) of diversion within the circle.

File	Number		Use	ST	SR	Q4	Q3	Q2	Q1	FeetN	FeetW	Sec	Twp	Rng	ID	Qind	Auth_Quant	Add_Quant	Tacres	Nacres
		~ ~~ ~~																		
A	4306									5230	2680	05		01W	1	WR		90.00	120.00	120.00
A	4753	00						SE		0	0	32		01W	1	WR	178.92	178.92		
Same			MUN				SW	NE		4089	1117	32		01W	6	WR				
A	4872				_			NC		1320	1330	32		01W	3	WR	140.00	140.00	136.00	136.00
A	18756						NM	SW		3879	2622	32		OlW	7	WR	126.04	49.00		
A	23388							N2		5200	5200	04	-	01W	2	WR.	79.00	79.00	83.52	83.52
A	24901						NE	NE	SE	2600	500	33	19	01W	1	WR	24.00	24.00	42.00	42.00
A	28958				_					4550	3200	04		01W	3	PD	41.00	41.00	72.90	72.90
A	29346				_		SW	SW	NW	2800	5200	34	19	01W	1	WR	16.00	16.00	42.00	0.00
A	29347							NC	NE	3900	1190	05			4	WR	110.00	110.00	157.80	157.80
A	31698	00	IRR	NK	G					5230	2680	05	20	01W	1	WR	111.00	69.00	79.00	5.00
A	40618	00	IRR	NK	G					5280	112	06	20	01W	2	WR	88.00	88.00	77.40	77.40
A	42685				-			NC		1320	1330	32	19	OlW	- 3	WR	42.00	42.00	136.00	0.00
Α	45302	00	IRR	NK	G			NC	ΝE	3900	1190	05	20	OlW	4	WR	145.75	34.75	157.80	0.00
Α	46385	00	IRR	NK	G					3938	3111	05	20	OlW	3	WR	50.00	50.00	157.80	0.00
A	47805	00	IRR	KΕ	G		NE	se	SE	950	150	33	19	01W	3	WR	156.00	156.00	120.00	120.00
Same			IRR	KE	G		NE	SE	SE	1220	250	33	19	01W	4	WR				
Same			IRR	ΚE	G		NE	SE	SE	1220	50	33	19	01W	5	WR				
Same			IRR	ΚE	G		NE	SE	SE	680	50	33	19	01W	6	WR				
Same			IRR	KE	G		NE	SE	SE	680	250	33	19	01W	7	WR				
A.	47837	00	IRR	LO	G		SW	SW	SE	75	2000	29	19	01W	5	WR	75.00	75.00	63.00	63.00
Same			IRR	LO	G		SW	SW	SE	50	2100	29	19	01W	15	WR				
A	47846	00	IRR	KE	G		NE	NE	NE	5195	580	32	19	01W	8	WR	15.00	15.00	16.00	16.00
A	47977	00	IRR	KE	G		SE	NW	SE	1862	1802	21	19	01W	2	WR	6.50	6.50	5.00	5.00
Same			IRR	ΚE	G		NE	NW	SE	2052	1766	21	19	01W	3	WR				
Same			IRR	KE	G		SW	NW	SE	1672	1838	21	19	01W	4	WR				
A	49485	00	IRR	GY	G		SE	SW	NW	3102	4611	28	19	01W	1	WR	130.00	130.00	100.00	100.00
Same	-		IRR	GY	G		NE	SW	NW	3402	4611	28	19	01W	2	WR				
Same			IRR	GY	G		SE	SW	NW	2802	4611	28	19	01W	3	WR				
Same			IRR	GY	G		SE	SW	NW	3102	4311	28	19	OlW	4	WR				
Same			IRR	GY	G		SW	SW	NW	3102	4911	28	19	01W	5	WR				
			====		===		===								====				======	