NOTICE

This scan only represents the application as filed. The information contained herein meets the requirements of K.A.R. 5-3-1 or K.A.R. 5-5-1, and has been found acceptable for filing in the office of the Chief Engineer. The application should not be considered to be a complete application as per K.A.R. 5-3-1b or K.A.R. 5-5-2a.



Water Resources Received

FEB 18 2020 1:59 KS Dept Of Agriculture

KANSAS DEPARTMENT OF AGRICULTURE

Mike Beam, Secretary of Agriculture

DIVISION OF WATER RESOURCES

David W. Barfield, Chief Engineer

File Number	<u>50347 </u>
This item to be complete	d by the Division of Water Resources

APPLICATION FOR PERMIT TO APPROPRIATE WATER FOR BENEFICIAL USE

Filing Fee Must Accompany the Application (Please refer to Fee Schedule attached to this application form.)

To the Chief Engineer of the Division of Water Resources, Kansas Department of Agriculture, 1320 Research Park Drive, Manhattan, Kansas 66502:

	Address: 288 NE 90 th Av		Ctata I/C	Zin Codo 67570
	City: Stafford		State <u>KS</u>	_ Zip Code <u>67578</u>
	Telephone Number: (620	<u>)</u>) <u>546-5068</u>		
2.	The source of water is:	☐ surface water in ——	/ot	ream)
	OR	☑ groundwater in <u>Nort</u>	h Fork Ninnescah	ge basin)
	when water is released fro	om storage for use by wate e date we receive your app	r assurance district membe	may be subject to administration ers. If your application is subject he appropriate form to complete
3.	The maximum quantity of	water desired is 15	acre-feet OR	gallons per calendar year,
	to be diverted at a maxim	um rate of 400	allons per minute OR <u></u>	cubic feet per second.
		er under that priority number		rate of diversion and maximum Please be certain your requested
		n and maximum quantity onent with the Division of Wa		id reasonable for your proposed
4.	project and are in agreem		ater Resources' requireme	id reasonable for your proposed
4.	project and are in agreem	nent with the Division of Wa	ater Resources' requireme	id reasonable for your proposed
4.	project and are in agreem The water is intended to I	nent with the Division of Wa	ater Resources' requireme	nd reasonable for your proposed ents.
4.	project and are in agreem The water is intended to I (a) ☐ Artificial Recharge	nent with the Division of Wa ne appropriated for (Check to (b) ⊠ Irrigation	ater Resources' requireme use intended): (c) □ Recreational	nd reasonable for your proposed ents. (d) □ Water Power (h) □ Sediment Control
4.	project and are in agreem The water is intended to I (a) □ Artificial Recharge (e) □ Industrial	nent with the Division of Wa De appropriated for (Check of (b) ⊠ Irrigation (f) □ Municipal (j) □ Dewatering	ater Resources' requirementuse intended): (c) □ Recreational (g) □ Stockwatering (k) □ Hydraulic Dredgi	nd reasonable for your proposed ents. (d) □ Water Power (h) □ Sediment Control

5.	The location of the proposed wells, pump sites or other		1320 ft. N
	REQUEST 60 DAYS TO LOCATE WELL SITE	Placeholder	3960 Ft.W
	Note: For the application to be accepted, the point of acre tract, unless you specifically request a 60 specifically described, minimal legal quarter se	day period of time in v NC 5W /4	Sect.7
	(A) One in the quarter of the quarter of	110	j, Stafford,
	as being near a point feet North and		۱
	Township <u>24</u> South, Range <u>11</u> West, <u>Stafford</u> Co		
	(B) One in the <u></u> quarter of the <u></u> quarter of the <u></u> qu	arter of Section <u></u> , more particularly descr	ibed as being
	near a point feet North and feet West of the	Southeast corner of said section, in Town	ship <u></u> South,
	Range East/West (circle one),	Co	unty, Kansas.
	(C) One in the <u></u> quarter of the <u></u> quarter of the <u></u> qu	arter of Section <u></u> , more particularly descr	ribed as being
	near a point feet North and feet West of the	Southeast corner of said section, in Town	ship <u></u> South,
	Range East/West (circle one),	Co	unty, Kansas.
	(D) One in the <u></u> quarter of the <u></u> quarter of the <u></u> qu	arter of Section <u></u> , more particularly descr	ribed as being
	Range <u></u> East/West (circle one), <u></u>	Co	unty, Kansas.
	If the source of supply is groundwater, a separate app wells, except that a single application may include up to the same local source of supply which do not exceed a	o four wells within a circle with a quarter (1/4	i) mile radius in
	A battery of wells is defined as two or more wells connected four wells in the same local source of supply within a 3 not to exceed a total maximum diversion rate of 800 g distribution system.	00 foot radius circle which are being opera	ited by pumps
6.	The owner of the point of diversion, if other than the a	oplicant is (please print):	
	The Meschberger Trust, 288 NE 90th Avenue, Stafford	, KS 67578, (620) 234-5666 d telephone number)	
		telephone number)	
	(name, address an	d telephone number)	
	You must provide evidence of legal access to, or con landowner's authorized representative. Provide a copy with this application. In lieu thereof, you may sign the	of a recorded deed, lease, easement or ot	
	I have legal access to, or control of, the point of landowner or the landowner's authorized repress foregoing is true and correct. Executed on	entative. I declare under penalty of perjury	
	The applicant provide the province information or	Applicant's Signature	ha landawnar
٠	The applicant must provide the required information or Failure to complete this portion of the application will cabe returned to the applicant.		
7.	The proposed project for diversion of water will consist	t of <u>one well, one pump, one motor</u> (number of wells, pumps or dams,	etc)
	and will be completed (by) 12/31/2020 depending on (Mo		
8.	The first actual application of water for the proposed b (Mo/Day/Year)		/31/20
		Received	

FEB 18 2020

File No. _____

		Water Resources Received
	The	ere are no existing water rights and no overlaps.
12.	poi ma	t any application, appropriation of water, water right, or vested right file number that covers the same diversion nts or any of the same place of use described in this application. Also list any other recent modifications de to existing permits or water rights in conjunction with the filing of this application.
		A 7.5 minute U.S.G.S. topographic map may be obtained by providing the section, township and range numbers to: Kansas Geological Survey, 1930 Constant, Campus West, University of Kansas, Lawrence, Kansas 66047.
	(e)	Show the location of the pipelines, canals, reservoirs or other facilities for conveying water from the point of diversion to the place of use.
	(d)	The location of the proposed place of use should be shown by crosshatching on the topographic map, aerial photograph or plat.
	(c)	If the application is for surface water, the names and addresses of the landowner(s) $\frac{1}{2}$ mile downstream and $\frac{1}{2}$ mile upstream from your property lines must be shown.
	(b)	If the application is for groundwater, please show the location of any existing water wells of any kind within $\frac{1}{2}$ mile of the proposed well or wells. Identify each existing well as to its use and furnish the name and mailing address of the property owner or owners. If there are no wells within $\frac{1}{2}$ mile, please advise us.
	(a)	The location of the proposed point(s) of diversion (wells, stream-bank installations, dams, or other diversion works) should be plotted as described in Paragraph No. 5 of the application, showing the North-South distance and the East-West distance from a section line or southeast corner of section.
11.	sho sec Als	e application <u>must</u> be supplemented by a U.S.G.S. topographic map, aerial photograph or a detailed plat by by by the following information. On the topographic map, aerial photograph, or plat, identify the center of the ction, the section lines or the section corners and show the appropriate section, township and range numbers. so, please show the following information:
		
	•	If no, explain here why a Water Structures permit is not required
	•	If yes, show the Water Structures permit number here N/A
		ve you also made an application for a permit for construction of this dam and reservoir with the Division of ater Resources? $\ \square$ Yes $\ \boxtimes$ No
10.	sul	rou are planning to impound water, please contact the Division of Water Resources for assistance, prior to pmitting the application. Please attach a reservoir area capacity table and inform us of the total acres of face drainage area above the reservoir.
	All	chemigation safety requirements must be met including a chemigation permit and reporting requirements.
		Yes ⊠ No If "yes", a check valve shall be required.
9.	Wi	Il pesticide, fertilizer, or other foreign substance be injected into the water pumped from the diversion works?

FEB 18 2020

File No.

					File No	·			
13.				oposed appropriation is for the use of groundwater. If the we ained from test holes, if available.					
	Information below is from:		□ Wel	as completed	I ☐ Drillers	s log attached			
	Well location as shown in pa	aragraph	(A)	(B)	(C)	(D)			
	Date Drilled		1/26/06	(A is shop	well log)				
	Total depth of well		60						
	Depth to water bearing form	ation	23						
	Depth to static water level		22						
	Depth to bottom of pump int	ake pipe	n/a						
16.	The Meschberger Trust, 288 Shon and Shane Meschberg The undersigned states that	(name, add ger, 288 NE 90 (name, add	dress and te th Avenue, S dress and te	tafford 67578, lephone numb	er) <u>(620) 546-506</u> er)				
	this application is submitted	in good faith.							
		, Kansa	as, this <u>10th</u>	day of <u>Februa</u>	ry (month)	<u>,2020</u> (year)			
	(Applicant Signatur	e)			\\/ator	Resources			
Ву						eceived			
<u>=</u> .j	(Agent or Officer Signa	ature)			FEB	18 2020			
	Shon Meschb (Agent or Officer - Pleas		·		KS Dept (Of Agriculture			

Date: 2/10/20

(office/title)

Assisted by CRC-SFFO

FEE SCHEDULE

1. The fee for an application for a permit to appropriate water for beneficial use, except for domestic use, shall be (see paragraph No. 2 below if requesting storage):

ACRE-FEET	FEE
0-100	\$200.00
101-320	\$300.00
More than 320	\$300.00 plus \$20.00 for each additional 100 acre-feet or any part thereof.

2. The fee for an application in which storage is requested, except for domestic use, shall be:

ACRE-FEET	FEE
0-250	\$200.00
More than 250	\$200.00 plus \$20.00 for each additional 250 acre-feet of storage or any part thereof.

Note: If an application requests both direct use *and* storage, the fee charged shall be as determined under No. 1 or No. 2 above, whichever is greater, but not both fees.

3. The fee for an application for a permit to appropriate water for water power or dewatering purposes shall be \$100.00 plus \$200.00 for each 100 cubic feet per second, or part thereof, of the diversion rate requested.

Note: The applicant shall notify the Chief Engineer and pay the statutorily required field inspection fee of \$400.00 when construction of the works for diversion has been completed, except that for applications filed on or after July 1, 2009, for works constructed for sediment control use and for evaporation from a groundwater pit for industrial use shall be accompanied by a field inspection fee of \$200.00.

MAKE CHECKS PAYABLE TO THE KANSAS DEPARTMENT OF AGRICULTURE

ATTENTION

A Water Conservation Plan may be required per K.S.A. 82a-733. A statement that your application for permit to appropriate water may be subject to the minimum desirable streamflow requirements per K.S.A. 82a-703a, b, and c may also be required from you. After the Division of Water Resources has had the opportunity to review your application, you will be notified whether or not you will need to submit a Water Conservation Plan. You also may be required to install a water flow meter or water stage measuring device on your diversion works prior to diverting water. There may be other special conditions or Groundwater Management District regulations that you will need to comply with if this application is approved.

CONVERSION FACTORS

1 acre-foot equals 325,851 gallons

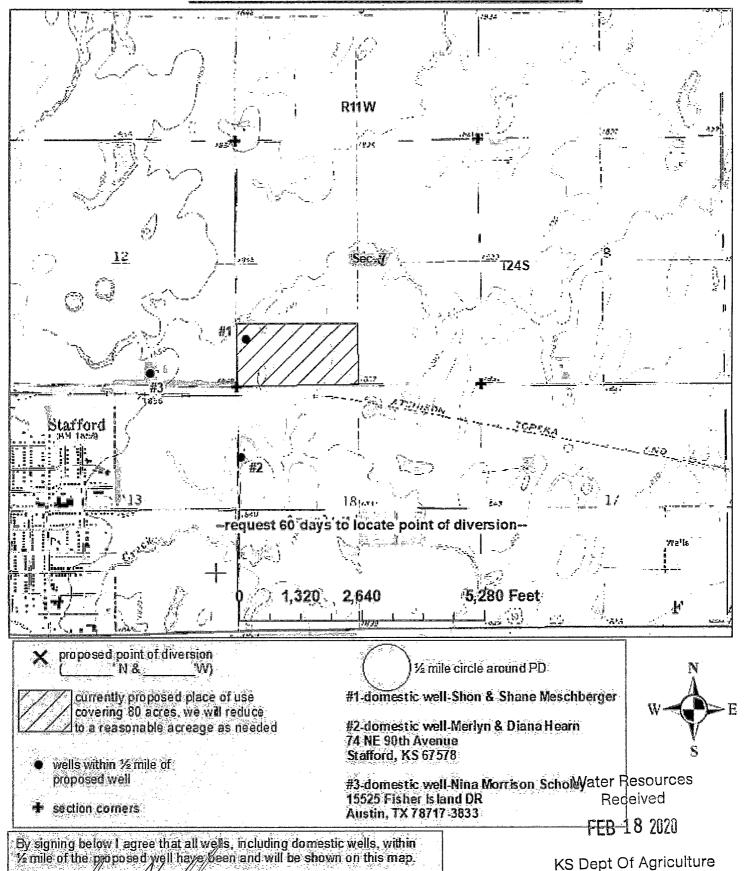
1 million gallons equal 3.07 acre-feet

Water Resources Received

FEB 18 2020

KS Dept Of Agriculture

Application Map, No. SW1/4 of Section 7-24S-11W in Stafford County




02-12-2020

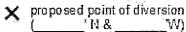
signature

1 inch = 2.000 feet

map created on 2/12/20 scale 1:24,000

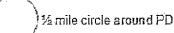
Application Map, No. SW1/4 of Section 7-24S-11W in Stafford County





currently proposed place of use covering 80 acres, we will reduce to a reasonable acreage as needed

- wells within ½ mile of proposed well
- 🗣 section corners



#1-domestic well-Shon & Shane Meschberger

#2-domestic well-Merlyn & Diana Hearn 74 NE 90th Avenue Stafford, KS 67578

Water Resources #3-domestic well-Nina Morrison Scholey Received 15525 Fisher Island DR

Austin, TX 78717-3833 FEB 1 8 2020

By signing below I agree that all wells, including domestic wells, within 1/2 mile of the proposed well have been and will be shown on this map.

X flow Mh. Signature

12-12-2020

date

KS Dept Of Agriculture

1 inch = 1,000 feet

map created on 2/12/20 scale 1:12,000

IRRIGATION USE SUPPLEMENTAL SHEET

							Fi	le No	•										
			Nar	ne of	Appli	icant	(Pleas	e Prii	nt): <u>S</u>	hon N	/lesch	berge	r					_	
1.	Please design	supp ate th	oly the	e nam ial nu	ie and mber	l addi of ac	ess o	f eacl be in	n land igate	lowne d in e	er, the	lega orty ac	l desc ere tra	riptio ct or	n of t	the la	nds to	o be in there	rigated, and eof:
Land	downe	er of l	Recor		NAM													- -	
				AD)	DRES	<u></u>	8 NE	90** 1	Avent	1e, St	allord	l, KS			Г				
S	Т	R	NE	NW	E¼ sw	SE	NE	NW NW	V¼ SW	SE	NE	NW	V¼ SW	SE	NE	SI	SW	SE	TOTAL
7	24S	11W	NE	NW	5W	SE	NE	NW	SW	SE	NE	NW	9.7	SE	NE	IN W	SW	SE	9.7
						-													
																-			
Land	lowne	er of l	Recor		NAM DRES				-		afford	, KS	67578	B					
S	T	R			E¼	1		NV			SW¼		SE¼			TOTAL			
			NE	NW	SW	SE	NE	NW	SW	SE	NE	NW	SW	SE	NE	NW	SW	SE	
7	24S	11W											30.3	40					70.3
										_									
									_							_	L		
Land	lowne	er of l	Recor	d :	NAM	E: <u></u> _													
				ADI	DRES	S: <u></u>							_						
	- T			NI	Ξ1/4			NV	V1/4			SV	V1/4			SI	E¹⁄4		TOTAL
S 	T	R	NE	NW	SW	SE	NE	NW	SW	SE	NE	NW	SW	SE	NE	NW	SW	SE	
									-					-					
											10/0	ter F	2000	urce	ss.				
		<u> </u>									AAS		seive		Ĺ <u>.</u>	L			

FEB 18 2020

sup	-		neets as needed.			
a.	Ind:	S N	e soils in the field(s) and the Soil fame	eir intake rates: Percent of field (%)	Intake Rate (in/hr)	Irrigation Design Group
	_					
	_	Γ	Cotal:	100 %		
b.	Esti	imate th	e average land slope in the	field(s):	%	
	Esti	imate th	e maximum land slope in t	he field(s):	%	
c.	Typ	e of irri	igation system you propose	e to use (check one):	:	
	X	C	enter pivot	Center pi	vot - LEPA	"Big gun" sprinkler
	$\underline{\mathbf{X}}$	G	ravity system (furrows)	Gravity sy	ystem (borders)	Sideroll sprinkler
	Oth	ier, plea	se describe: surface drip (s	system type will ultim	ately depend on crop which	ch is not finalized yet).
d.	Sys	tem des	ign features:			
	i.	Descr	ribe how you will control to	ailwater: N/A		
	ii.	For sp	orinkler systems:			
		(1)	Estimate the operating p	ressure at the distrib	oution system: n/a	psi
		(2)	What is the sprinkler pac	ckage design rate? 1	n/a gpm	
		(3)	What is the wetted diam	eter (twice the dista	nce the sprinkler throw	s water) of a sprinkler on
			the outer 100 feet of the	system? n/a	feet	
		(4)	Please include a copy of	the sprinkler packa	ge design information.	
e.	Indi	ustrial h	n intend to irrigate. Please emp is our first priority. It als normal row crops.			o other non-traditional
f.	imp	ortant i	ribe how you will determing fyou do not plan a full irrigate based on crop consult	gation).		apply (particularly

2. Please complete the following information for the description of the operation for the irrigation project. Attach

You may attach any additional information you believe will assist in informing the Division of the need for your request.

		February 10, 2020 (Date)
Kansas Department of Agriculture Division of Water Resources David W. Barfield, Chief Engineer 1320 Research Park Drive Manhattan, Kansas 66502		
	Re:	Application File No.
Dear Sir:		Minimum Desirable Streamflow
I understand that a Minimum Desirable S the legislature for the source of supply to which		
l understand that diversion of water p regulation any time Minimum Desirable Streamfl		
I also understand that if this application is by the Division of Water Resources, when I wo this could affect the economics of my decision to	uld not be	e allowed to divert water. I realize that
I am aware of the above factors, and Division of Water Resources proceed with pro- referenced application.		
	Signa	ture of Applicant
State of Kansas)) ss County of Statford)		Meschberger Applicant's Name)
I hereby certify that the foregoing instrubefore me this 10th day of February, 20		s signed in my presence and sworn to
		Paith Curtis

My Commission Expires:



Water Resources Received

FEB 18 2020

MINIMUM DESIRABLE STREAMFLOW FORM TO BE USED WHEN APPLICABLE WHEN FILING AN APPLICATION FOR PERMIT TO APPROPRIATE WATER FOR BENEFICIAL USE

The Kansas Legislature has established minimum desirable streamflows for the streams listed below. If your proposed diversion of water is going to be from one of these watercourses or adjacent alluvial aquifers, please complete the back side of this page and submit it along with your application for permit to appropriate water.

Arkansas River
Big Blue River
Chapman Creek
Chikaskia River
Cottonwood River
Delaware River
Little Arkansas River
Little Blue River
Marais des Cygnes River
Medicine Lodge River
Mill Creek (Wabaunsee Co. area)
Neosho River

Ninnescah River
North Fork Ninnescah River
Rattlesnake Creek
Republican River
Saline River
Smoky Hill River
Solomon River
South Fork Ninnescah
Spring River
Walnut River
Whitewater River

	VATER WELL RECC	ORD Form WWC-5	KSA 82a-12					•
CATION OF WATER WELL:	Fraction 1/4	5w 45w 1		on Number	Township Nu	imber S	Range Nun R	nber E/A/
e and direction from nearest	town or city street ad	dress of well if located v	vithin city?	7./-	DD.	/		
#45	100		Tast S	os se o	TROGE	1		
it. Address, Box # :	ine Mesh	argu	1 / 2 -		Board of Ag	riculture Di	vision of Water R	Resources
ate, ZIP Code :	3 B0×5	8 >+9+401	J/55		Application	Number	WW3/6	.4
ATE WELL'S LOCATION WIT	H 4 DEPTH OF CO	MPLETED WELL	60	ft. ELEVATI	ON:			
X" IN SECTION BOX: N	Depth(s) Ground	water Encountered		ft. 2	!	ft. 3 .	1-9/-	ft.
1 1	WELLSSIAIIC	WATER LEVEL	DEION	v iailu Sullace	measured on mo	/uay/yi		дрп
NW NE	Est. Yield	gpm: Well water	was	ft. aft	er	hours pu	mping	gpn
I I I I	WELL WATER TO		Public water su Dil field water s		3 Air conditioning 3 Dewatering		ection well her (Specify belo	ow)
	2 Irrigation) Monitoring well			,
1 1					\vee	•		
SW SE		bacteriological sample s	ubmitted to De	epartment? Ye	s No		o/day/yrs sample No	
× '	mitted			vval	er Well Disinfecte	dr les	,	,
S S S S S S S S S S S S S S S S S S S	<u></u>	E Marianaha lang	O. Camprot	- #il-	CASING JOI	NTC: Clued	X Clampe	
PE OF BLANK CASING USEI Steel 3 RMP (5 Wrought iron 6 Asbestos-Cement	8 Concrete 9 Other (s	pecify below)	CASING JOI		d	
PVC 4 ABS	Carry Control of the	7 Fiberglass		***************************************			ded	
asing diameter	/hto	ft., Dia	160		ft., Dia			
height above land surface OF SCREEN OR PERFORAT		in., weight	X 7 PVC		s./ft. Wall thickne 10 Ash	ess or guage estos-Ceme		•••••
		5 Fiberglass	8 RMF		11 Oth	er (Specify)		
	nized Steel	6 Concrete tile	9 ABS		12 Nor	ne used (ope	en hole)	
EN OR PERFORATION OPE			ed wrapped		8 Saw cut		11 None (open	hole)
	Mill stot	6 Wire v 7 Torch	wrapped cut		 9 Drilled holes 10 Other (specify) 	v)		
Louvered shutter 4 EN-PERFORATED INTERVAL	Key punched S: From	77	_					
EN-PERFORATED INTERVAL	From	ft +0						
		., it. iv		ft., From		ft. to		T
GRAVEL PACK INTERVA	LS: From	ft. to		ft., From		ft. to		f
GRAVEL PACK INTERVA	LS: From	ft. to		ft., From		ft. to		f
	LS: From	ft. toft. toft. to	3 Bento	ft., From ft., From onite 4	Other	ft. to		f
ROUT MATERIAL: 1 N	LS: From From	ft. to	3 Bento	ft., From ft., From nite 4	Other	ft. to ft. to	ft. to	1
ROUT MATERIAL: 1 N ntervals: From	eat cement ft. toft. to	2 Cement grout	3 Bento	ft., From ft., From ft., From 4	Otherft., Fromck pens	ft. to ft. to	ft. tooandoned water	1
ROUT MATERIAL: 1 N ntervals: From	eat cement fromft. to ble contamination: ateral lines	2 Cement grout ft., From	3 Bento ft. to	nite 4 10 Livesto	Other ft., From ck pens orage	ft. to ft. to 14 A 15 O	ft. to pandoned water il well/Gas well	well
ROUT MATERIAL: 1 N ntervals: From	leat cement ft. to ble contamination: ateral lines ess pool	2 Cement grout ft., From 7 Pit privy 8 Sewage I	3 Bento ft. to	nite 4 10 Livesto 11 Fuel ste	Othertt., Fromck pens orage	14 Al 15 O	ft. to pandoned water il well/Gas well ther (specify belo	well
ROUT MATERIAL: 1 N ntervals: From	leat cement ft. to ble contamination: ateral lines ess pool	2 Cement grout ft., From	3 Bento ft. to	nite 4 10 Livesto 11 Fuel ste 12 Fertilize 13 Insection	Other tt., From ck pens orage er storage cide storage	14 Al 15 O	ft. to pandoned water il well/Gas well	well
ntervals: From	leat cement ft. to ble contamination: ateral lines ess pool	2 Cement grout 7 Pit privy 8 Sewage I 9 Feedyard	3 Bento ft. to	nite 4 10 Livesto 11 Fuel ste	Other tt., From ck pens orage er storage cide storage feet?	14 Al 15 O	ft. to pandoned water il well/Gas well ther (specify belo	well
ROUT MATERIAL: 1 Notervals: From	eat cement ft. to ble contamination: ateral lines ess pool eepage pit	2 Cement grout 7 Pit privy 8 Sewage I 9 Feedyard	3 Bento ft. to	nite 4 10 Livesto 11 Fuel ste 12 Fertilize 13 Insection	Other tt., From ck pens orage er storage cide storage feet?	14 A 15 O 16 O	ft. to pandoned water il well/Gas well ther (specify belo	well
ntervals: From	eat cement ft. to ble contamination: ateral lines ess pool eepage pit	2 Cement grout 7 Pit privy 8 Sewage I 9 Feedyard	3 Bento ft. to	nite 4 10 Livesto 11 Fuel ste 12 Fertilize 13 Insection	Other tt., From ck pens orage er storage cide storage feet?	14 A 15 O 16 O	ft. to pandoned water il well/Gas well ther (specify belo	well
ntervals: From	eat cement ft. to ble contamination: ateral lines ess pool eepage pit	2 Cement grout 7 Pit privy 8 Sewage I 9 Feedyard	3 Bento ft. to	nite 4 10 Livesto 11 Fuel ste 12 Fertilize 13 Insection	Other tt., From ck pens orage er storage cide storage feet?	14 A 15 O 16 O	ft. to pandoned water il well/Gas well ther (specify belo	well
ntervals: From	eat cement ft. to ble contamination: ateral lines ess pool eepage pit	2 Cement grout 7 Pit privy 8 Sewage I 9 Feedyard	3 Bento ft. to	nite 4 10 Livesto 11 Fuel ste 12 Fertilize 13 Insection	Other tt., From ck pens orage er storage cide storage feet?	14 A 15 O 16 O	ft. to pandoned water il well/Gas well ther (specify belo	well
ROUT MATERIAL: 1 Notervals: From	eat cement ft. to ble contamination: ateral lines ess pool eepage pit	2 Cement grout 7 Pit privy 8 Sewage I 9 Feedyard	3 Bento ft. to	nite 4 10 Livesto 11 Fuel ste 12 Fertilize 13 Insection	Other ft., From ck pens orage er storage cide storage feet? PLU	14 A 15 O 16 O	ft. to	well
ROUT MATERIAL: 1 N Intervals: From	eat cement ft. to ble contamination: ateral lines ess pool eepage pit	2 Cement grout 7 Pit privy 8 Sewage I 9 Feedyard	3 Bento ft. to	nite 4 10 Livesto 11 Fuel ste 12 Fertilize 13 Insection	Other tt., From ck pens brage er storage cide storage feet? PLU	14 A 15 O 16 O 16 O 16 O 16 O 16 O 16 O 16 O 16	ift. to	well
ROUT MATERIAL: 1 N Intervals: From	eat cement ft. to ble contamination: ateral lines ess pool eepage pit	2 Cement grout 7 Pit privy 8 Sewage I 9 Feedyard	3 Bento ft. to	nite 4 10 Livesto 11 Fuel ste 12 Fertilize 13 Insection	Other tt., From ck pens brage er storage cide storage feet? PLU	14 A 15 O 16 O 16 O 16 O 16 O 16 O 16 O 16 O 16	ft. to	well
ntervals: From	eat cement ft. to ble contamination: ateral lines ess pool eepage pit	2 Cement grout 7 Pit privy 8 Sewage I 9 Feedyard	3 Bento ft. to	nite 4 10 Livesto 11 Fuel ste 12 Fertilize 13 Insection	Other tt., From ck pens brage er storage cide storage feet? PLU	14 A 15 O 16 O JGGING IN	ft. to	well
ROUT MATERIAL: 1 N Intervals: From	eat cement ft. to ble contamination: ateral lines ess pool eepage pit	2 Cement grout 7 Pit privy 8 Sewage I 9 Feedyard	3 Bento ft. to	nite 4 10 Livesto 11 Fuel ste 12 Fertilize 13 Insection	Other if., From ck pens orage er storage cide storage feet? PLU Wate	If. to ft. to ft	ift. to	f f well
ROUT MATERIAL: 1 N Intervals: From	eat cement ft. to ble contamination: ateral lines ess pool eepage pit	2 Cement grout 7 Pit privy 8 Sewage I 9 Feedyard	3 Bento ft. to	nite 4 10 Livesto 11 Fuel ste 12 Fertilize 13 Insection	Other if., From ck pens orage er storage cide storage feet? PLU Wate	If. to ft. to ft	ft. to	f f f well
ROUT MATERIAL: 1 N Intervals: From	eat cement ft. to ble contamination: ateral lines ess pool eepage pit	2 Cement grout 7 Pit privy 8 Sewage I 9 Feedyard	3 Bento ft. to	nite 4 10 Livesto 11 Fuel ste 12 Fertilize 13 Insection	Other if., From ck pens orage er storage cide storage feet? PLU Wate	If. to ft. to ft	ift. to	f f well
ROUT MATERIAL: 1 N Intervals: From	eat cement ft. to ble contamination: ateral lines ess pool eepage pit	2 Cement grout 7 Pit privy 8 Sewage I 9 Feedyard	3 Bento ft. to	nite 4 10 Livesto 11 Fuel ste 12 Fertilize 13 Insection	Other if., From ck pens orage er storage cide storage feet? PLU Wate	If. to ft. to ft	ift. to	f f well
ROUT MATERIAL: 1 National Property of the nearest source of possitions of the nearest source of the nearest source of possitions of the nearest source of possitions of the nearest source of the	LS: From	2 Cement grout 7 Pit privy 8 Sewage I 9 Feedyard	3 Bento ft. to	10 Livesto 11 Fuel ste 12 Fertilize 13 Insection TO	Other It., From ck pens orage er storage cide storage feet? PLU Wate	ft. to 14 A 15 O 16 O 16 O 16 O 16 O 16 O 17 O 18 O	ift. to	well
ROUT MATERIAL: 1 N Intervals: From	LS: From	2 Cement grout 7 Pit privy 8 Sewage I 9 Feedyard	3 Bento ft. to	10 Livesto 11 Fuel ste 12 Fertilize 13 Insection How many TO	Other It., From ck pens brage er storage cide storage feet? PLU Wate KS Dep	tt. to 14 Al 15 O 16 O 16 O 16 O 18 B 18 20 18 Of Ag	ift. to	well and want and w
ROUT MATERIAL: 1 Notervals: From	LS: From	2 Cement grout 7 Pit privy 8 Sewage I 9 Feedyard	3 Bento ft. to agoon	ft., From	Other It., From ck pens orage er storage cide storage feet? PLU Wate KS Dep	er Resource Not Of Agreement of my kr	ift. to	well and want and w
ROUT MATERIAL: 1 N ntervals: From	LS: From	2 Cement grout 7 Pit privy 8 Sewage I 9 Feedyard LOG	3 Bento ft. to agoon	mite 4 10 Livesto 11 Fuel ste 12 Fertilize 13 Insectie How many TO cted, (2) recorvas completed was completed	Other It., From ck pens orage er storage cide storage feet? PLU Wate KS Dep	er Resource Not Of Agreement of my kr	ift. to	well well and and and well

1320 Research Park Drive Manhattan, KS 66502 785-564-6700 www. agriculture.ks.gov



900 SW Jackson, Room 456 Topeka, KS 66612 785-296-3556

Mike Beam, Secretary

Laura Kelly, Governor

February 19, 2020

SHON MESCHBERGER 288 NE 90TH AVENUE STAFFORD KS 67578

RE: Application, File No. **50347**

Dear Mr. Meschberger:

The Division of Water Resources (Division) has received your application for a permit to appropriate water for beneficial use. Your application has been assigned the file number referenced above. Please be aware that the Division may have a large number of pending applications on hand at times and makes every attempt to process them in the order in which they are received. You will be contacted if additional information is required.

Please note, this letter only acknowledges receipt of your application and does not guarantee approval. In accordance with the provisions of the Kansas Water Appropriation Act, the use of water as proposed prior to approval of the application is unlawful.

Additional information about the process may be found on our website at <u>agriculture.ks.gov/divisions-programs/dwr</u>. If you have any other questions, please contact our office at 785-564-6640 or your local Stafford Field Office at 620-234-5311. If you call, please reference the file number so we can help you more efficiently.

Sincerely,

Kristen A. Baum

New Applications Unit Supervisor Water Appropriation Program

ristenaBaum

DATA ENTRY SYSTEM ID NUMBER SHEET

FILE NUMBER	50347	·····					
APPLICANT PERSON ID & SEQ #		87951	PDIV ID			BATTER	Y ID
67178			•	•			
					·		
-		· · · · · · · · · · · · · · · · · · ·				-	
							
							
LANDOWNER PERSON ID & SEQ #		69858	PUSE ID				
67178		69859		•			
67179		١.					
				-			
		·					
WATER USE CORRESP	PONDENT		•				
PERSON ID & SEQ #							
67178	· ·						
				·	`		
,							
				•	,		