Submit To: CHIEF ENGINEER
Division of Water Resources
Kansas Department of Agriculture
1320 Research Park Drive
Manhattan, Kansas 66502
http://agriculture.ks.gov/dwr

APPLICATION FOR APPROVAL TO CHANGE THE PLACE OF USE, THE POINT OF DIVERSION OR THE USE MADE OF THE WATER UNDER AN EXISTING WATER RIGHT



Filing Fee Must Accompany the Application

(Please refer to Fee Schedule on signature page of application form.)

Paragraph Nos. 1, 2, 3, 4 & 8 must be completed. Complete all other applicable portions. A topographic map or detailed plat showing the authorized and proposed points(s) of diversion and /or place of use must accompany this application.

		William Descurees
1.	Application is hereby made for approval of the Chief Engineer to change the	Water Resources Received
	☐ Place of Use	
	(Check one or more)	AUG 1 0 2020
	■ Use Made of Water	KS Dept Of Agriculture
	File No48069	
2.	Name of applicant: TACK PEW	
	Address: Z880 1, CURTIS	
	City, State and Zip: WICHITA Ko 67205	
	Phone Number: (316) 518-5225 E-mail address: Rew 5A	CKI & GMAIL. COM
	What is your relationship to the water right; ■ owner □ tenant □ agent □ other	
	Name of water use correspondent: Same As Plase	
	Address:	
	Address:City, State and Zip:	
3.	City, State and Zip: Phone Number: ()	iific):
3.	City, State and Zip: Phone Number: ()	eific):eted and it is proposed to
3.	City, State and Zip: Phone Number: ()	eific):eted and it is proposed to
3.	City, State and Zip: Phone Number: ()	eific):eted and it is proposed to
3.	City, State and Zip: Phone Number: () E-mail address: The change(s) proposed herein are desired for the following reasons (please be specified industrial use of the authorized sand and gravel pit has been completed the use made of water (evaporation loss) to recreational use. Respectively the change (s) (was) (will be) completed by February 12, 2020	eific):eted and it is proposed to
3.	City, State and Zip: Phone Number: ()	eific):eted and it is proposed to

			AD	DRES	s: 2	880	N Cu	rtis, V	Vichi	ta KS	672	05		-					
		78	<u> </u>	NE	1/4			NV	V1/4			SV	V1/4	وبرائد	14.5	SE	1/4		TOTAL
ec.	Twp.	Range	NE1/4	NW1/4	SW1/4	SE1/4				SE1/4	NE1/4	NW1/4	SW1/4	SE1/4	NE1/4	NW1/4	SW1/4	SE1/4	ACRES
)2	278	01W					100000000000000000000000000000000000000	acres in E 1		2.62			1				-1		42
9 T						3.4	1/4,	and ne	ear cer	nter		Pt. (1)							
<u> </u>		_				77	NW	1/2 of 1/4	VV 1/2	-01 -							T F		
any	other	water r	ights t	hat co	over th	is plac	ce of u	se. <u>4</u>	7241	, 476	35-D	, 495	572					1-2	
	Own	er of La	nd —	NAM	IE:										ap re	ceive	d 5/2	0/21.	-
			AD	DRES	SS:							EKF	5/25	/21			ليزيا		
-7				N	=1/4	10.5		NV	V1/4				N¹/4				=1/4		TOTAL
Sec.	Twp.	Range	NE1/4	NWY	SW1/4	SE1/4	NE1/4	NW1/4	SW1/4	SE1/4	NE1/4	NW1/4	SW1/4	SE1/4	NE1/4	NW1/4	SW1/4	SE1/4	ACRES
	nuse	991,134	D	- C	_ K3									14				- 1	
			9							1			_						
7				4		-	()						aw.						37 11
an	other	water	ights 1	that co	over th	is plac	ce of u	se			- 2	177) .	T.r.	- 4	40.00		Ullu .
It is	(If the	ere are	more	than to	wo lan	downe	ers, at	tach a	dditior	nal she	eets as	s nece	essary.) 24	1.	7	A		2
It is	(If the	ere are	more at the nd —	than to	wo lan	be ch	ers, at anged chang	tach a	dditior	nal she	eets as	s nece	essary.) 24	1.	7	***		
It is	(If the	ere are	more at the nd —	than to	wo lan of use 1E:	be ch	ers, at anged chang	tach a I to: ge in	dditior	nal she	eets as	pose	essary.) 24	1.	313	E½		
It is	(If the	ere are osed tha	more at the and —	than to	wo lan of use IE: SS:	be ch	ers, attanged	tach a I to: ge in	place	of us	eets as	pose	essary.) 2 :- % :: 3 ⁴ :		Si	E¼	SE¼	
It is	(If the	ere are osed tha	more at the and —	than to	wo lan of use IE: SS:	be ch	ers, attanged	tach a	place	of us	se pro	pose	essary.) 2 :- % :: 3 ⁴ :		Si	E¼	SE1/4	
It is	(If the	ere are osed tha	more at the and —	than to	wo lan of use IE: SS:	be ch	ers, attanged	tach a	place	of us	se pro	pose	essary.) 2 :- % :: 3 ⁴ :		Si	E¼	SE1/4	
It is	(If the	ere are osed tha	more at the and —	than to	wo lan of use IE: SS:	be ch	ers, attanged	tach a	place	of us	se pro	pose	essary.) 2 :- % :: 3 ⁴ :		Si	E¼	SE¼	TOTAL
It is	(If the	ere are osed that er of La	at the AD	place NAM DRES	wo lan of use IE: SS: E¼ SW¼	be ch	ers, attanged	tach a to: ge in	place	of us	se pro	pose	essary.) 2 :- % :: 3 ⁴ :		Si	E¼	SE1/4	
It is	(If the	ere are osed tha	at the AD	place NAM DRES	wo lan of use IE: SS: E¼ SW¼	be ch	ers, attanged	tach a to: ge in	place	of us	se pro	pose	essary.) 2 :- % :: 3 ⁴ :		Si	E¼	SE1/4	
It is	(If the Owner of Owne	ere are osed that er of La	at the AD	place NAM DRES	wo land of use ME:SS:	be ch	changed	tach a to: ge in NV NW½	place	e of us	se pro	s nece	ed www.) SE½		Si	E¼	SE1/4	
It is	(If the Owner of Owne	ere are osed that er of La	at the AD	DRES	wo land of use ME:SS:	be ch No	changed NE%	ntach a l to: ge in NW NW Ise.	place	e of us	se pro	s nece	ed www.) SE½		Si	E¼	SE1/4	
It is	(If the Owner of Owne	ere are osed that er of La	at the AD	DRES	wo land of use IE:SS:	be ch No	changed NE%	ntach a l to: ge in NW NW Ise.	place	e of us	se pro	ppose sv NW4	ed www.) SE½		SI NW1/4	E¼	SE1/4	ACRE
It is	(If the Owner of Owne	ere are osed that er of La Range	nd — AD NE½	than to	wo land of use IE:SS:	be ch No	changed NE1/4	ntach a l to: ge in NW NW Ise.	place	of us	se pro	s neces	essary.) SE1/4		SI NW/4	E¼ SW¼		ACRE
It is	Own	Range water of La	nd — AD NE½	than to	wo lan of use IE: SS: E¼ SW¼ Dover th IE: SS:	be ch No	changed NE1/4	tach a to: ge in NW NW Isse.	place	of us	se pro	s neces	essary.) SE1/4	NE%	SI NW/4	E¼ SW¼		TOTA
It is	Own	Range water of La	nd — AD NE½	than to	wo lan of use IE: SS: E¼ SW¼ Dover th IE: SS:	be ch No	changed NE1/4	tach a to: ge in NW NW Isse.	place	of us	se pro	s neces	essary.) SE1/4	NE%	SI NW/4	E¼ SW¼		TOTA
It is	Own	Range water of La	nd — AD NE½	than to	wo lan of use IE: SS: E¼ SW¼ Dover th IE: SS:	be ch No	changed NE1/4	tach a to: ge in NW NW Isse.	place	of us	se pro	s neces	essary.) SE1/4	NE%	SI NW/4	E¼ SW¼		TOTA

The precently author	rized point(s) of diversion(is)	(are) One (1) gro	oundwater pit	
			(Provide description and num	
The proposed point(s	s) of diversion (is) (are) No	change in point o	f diversion is propose	d
			(Provide description and num	nber of points)
List all presently au	thorized point(s) of diversion	on:		
Presently authorize	d point of diversion:	Geographic Cent	er of Groundwater Pit	
	hwest Quarter of the			
	, Township _			
	County, Kansas, 4,3			
	tural evap. Authorized Qu			
(DWR use only: Co	mputer ID No. 07	GPS 4,146	feet North 3,684	feet West)
	ot be changed			
Proposed point of d	liversion: (Complete only if	change is requeste	od)	
	Quarter of the			Quart
	, Township			
	County, Kansas,			
	Proposed Qua			
	itional Well			
	Days a	List care. mater rigi	no diat iiii aoo dia ponit	10072
Presently authorized	d point of diversion:	Per File.	EKF 5/25/21	
One in the	Quarter of the	e	Quarter of the	Quart
of Section	Quarter of the, Township County, Kansas,		South, Range	(E/V
in	County, Kansas,	feet North	feet West of	Southeast corner of section
Authorized Rate	Authorized Qua	antity		
	mputer ID No			feet West)
	ot be changed			THE PART OF THE PA
	The second secon			
	liversion: (Complete only if	change is requeste	415	
Proposed point of d	liversion: (Complete only if			Quart
Proposed point of d	Quarter of the	9	Quarter of the	
Proposed point of d One in the of Section	Quarter of the, Township		Quarter of theSouth, Range	(E/M
Proposed point of d One in the of Section in	Quarter of the, Township County, Kansas,	e feet North _	Quarter of theSouth, Range	(E/V
Proposed point of d One in the of Section in Proposed Rate	Quarter of the, Township County, Kansas, Proposed Quarter	e feet North _ ntity	Quarter of theSouth, Rangefeet West of S	Southeast corner of section
Proposed point of d One in the of Section in Proposed Rate	Quarter of the, Township County, Kansas,	e feet North _ ntity	Quarter of theSouth, Rangefeet West of S	Southeast corner of section
Proposed point of d One in the of Section in Proposed Rate This point is: \[\] Add	Quarter of the, Township, Township, County, Kansas, Proposed Quartitional Well □ Geo Center	e feet North _ ntity	Quarter of theSouth, Rangefeet West of S	Southeast corner of section
Proposed point of d One in the of Section in Proposed Rate This point is: Add	Quarter of the, Township County, Kansas, Proposed Quartitional Well Geo Center	e feet North _ ntity List other water righ	Quarter of the South, Range feet West of S	(E/W Southeast corner of section
Proposed point of d One in the of Section in Proposed Rate This point is: Add	Quarter of the, Township County, Kansas, Proposed Quartitional Well Geo Center	e feet North _ ntity List other water righ	Quarter of the South, Range feet West of S	(E/W Southeast corner of section
Proposed point of d One in the of Section in Proposed Rate This point is:	Quarter of the, Township, Township, County, Kansas, Proposed Quartitional Well	feet North ntity List other water righ	Quarter of the South, Range feet West of south that will use this point Quarter of the South, Range	Coutheast corner of section Quart
Proposed point of d One in the of Section in Proposed Rate This point is:	Quarter of the, Township County, Kansas, Proposed Quaritional Well Geo Center d point of diversion: Quarter of the, Township County, Kansas,	feet North ntity List other water right	Quarter of the South, Range feet West of Suts that will use this point Quarter of the South, Range feet West of Suts fee	Coutheast corner of section Quart
Proposed point of d One in the of Section in Proposed Rate This point is: Add Presently authorized One in the of Section in Authorized Rate	Quarter of the, Township County, Kansas, Proposed Quartitional Well Geo Center d point of diversion:	feet North ntity List other water right	Quarter of the South, Range feet West of south that will use this point Quarter of the South, Range feet West of south that will use this point	Quart Coutheast corner of section Quart (E/V)
Proposed point of d One in the of Section in Proposed Rate This point is:	Quarter of the, Township County, Kansas, Proposed Quaritional Well	feet North Itity List other water right feet North feet North antity GPS	Quarter of the South, Range feet West of states that will use this point Quarter of the South, Range feet West of states	Quart Coutheast corner of section Quart (E/W
Proposed point of d One in the of Section in Proposed Rate This point is: Add Presently authorized One in the of Section in Authorized Rate (DWR use only: Cod This point will no	Quarter of the, Township County, Kansas, Proposed Quartitional Well	feet North ntity List other water right feet North feet North antity GPS nt will be shanged	Quarter of the South, Range feet West of sets that will use this point Quarter of the South, Range feet West of sets that will use this point Quarter of the feet West of sets that will use this point	Quart Coutheast corner of section Quart (E/V)
Proposed point of d One in the of Section in Proposed Rate This point is:	Quarter of the, Township County, Kansas, Proposed Quartitional Well Geo Center Quarter of the, Township County, Kansas, Authorized Quarter ID No the changed This poil liversion: (Complete only if	feet North ntity feet North List other water right feet North antity GPS nt will be shanged change is requeste	Quarter of theSouth, Rangefeet West of States that will use this pointQuarter of thesouth, Rangefeet West of States that will use this pointSouth, Rangefeet West of States that will use this pointstates the first will use the first will use this pointstates the first will use the first wi	Quart(E/W Southeast corner of sectionQuart(E/W Southeast corner of sectionfeet West)
Proposed point of d One in the of Section in Proposed Rate This point is:	Quarter of the, Township County, Kansas, Proposed Quartitional Well Geo Center d point of diversion:	feet North ntity List other water right feet North feet North antity GPS nt will be shanged change is requested	Quarter of the South, Range feet West of Set that will use this point Quarter of the South, Range feet West of Set West of Set West of Set West of Set North As follows:	Quart Southeast corner of section Quart (E/W Southeast corner of section feet West) Quart
Proposed point of d One in the of Section in Proposed Rate This point is:	Quarter of the, Township County, Kansas, Proposed Quartional Well Geo Center d point of diversion:	feet North ntity List other water right feet North feet North antity GPS nt will be shanged change is requested	Quarter of the South, Range feet West of South that will use this point Quarter of the South, Range feet West of South that will use this point Quarter of the South, Range feet North as follows: Ch Quarter of the South, Range	Quart (E/W Southeast corner of section Quart (E/W Southeast corner of section feet West) Quart (E/W
Proposed point of d One in the of Section in Proposed Rate This point is:	Quarter of the, Township County, Kansas, Proposed Quar itional Well	feet North	Quarter of the South, Range feet West of South that will use this point Quarter of the South, Range feet West of South that will use this point Quarter of the South, Range feet North as follows: Quarter of the South, Range feet West of South, Range	Quart (E/W Southeast corner of section Quart (E/W Southeast corner of section feet West) Quart (E/W
Proposed point of d One in the of Section in Proposed Rate This point is:	Quarter of the, Township County, Kansas, Proposed Quartional Well Geo Center d point of diversion:	feet North feet North List other water right feet North antity GPS nt will be shanged change is requested a feet North feet North feet North feet North	Quarter of the South, Range feet West of South that will use this point Quarter of the South, Range feet West of South that will use this point Quarter of the South, Range feet North as follows: Quarter of the South, Range feet West of South, Range feet West of South that will use this point	Quart Goutheast corner of section Quart (E/W Southeast corner of section feet West) Quart (E/W Southeast corner of section
Proposed point of d One in the of Section in Proposed Rate This point is:	Quarter of the, Township County, Kansas, Proposed Quar itional Well	feet North feet North List other water right feet North antity GPS nt will be shanged change is requested a feet North feet North feet North feet North	Quarter of the South, Range feet West of South that will use this point Quarter of the South, Range feet West of South that will use this point Quarter of the South, Range feet North as follows: Quarter of the South, Range feet West of South, Range feet West of South that will use this point	Quart Goutheast corner of section Quart (E/W Southeast corner of section feet West) Quart (E/W Southeast corner of section
Proposed point of d One in the of Section in Proposed Rate This point is:	Quarter of the, Township County, Kansas, Proposed Quartional Well Geo Center d point of diversion:	feet North	Quarter of the South, Range feet West of South that will use this point Quarter of the South, Range feet West of South that will use this point Guarter of the South, Range feet West of South, Range feet West of South that will use this point	Quart (E/W Southeast corner of section Quart (E/W Southeast corner of section Quart (E/W Quart (E/W Southeast corner of section
Proposed point of d One in the of Section in Proposed Rate This point is:	Quarter of the, Township County, Kansas, Proposed Quartitional Well Geo Center d point of diversion:	feet North	Quarter of the South, Range feet West of Suts that will use this point Quarter of the South, Range feet West of Suts follows: Quarter of the South, Range feet West of Suts that will use this point gets that will use this point gets that will use this point	Quart Goutheast corner of section Quart (E/W Southeast corner of section feet West) Quart (E/W Southeast corner of section

IF MORE SPACE IS NEEDED, ATTACH ADDITIONAL SHEETS AS NECESSARY

AUG 1 0 2020

					File No	48069			
2.	The pr	resently authorized use of water is for	Industrial	purposes.					
	It is pro	oposed that the use be changed to	Recreational		purposes.				
3.	No ir	If changing the place of use and/or use made of water, describe how the consumptive use will not be increased. No increase in exposed groundwater surface acres will occur, therefore no increase in evaporation loss amount or consumptive use will result.							
	(Please	show any calculations here.)							
14.	It is re	quested that the maximum annual quanti	ty of water be reduced to No	change	_ (acre-feet c	or million gallons)			
5.	It is red	quested that the maximum rate of diversi	on of water be reduced to No	change gal	lons per min	ute (c.f.s.)			
6.	1:24,00 Kansa Distan- should	oplication must include either a topograp 00, is available through the Kansas Ges 66047-3726 (www.usgs.gov). The maces North and West of the Southeast collaiso be shown. Identify the center of the township, and range numbers on the maces.	eological Survey, 1930 Constart p should show the location of to prner of the section must be she e section, the section lines and	nt Avenue, Unit the presently autown. The pres the section corr	versity of Ka athorized poil cently authori ners and sho	ansas, Lawrence nt(s) of diversion ized place of use w the appropriate			
	a. If	a change in the location of the point(s) of	diversion is proposed, show:						
	1)	The location of the proposed point(s) o must be shown. Please be certain th Paragraph Nos. 9, 10 and 11 of the ap	at the information shown on th						
	2)	If the source of supply is groundwate domestic wells, within ½ mile of the primailing address of the property owner or the property owner of the property owner or the property owner or the property owner	roposed well or wells. Identify	each well as to	its use and t	furnish name and			
	3)	If the source of supply is surface water and ½ mile upstream from your proper		esses of all land	lowner(s) ½	mile downstream			
		a change in the place of use is desired, rtain that the information shown on the m							
17.	local s	documentation to show the change(s) pource of supply as to which the water riggs, test hole logs, and other information below.	ght relates. This information ma	ay include state	ments, plats,	, geology reports			
	The	proposed application only relates to	a change in use made of v	water from Ind	ustrial to R	ecreational			
	use	with no changes to currently author	zed and actual rate of diver	rsion, quantity	, place of u	ise, point of			
	diver	sion and consumptive use.				11			
8.	identify request will no	proposed change(s) does not meet all ap y the rules and regulations for which you st should be granted. Attach documental t prejudicially and unreasonably affect the o apparent non-compliance issues	u request a waiver. State the ion showing that granting the re	reason why a v	vaiver is nee	ded and why the			
		S.P. Ow							

File No.	48069

Any use of water that is not as authorized by the water right or permit to authorize water <u>before</u> the chief engineer approves this application is a violation of the Kansas Water Appropriation Act for which criminal or civil penalties may be assessed. Such violation is a class C misdemeanor, punishable by a fine not to exceed \$500 and/or a term of confinement not to exceed one month in the county jail. K.S.A. 82a-728(b). Civil penalties shall be not less than \$100 nor more than \$1,000 per violation. In the case of a continuing violation, each day such violation continues may be deemed a separate violation. In addition to these penalties the water right may be modified or suspended. K.S.A. 82a-737, as amended.

The application must be signed by all owners of the place of use authorized under the water right and his or her spouse, if married. Please indicate if there is no spouse. If land is being purchased under contract, the seller must sign as landowner until such time as the contract is completed.

In the event that all applicants cannot appear before one notary public, they may as necessary sign separate copies of the application before any notary public conveniently available to them. All copies signed in this manner shall be considered to be valid parts of the application.

If the request is signed on behalf of any Owner by someone with legal authority to do so (for example, an agent, one who has power of attorney, or an executor, executrix, conservator), it will be necessary to attach proper documents showing such authority.

	and 15 of this application.		1		
Dated at	WICHITA	, Kansas, this	day of	Pugust , 20	20
tank	(Owner)			-	
	` /			(Spouse)	
JACK (PI	PEW				3 4
(PI	ea <mark>se</mark> Print)			(Please Print)	
	(Owner)			(Spouse)	
(PI	ease Print)			(Please Print)	
	(Owner)			(Spouse)	
(PI	ease Print)			(Please Print)	03 1
State of Kansas County of	} ss				
	foregoing application was	signed in my	presence and sworn	to before me this	_ day of
A M	AURIE A. SANDERS lary Public - State of Kansas		maurie.	A. Sandew Notary Public	
My Commission Example E	4 60 0.1	JUNE 27.	2024	Notary Public	

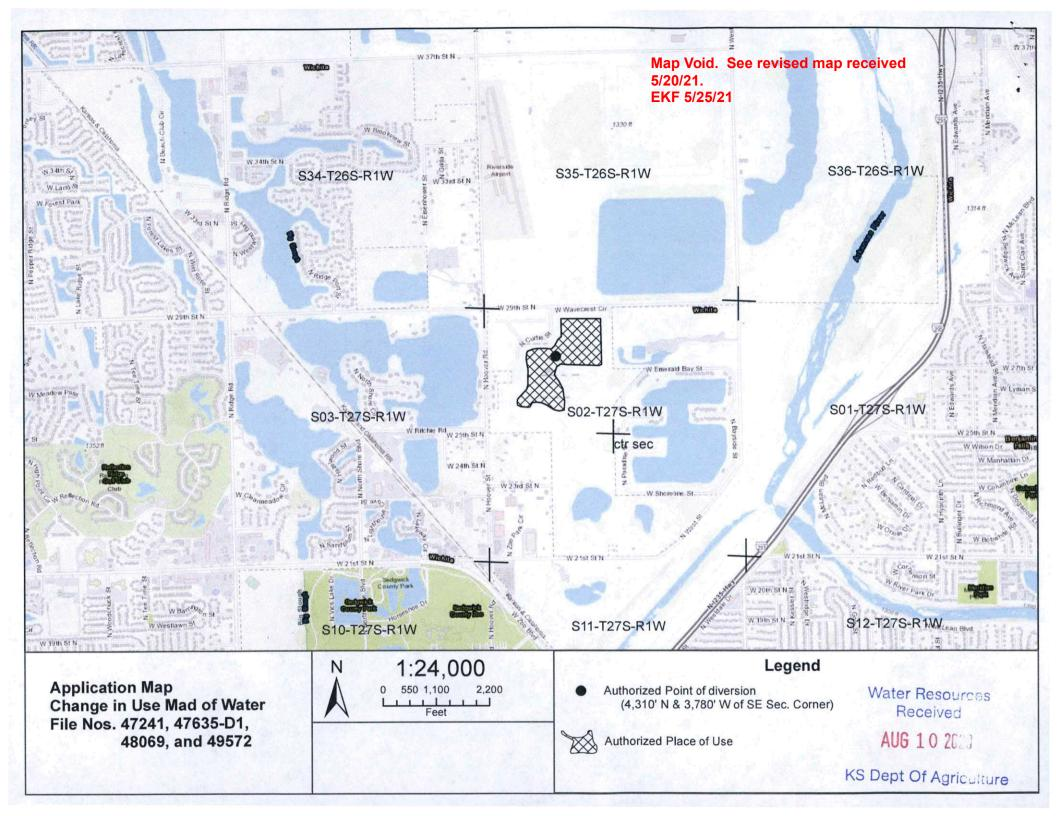
Each application to change the place of use, the point of diversion or the use made of the water under this section shall be accompanied by the application fee set forth in the schedule below:

(1)	Application to change a point of diversion 300 feet or less	. \$100
(2)	Application to change a point of diversion more than 300 feet	\$200
(3)	Application to change the place of use	\$200
141	Application to change the use made of the water	\$300

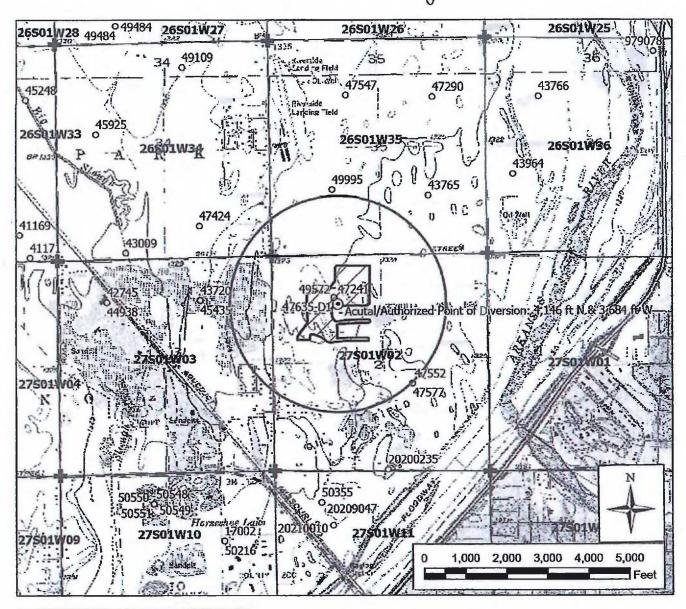
Make check payable to Kansas Department of Agriculture.

Water Resources Received

AUG 1 0 2020



2880 N. Curtis Wichita, Ks 67205 is preferred address



Legend

- Water Appropriation
- Actual Point of Diversion
- Authorized Point of Diversion
- ☆ Domestic Well
- Section Line
- Authorized Place of Use

Water Appropriation, File Nos. 47241, 47635-D1, 48069 & 49572

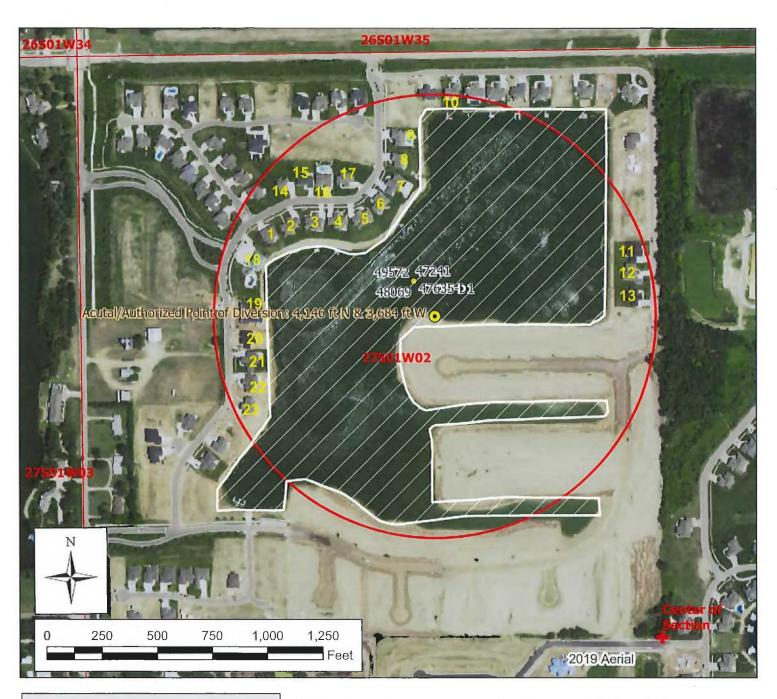
REVISED Change in UMW Application Map 2-27-1W // Sedgwick County

Due to the large number of domestic groundwater wells within one-half mile of the authorized point of diversion, assistance with a public notice is requested.

Signature / Date

4/26/2021/EKF/SFFO 1:24,000 scale

MAY 2 0 2021



WaterActual

- Water Appropriation
- Actual Point of Diversion
- Authorized Point of Diversion
- ☆ Domestic Well
- Section Line
- 1,000 ft Circle
 - Authorized Place of Use

Water Appropriation, File Nos. 47241, 47635-D1, 48069 & 49572

REVISED Change in UMW Application Map 2 2-27-1W // Sedgwick County

To the best of my knowledge, all groundwater wells within 1,000 feet of the authorized point of diversion have been shown.

RECEIVED

MAY 1 0 2021

Sandcrest Certification and Change Application

Properties with Potential Domestic Wells

Within 1,000 feet of Geo-Graphic Center of Groundwater Pit

- 1. STEFFES STACEY & BRET MARCOTTE, 2904 N Curtis Street, Wichita, KS 67205
- 2. MURPHY DARY G & CULA K, 2908 N. Curtis Street, Wichita, KS 67205
- 3. LAUER DAVID K & LINDA K, 2912 N. Curtis Street, Wichita, KS 67205
- 4. KUBIK JASON R & CAREY L, 2916 N. Curtis Street, Wichita, KS 67205
- 5. PEREZ RAMON III & RUBY ANN, 2920 N. Curtis Street, Wichita, KS 67205
- 6. CLINTON CRAIG & LORI, 2924 N. Curtis Street, Wichita, KS 67205
- 7. FISCHER KAYLA M LIV TR, 2928 N. Curtis Street, Wichita, KS 67205
- 8. KOCUKOV ANDREW & ABBY, 2932 N. Curtis Street, Wichita, KS 67205
- 9. COTTINGHAM MICHAEL & MICHELLE, 2936 N. Curtis Street, Wichita, KS 67205
- 10. PEW FAM TR, 5117 N. Wavecrest, Wichita, KS 67205
- 11. CAMPBELL KEVIN D & PHYLLIS J, 4913 W Wavecrest CIR, Wichita, KS 67205
- 12. CARNEY MICHAEL J, 4909 W. Wavecrest CIR, Wichita, KS 67205
- 13. STEINER RODOLFO & FELICIA REV TR, 4905 W. Wavecrest CIR, Wichita, KS 67205
- 14. DIXON IAN, 2909 N. Curtis Street, Wichita, KS 67205
- 15. KINKAID SHAWN, 2913 N. Curtis Street, Wichita, KS 67205
- 16. ADAMS JULIE A & DOUGLAS H, 2917 N. Curtis Street, Wichita, KS 67205
- 17. ADAMS ROBERT C & JACKI K, 2921 N CURTIS ST, Wichita, KS 67205
- 18. SANDCREST HOMEOWNERS ASSOC, PO Box 75337, Wichita, KS 67275
- 19. THE AMENDED AND RESTATED JAY W RUSSELL, PO Box 75337, Wichita, KS 67275
- 20. ANDERS L LEE & ROXIE A, 607 N. Kingman Street, Haviland, KS 67059
- 21. BULIS THOMAS O & CAROLINE R, 2730 N. Curtis Street, Wichita, KS 67205
- 22. ARMSTRONG SHANE R & HOLLY E, 2725 N. Curtis Street, Wichita, KS 67205
- 23. CAHOONE RICHARD B & NATALIE R, 2722 N. Curtis Street, Wichita, KS 67205

RECEIVED

MAY 1 0 2021