Submit To: CHIEF ENGINEER Division of Water Resources Kansas Department of Agriculture 1320 Research Park Drive Manhattan, Kansas 66502 http://agriculture.ks.gov/dwr

DWR 1-120 (Revised 06/16/2014)

## APPLICATION FOR APPROVAL TO CHANGE THE PLACE OF USE, THE POINT OF DIVERSION OR THE USE MADE OF THE WATER UNDER AN EXISTING WATER RIGHT



Burns & McDonnell

620-664-0273

Assisted by:

LMoody

Filing Fee Must Accompany the Application (Please refer to Fee Schedule on signature page of application form.)

Paragraph Nos. 1, 2, 3, 4 & 8 must be completed. Complete all other applicable portions. A topographic map or detailed plat showing the authorized and proposed points(s) of diversion and /or place of use must accompany this application.

1.		Water Resources
	Place of Use	Received
	(Check one or more)	AUG 1 0 2020
	Use Made of Water	11:30
	40572	KS Dept Of Agriculture
	File No49572	
2.		
	Address: 2880 N. CURTIS	
	City, State and Zip: Wich STA KS 67205	Ľ.
	Phone Number: (314) 518 - 52-25 E-mail address: PEUJAc	KI @GMAIL.Com
	What is your relationship to the water right; 📕 owner 🗌 tenant 🔲 agent 🗌 othe	
	Name of water use correspondent: <u>SAME AS Above</u>	
	Address:	
	City, State and Zip:	
	Phone Number: () E-mail address:	
3.	The change(s) proposed herein are desired for the following reasons (please be spe	ecific):
	The industrial use of the authorized sand and gravel pit has been comp	
	change the use made of water (evaporation loss) to recreational use. F	Recreational use to consist
	of such activities as fishing, boating, and swimming.	
	The change(s) (was) (will be) completed by February 12, 2020	
	(Date)	
Fo	or Office Use Only:	SG 8/10/20
F.	or Office Use Only: O. <u>2</u> GMD Meets K.A.R. 5-5-1 (YES / NO) Use ND Source G / S Cour ode (\)U Fee \$ TR # Receipt Date	nty By BMM Date

File No. \_ 49572

4. The presently authorized place of use is:

Owner of Land — NAME: Sandcrest HOA

ADDRESS: 2880 N Curtis, Wichita KS 67205

			NE	=1/4		NW1/4			SW1/4			SE1/4				TOTAL			
Sec.	Twp.	Range	NE1/4	NW1/4	SW1/4	SE1/4	NE1/4	NW1/4	SW1/4	SE1/4	NE1/4	NW1/4	SW1/4	SE1/4	NE1/4	NW1/4	SW1/4	SE1/4	ACRES
02 27S 01W								surfac					-	4			1 	42	
	.9						<del>1/4,</del> - <del>of E</del>	and ne	ear cer W 1/2	iter	12								
			10.00		1.0		NW	1/4						10	1.2				

List any other water rights that cover this place of use. 47241, 47635-D1, 48069

ADDRESS:

Owner of Land — NAME:

Per revised map received 5/20/21. EKF 5/25/21

		NE	=1/4			NV	V1⁄4			SV	V1/4			SE	1/4	-	TOTAL
Sec. Twp. Range	NE1/4	NW14	SW1/4	SE1/4	NE1/4	NW1/4	SW1/4	SE1/4	NE1/4	NW1/4	SW1/4	SE1/4	NE1/4	NW1/4	SW1/4	SE1/4	ACRES
HILLING																	
o cast o vi lo		ME			4												210
1.0										W. 7	50	14	and !		-		

List any other water rights that cover this place of use.

(If there are more than two landowners, attach additional sheets as necessary.)

5. It is proposed that the place of use be changed to:

Owner of Land — NAME: \_\_\_\_\_No change in place of use proposed

ADDRESS:

				NE	E1/4			NV	N1/4			SV	V1/4			TOTAL			
Sec.	Twp.	Range	NE1/4	NW%	SW1/4	SE1/4	NE1/4	NW1/4	SW1/4	SE1/4	NE1/4	NW1/4	SW1/4	SE1/4	NE1/4	NW1/4	SW1/4	SE1/4	ACRES
	_					-											_		
				10										/					
				3.4															

List any other water rights that cover this place of use.

Owner of Land — NAME: \_\_\_\_\_

ADDRESS:

			1.14	N	E1⁄4		1.5	NV	V1⁄4		and the	SV	V1/4			SE	1/4	1.1	TOTAL
Sec.	Twp.	Range	NE <sup>1</sup> / <sub>4</sub>	NVV	SW1/4	SE1/4	NE1/4	NW1/4	SW1/4	SE1/4	NE1/4	NW1/4	SW1/4	SE1/4	NE <sup>1</sup> ⁄ <sub>4</sub>	NW1/4	SW1/4	SE1/4	ACRES
-						1											-	- 19-11	
																			344 1944
	S. in	a ki	1.00	- 1. C	74		n. An Al							<u>,</u> 4	R (	1			

IF MORE SPACE IS NEEDED, ATTACH ADDITIONAL SHEETS AS NECESSARY

					One (1) area	undu unter mit	File No. 49	
Т	he presently authori	ized point(s)	of diversion((i	s))(are)	One (1) grou	undwater pit		
						(Frovide description and r	number of points)	
Т	he proposed point(s	) of diversio	n (is) (are)	lo chan	nge in point of	diversion is propos (Provide description and r	Sed	Sec. 14
						(Provide description and r	number of points)	
_	ist all presently au							Salar and
						er of Groundwater P		
						Quarter of the		
0	f Section 02		, Township	р	27	South, Range	01	(E/
						3,780 feet West of	of Southeast corne	er of sectio
	uthorized Rate nat							
						feet North 3,68	feet W	est)
	This point will no	t be change	ed 🗌 This p	point wi	II be changed a	s follows:		
P	roposed point of d	iversion: (C	complete only	if chan	ge is requested	<u>d)</u>		
С	one in the		Quarter of	the		Quarter of the		Qua
0	f Section	A STATE IN	, Township	p	+	South, Range		(E/
ir	Caller and the second	Cour	nty, Kansas,		feet North	feet West o	of Southeast corne	er of sectio
Ρ	roposed Rate		_ Proposed Q	uantity_			47241, 4763	35-D1 &
Т	his point is: 🔲 Addi	itional Well	Geo Cente	er List o	other water right	ts that will use this poi	nt 48069	the states of
		1 1 1 2 - 2			and the second se	2		15:12.15
	resently authorized					File. EKF 5/25/21		
C	one in the		Quarter of	the		Quarter of the		Qua
and it								150
0	f Section		, Township	00		South, Range		(E/
in	f Section	Cour	, Townshiµ •ty, Kansas,	p	feet North	South, Range feet West o	of Southeast corne	er of section
A	uthorized Rate		_ Authorized (	Quantity	181.0	Quarter of the South, Range feet West o		
A	uthorized Rate		_ Authorized (	Quantity	181.0	South, Range feet West c feet North		
A (I	uthorized Rate	mputer ID N	_ Authorized (	Quantity		feet North		
A ([	uthorized Rate DWR use only: Cor ] This point will no	mputer ID N ot be change	_ Authorized ( No ed	Quantity GF point will	PS Il be changed a	feet North s follows:		
	uthorized Rate DWR use only: Cor ] This point will no roposed point of d	mputer ID N ot be change liversion: (C	_ Authorized ( No ed This p Complete only	Quantity GF point will if chan	PS Il be changed a ge is requested	feet North Is follows:	feet We	est)
	uthorized Rate DWR use only: Cor ] This point will no proposed point of d One in the	mputer ID N ot be change liversion: (C	Authorized C lo ed  D This p Complete only Quarter of	Quantity GF point will if change the	PS Il be changed a ge is requested	feet North is follows:	feet W	est) Qua
	uthorized Rate DWR use only: Con ] This point will no proposed point of d one in the f Section	mputer ID N ot be change liversion: (C	Authorized C No ed  [] This p Complete only Quarter of , Township	Quantity GF point will if chan the	PS Il be changed a ge is requested	feet North is follows: Quarter of the South, Range	feet We	est) Quar (E/
	uthorized Rate DWR use only: Cou ] This point will no roposed point of d one in the f Section	mputer ID N ot be change liversion: (C	Authorized C lo ed ☐ This p Complete only Quarter of , Township nty, Kansas,	Quantity GF point will r if change the	PS Il be changed a ge is requested feet North	feet North as follows: Quarter of the South, Range feet West of	feet We	est) Quar (E/
	uthorized Rate <b>DWR use only: Con</b> <b>This point will no</b> <b>roposed point of d</b> One in the f Section Proposed Rate	mputer ID N ot be change liversion: (C	Authorized C No ed	Quantity GF point will if chan the  uantity	PS ge is requested feet North	feet North is follows: Quarter of the South, Range feet West of	feet We	est) Qua (E/
	uthorized Rate <b>DWR use only: Con</b> <b>This point will no</b> <b>roposed point of d</b> One in the f Section Proposed Rate	mputer ID N ot be change liversion: (C	Authorized C No ed	Quantity GF point will if chan the  uantity	PS ge is requested feet North	feet North as follows: Quarter of the South, Range feet West of	feet We	est) Quar (E/
	uthorized Rate DWR use only: Con This point will no roposed point of d one in the f Section roposed Rate his point is: ] Addi	mputer ID N ot be change liversion: (C Cour itional Well	Authorized C No ed This p Complete only Quarter of , Township nty, Kansas, Proposed Qu Geo Cente	Quantity GF point will if chan the  uantity	PS ge is requested feet North	feet North is follows: Quarter of the South, Range feet West of	feet We	est) Qua (E/
	uthorized Rate DWR use only: Con This point will no proposed point of d one in the f Section roposed Rate his point is: Addi Presently authorized	mputer ID N ot be change liversion: (C Cour itional Well d point of d	Authorized C No edThis p Complete only Quarter of , Township nty, Kansas, Proposed Qu Geo Cente  iversion:	Quantity ooint wil o if change the p uantity _ er List o	PSII be changed a ge is requested feet North other water right	feet North is follows: Quarter of the Quarter of the South, Range feet West of feet West of 	feet We	est) Quar (E/ er of section
	uthorized Rate DWR use only: Con This point will no proposed point of d one in the f Section roposed Rate his point is: Addi Presently authorized	mputer ID N ot be change liversion: (C Cour itional Well d point of d	Authorized C No edThis p Complete only Quarter of , Township nty, Kansas, Proposed Qu Geo Cente  iversion:	Quantity ooint wil o if change the p uantity _ er List o	PSII be changed a ge is requested feet North other water right	feet North is follows: Quarter of the Quarter of the South, Range feet West of feet West of 	feet We	est) Quar (E/ er of section
A (I L PO O I PT PO O	uthorized Rate DWR use only: Con This point will no roposed point of d pone in the f Section roposed Rate his point is: Addi resently authorized one in the f Section	mputer ID N ot be change liversion: (C Cour itional Well d point of d	Authorized C lo edThis p <u>Complete only</u> Quarter of , Township hty, Kansas, Proposed Quarter Quarter of Quarter of , Township	Quantity opint will opint wi	PS ge is requested feet North other water right	feet North is follows: thQuarter of the South, Range feet West of feet West of  s that will use this poi Quarter of the South, Range	feet We	est)Quar(E/ er of sectionQuarQuarQuar
A (L PO o ir PT PO o ir	uthorized Rate DWR use only: Con This point will no roposed point of d pone in the f Section roposed Rate his point is: Addi Presently authorized one in the f Section f Section f Section	mputer ID N ot be change liversion: (C Cour itional Well d point of d	Authorized C lo edThis p <u>Complete only</u> Quarter of , Township hty, Kansas, Proposed Quarter Quarter of Quarter of , Township hty, Kansas,	Quantity GF point will o if change the p uantity _ er List o the the	PSII be changed a ge is requested feet North other water right feet North	feet North is follows: Quarter of the South, Range feet West of feet West of Quarter of the South, Range feet West of	feet We	est)Quar(E/ er of sectionQuarQuarQuar
A (L P C O I P T P C O I A	uthorized Rate DWR use only: Con This point will no roposed point of d one in the f Section his point is:Addi resently authorized one in the f Section f Section uthorized Rate	mputer ID N of be change liversion: (C Cour itional Well d point of d	Authorized C lo edThis p <u>Complete only</u> Quarter of , Township nty, Kansas, Geo Center iversion: Quarter of , Township aty, Kansas, Authorized C	Quantity GF point will rif chan the uantity _ er List of the the Quantity	PS	feet North is follows: Quarter of the South, Range feet West of  Quarter of the Quarter of the South, Range feet West of	feet We	est) Quar (E/ er of section Quar (E/ er of section
A (I L P C O I P T P C O I A (I	uthorized Rate DWR use only: Con This point will no roposed point of d pone in the f Section his point is: Addi resently authorized pone in the f Section f Section f Section mean the f Section f Section	mputer ID N ot be change liversion: (C Cour itional Well d point of d	Authorized C lo edThis p <u>Complete only</u> Quarter of , Township nty, Kansas, Proposed Qu Geo Cente iversion: Quarter of , Township atv, Kansas, Authorized C lo	Quantity GF point will o if change the p er List o the p Quantity GF	PS	feet North is follows: Quarter of the South, Range feet West of feet West of Quarter of the feet West of feet West of feet North	feet We	est) Quar (E/ er of section Quar (E/ er of section
A (I L PO O II PT PO O II A (I L	Uthorized Rate DWR use only: Con This point will no proposed point of d one in the f Section roposed Rate his point is: Addi Presently authorized one in the f Section Duthorized Rate DWR use only: Con This point will no	mputer ID N ot be change liversion: (C Cour itional Well d point of d Cour mputer ID N ot be change	Authorized C lo edThis p <u>Complete only</u> Quarter of , Township nty, Kansas, Proposed Qu Geo Center iversion: Quarter of , Township atv, Kansas, Authorized C lo edThis p	Quantity GF point will o if change the point vill o the Quantity Quantity GF point will GF point will GF Cont will Cont will o f change chan	PS Il be changed a ge is requested feet North other water right feet North feet North PS Il be changed a	feet North s follows: Quarter of the feet West of feet West of Quarter of the Quarter of the feet West of feet West of feet North s follows:	feet We	est) Quar (E/ er of section Quar (E/ er of section
A (L PO O IF PT PO O IF A (L P	uthorized Rate DWR use only: Con This point will no roposed point of d one in the f Section his point is:Addi resently authorized one in the f Section f Section one in the f Section f Section Due in the f Section Due in the f Section f Section DUE authorized Rate DUR use only: Con This point will no roposed point of d	mputer ID N ot be change liversion: (C Cour itional Well d point of d Cour mputer ID N ot be change	Authorized C lo edThis p <u>Complete only</u> Quarter of , Township nty, Kansas, Geo Cente iversion: Quarter of , Township atv, Kansas, Authorized C lo edThis p Complete only	Quantity opint will opint opint will opint will op	PS	feet North as follows: Quarter of the South, Range feet West of feet West of feet West of feet West of feet North as follows:	feet Wa	est)Quar(E/\ er of sectionQuar(E/\ er of section est)
	uthorized Rate DWR use only: Con This point will no roposed point of d one in the f Section roposed Rate his point is:Addi resently authorized one in the f Section f Section n outhorized Rate DWR use only: Con This point will no roposed point of d one in the	mputer ID N ot be change liversion: (C Cour itional Well d point of d Cour mputer ID N ot be change liversion: (C	Authorized C lo edThis p <u>Complete only</u> Quarter of , Township nty, Kansas, Geo Cente iversion: Quarter of , Township atv, Kansas, Authorized C lo edThis p Complete only Quarter of	Quantity ooint will off change the outity er List of the Quantity Quantity off change the off change Quantity off change off change o	PS Il be changed a ge is requested feet North other water right feet North PS Il be changed a ge is requested	feet North s follows: Quarter of the South, Range feet West of Quarter of the Quarter of the feet West of feet West of feet North s follows:	feet We	est)Quar(E/\ er of sectionQuarQuar(E/\ er of section est)Quar
	uthorized Rate DWR use only: Con This point will no roposed point of d one in the f Section roposed Rate his point is:Addi resently authorized one in the uthorized Rate DWR use only: Con This point will no roposed point of d one in the This point will no roposed point of d	mputer ID N ot be change liversion: (C Cour itional Well d point of d Cour mputer ID N ot be change liversion: (C	Authorized C lo ed This p <u>Complete only</u> Quarter of , Township hty, Kansas, Proposed Quarter of Quarter of Quarter of Authorized C lo ed This p <u>Complete only</u> Quarter of Quarter of Quarter of Quarter of Quarter of Quarter of Quarter of	Quantity ooint will off change the outity er List of the Quantity Quantity ooint will off change the off change the off change ooint will off change the off change ooint will off change ooint will off change off ch	PS Il be changed a ge is requested feet North other water right feet North PS Il be changed a ge is requested	feet North s follows: Quarter of the South, Range feet West of Guarter of the Quarter of the feet West of feet West of feet North s follows:	feet We	est)Quar(E/ er of sectionQuarQuarQuarQuarQuarQuarQuarQuarQuar
A (I L P C o ir P T P C o ir A (I L P C o ir	uthorized Rate DWR use only: Con This point will no roposed point of d one in the f Section his point is:Addi resently authorized one in the f Section outhorized Rate outhorized Rat	mputer ID N ot be change liversion: (C Cour itional Well d point of d Cour mputer ID N ot be change liversion: (C	Authorized C lo edThis p <u>Complete only</u> Quarter of , Township nty, Kansas, Geo Cente iversion: Quarter of , Township edThis p Complete only Quarter of , Township nty, Kansas,	Quantity opint will opint wi	PSfeet North feet North feet North feet North pS I be shanged a ge is requested feet North	feet North gradient for the Quarter of the feet West of feet West of feet West of feet West of feet North feet North feet West of feet West of feet West of feet West of	feet We	est)Quar(E/\ er of sectionQuarQuar(E/\ er of section est)Quar(E/\
	uthorized Rate DWR use only: Con This point will no roposed point of d one in the f Section roposed Rate his point is:Addi resently authorized one in the f Section DWR use only: Con DWR use only: Con This point will no roposed point of d one in the DWR use only: Con This point will no roposed point of d one in the Toposed Rate roposed Rate	mputer ID N ot be change liversion: (C Cour itional Well d point of d Cour mputer ID N ot be change liversion: (C	Authorized C lo ed This p Complete only Quarter of , Township nty, Kansas, Quarter of Quarter of Quarter of Authorized C lo ed This p Complete only Quarter of Township nty, Kansas, Quarter of Quarter of 	Quantity ooint will off change the outity er List of the Quantity Quantity ooint will off change the outity uantity uantity outity uantity outity uantity outity	PS	feet North gradient for the Quarter of the feet West of feet West of feet West of feet West of feet North feet North feet West of feet West of feet West of feet West of	feet We of Southeast cornefeet We of Southeast cornefeet We of Southeast corne	est)Quar(E/\ er of sectionQuarQuar(E/\ er of section est)Quar(E/\)

IF MORE SPACE IS NEEDED, ATTACH ADDITIONAL SHEETS AS NECESSARY

AUG 1 0 2020

KS Dept Of Agriculture

Water Resources

File No. 49572

- 12. The presently authorized use of water is for \_\_\_\_\_\_ Industrial \_\_\_\_\_ purposes.

   It is proposed that the use be changed to \_\_\_\_\_\_ Recreational \_\_\_\_\_ purposes.
- 13. If changing the place of use and/or use made of water, describe how the consumptive use will not be increased. No increase in exposed groundwater surface acres will occur, therefore no increase in

evaporation loss amount or consumptive use will result.

(Please show any calculations here.)

14. It is requested that the maximum annual quantity of water be reduced to <u>No change</u> (acre-feet or million gallons).

- 15. It is requested that the maximum rate of diversion of water be reduced to No change gallons per minute (\_\_\_\_\_ c.f.s.).
- 16. The application must include either a topographic map or detailed plat. A U.S. Geological Survey Topographic Map, scale 1:24,000, is available through the Kansas Geological Survey, 1930 Constant Avenue, University of Kansas, Lawrence, Kansas 66047-3726 (www.usgs.gov). The map should show the location of the presently authorized point(s) of diversion. Distances North and West of the Southeast corner of the section must be shown. The presently authorized place of use should also be shown. Identify the center of the section, the section lines and the section corners and show the appropriate section, township, and range numbers on the map. In addition the following information must also be shown on the map.
  - a. If a change in the location of the point(s) of diversion is proposed, show:
    - The location of the proposed point(s) of diversion. Distances North and West of the Southeast corner of the section must be shown. Please be certain that the information shown on the map agrees with the information shown in Paragraph Nos. 9, 10 and 11 of the application.
    - 2) If the source of supply is groundwater, please show the location of existing water wells of any kind, including domestic wells, within ½ mile of the proposed well or wells. Identify each well as to its use and furnish name and mailing address of the property owner or owners. If there are no wells within ½ mile, please indicate so on the map.
    - 3) If the source of supply is surface water, the names and mailing addresses of all landowner(s) ½ mile downstream and ½ mile upstream from your property lines must be shown.
  - b. If a change in the place of use is desired, show the proposed place of use by crosshatching on the map. Please be certain that the information shown on the map agrees with the information shown in Paragraph No. 5 of the application.
- 17. Attach documentation to show the change(s) proposed herein will not impair existing water rights and relates to the same local source of supply as to which the water right relates. This information may include statements, plats, geology reports, well logs, test hole logs, and other information as necessary information to show the above. Additional comments may be made below.

The proposed application only relates to a change in use made of water from Industrial to Recreational

use with no changes to currently authorized and actual rate of diversion, quantity, place of use, point of

diversion and consumptive use.

18. If the proposed change(s) does not meet all applicable rules and regulations of the Kansas Water Appropriation Act, please identify the rules and regulations for which you request a waiver. State the reason why a waiver is needed and why the request should be granted. Attach documentation showing that granting the request will not impair existing water rights and will not prejudicially and unreasonably affect the public interest.

No apparent non-compliance issues

## IF MORE SPACE IS NEEDED, ATTACH ADDITIONAL SHEETS AS NECESSARY

49572 File No.

Any use of water that is not as authorized by the water right or permit to authorize water before the chief engineer approves this application is a violation of the Kansas Water Appropriation Act for which criminal or civil penalties may be assessed. Such violation is a class C misdemeanor, punishable by a fine not to exceed \$500 and/or a term of confinement not to exceed one month in the county jail. K.S.A. 82a-728(b). Civil penalties shall be not less than \$100 nor more than \$1,000 per violation. In the case of a continuing violation, each day such violation continues may be deemed a separate violation. In addition to these penalties the water right may be modified or suspended. K.S.A. 82a-737, as amended.

The application must be signed by all owners of the place of use authorized under the water right and his or her spouse, if married. Please indicate if there is no spouse. If land is being purchased under contract, the seller must sign as landowner until such time as the contract is completed.

In the event that all applicants cannot appear before one notary public, they may as necessary sign separate copies of the application before any notary public conveniently available to them. All copies signed in this manner shall be considered to be valid parts of the application.

If the request is signed on behalf of any Owner by someone with legal authority to do so (for example, an agent, one who has power of attorney, or an executor, executrix, conservator), it will be necessary to attach proper documents showing such authority.

I declare that I am an owner of the currently authorized place of use as identified herein, or that I represent all such owners and am authorized to make this application on their behalf, and declare further that the statements contained herein are true, correct, and complete. By filing this application I authorize the chief engineer to permanently reduce the quantity of water and/or rate of diversion as specified in sections 14 and 15 of this application. . .....)

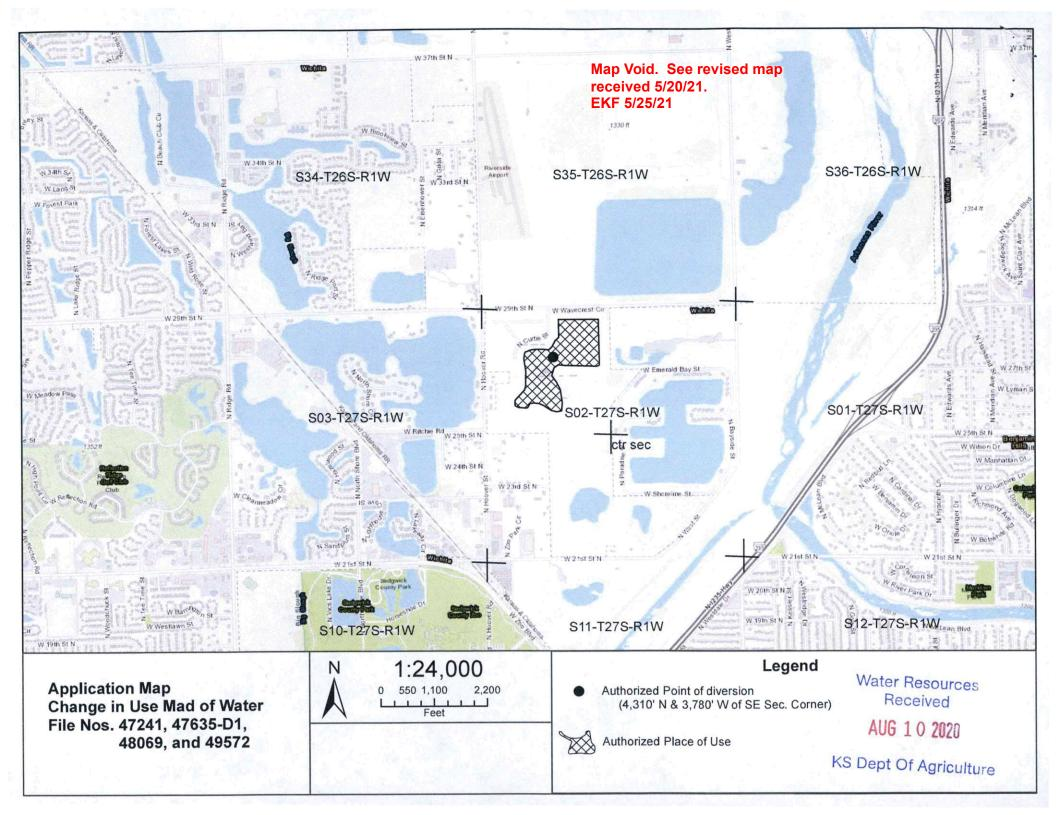
Dated at	WICHITA	_, Kansas, this	day of	HUJUST	, 20
				0	
5 1 1 1 1 1 1 1 1 1 1 1 1 1 1 1 1 1 1 1	(Owher)	·		(Spouse)	
	JARK PEN				
	JACK PEW (Please Print)			(Please Print)	
	(Owner)			(Spouse)	
	(Please Print)			(Please Print)	
	(Owner)	·		(Spouse)	
	(Please Print)			(Please Print)	
	ENGWICK SS				·
I hereby ce AUGUST	ertify that the foregoing application was s	igned in my p	presence and sworn to	before me this	day of
			maui	A. Sand	us
My Commissio	n Expires <u>June 27. 2024</u> .		A. MAUR	IE A. SANDERS	
		FEE SCHEDL	My Appt. Expire		
Each application fee	n to change the place of use, the point of dive set forth in the schedule below:	ersion or the use	made of the water under t	his section shall be ac	companied by the
(2) Ai	oplication to change a point of diversion 300 fe oplication to change a point of diversion more oplication to change the place of use oplication to change the use made of the wate	than 300 feet			\$200

Make check payable to Kansas Department of Agriculture.

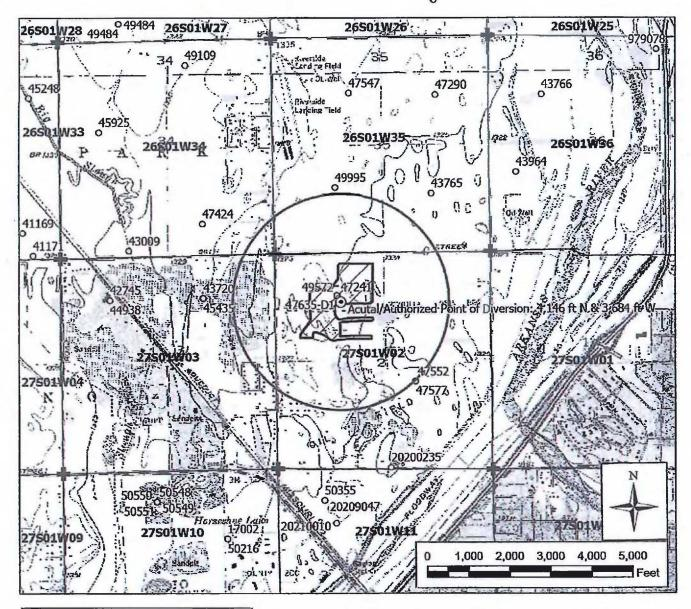
Water Resources Received

AUG 1 0 2020

KS Dept Of Agriculture



2880 N. Curtis Wichita, KS 67205 is preferred address



## Legend

- Water Appropriation
- Actual Point of Diversion
- Authorized Point of Diversion
- ☆ Domestic Well
- Section Line
- Authorized Place of Use

Water Appropriation, File Nos. 47241, 47635-D1, 48069 & 49572

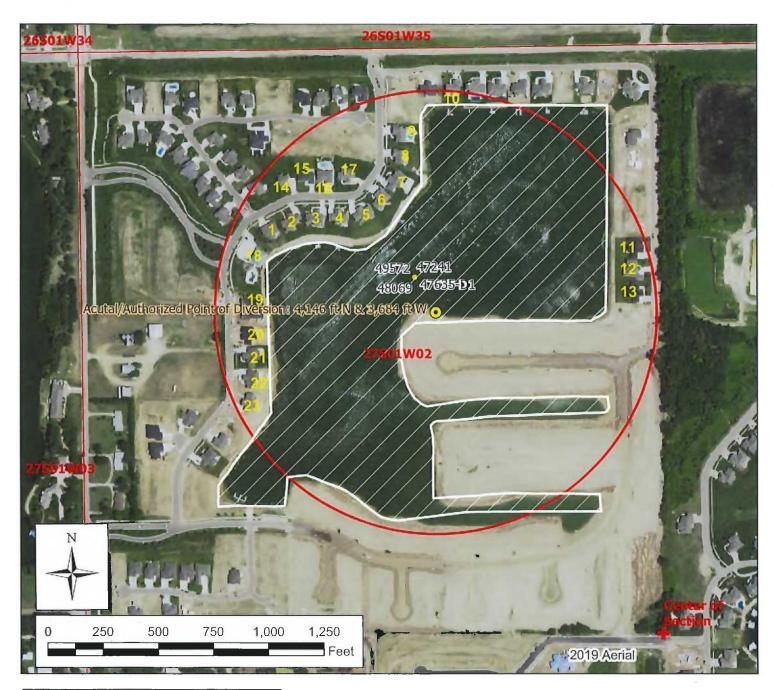
REVISED Change in UMW Application Map 2-27-1W // Sedgwick County

Due to the large number of domestic groundwater wells within one-half mile of the authorized point of diversion, assistance with a public notice is requested.

EKF/SFFO 1:24,000 scale 4/26/2021 Signature / Date

MAY 2 0 2021

Stafford Field Office Division of Water Resources



# Legend

- Water Appropriation
- Actual Point of Diversion
- Authorized Point of Diversion
- ☆ Domestic Well
- Section Line
- 1,000 ft Circle
- Authorized Place of Use

# Water Appropriation, File Nos. 47241, 47635-D1, 48069 & 49572

REVISED Change in UMW Application Map 2 2-27-1W // Sedgwick County

To the best of my knowledge, all groundwater wells within 1,000 feet of the authorized point of diversion have been shown.

```
MAY 1 0 2021
```

### Sandcrest Certification and Change Application

**Properties with Potential Domestic Wells** 

Within 1,000 feet of Geo-Graphic Center of Groundwater Pit

- 1. STEFFES STACEY & BRET MARCOTTE, 2904 N Curtis Street, Wichita, KS 67205
- 2. MURPHY DARY G & CULA K, 2908 N. Curtis Street, Wichita, KS 67205
- 3. LAUER DAVID K & LINDA K, 2912 N. Curtis Street, Wichita, KS 67205
- 4. KUBIK JASON R & CAREY L, 2916 N. Curtis Street, Wichita, KS 67205
- 5. PEREZ RAMON III & RUBY ANN, 2920 N. Curtis Street, Wichita, KS 67205
- 6. CLINTON CRAIG & LORI, 2924 N. Curtis Street, Wichita, KS 67205
- 7. FISCHER KAYLA M LIV TR, 2928 N. Curtis Street, Wichita, KS 67205
- 8. KOCUKOV ANDREW & ABBY, 2932 N. Curtis Street, Wichita, KS 67205
- 9. COTTINGHAM MICHAEL & MICHELLE, 2936 N. Curtis Street, Wichita, KS 67205
- 10. PEW FAM TR, 5117 N. Wavecrest, Wichita, KS 67205
- 11. CAMPBELL KEVIN D & PHYLLIS J, 4913 W Wavecrest CIR, Wichita, KS 67205
- 12. CARNEY MICHAEL J, 4909 W. Wavecrest CIR, Wichita, KS 67205

13. STEINER RODOLFO & FELICIA REV TR, 4905 W. Wavecrest CIR, Wichita, KS 67205

- 14. DIXON IAN, 2909 N. Curtis Street, Wichita, KS 67205
- 15. KINKAID SHAWN, 2913 N. Curtis Street, Wichita, KS 67205
- 16. ADAMS JULIE A & DOUGLAS H, 2917 N. Curtis Street, Wichita, KS 67205
- 17. ADAMS ROBERT C & JACKI K, 2921 N CURTIS ST, Wichita, KS 67205
- 18. SANDCREST HOMEOWNERS ASSOC, PO Box 75337, Wichita, KS 67275
- 19. THE AMENDED AND RESTATED JAY W RUSSELL, PO Box 75337, Wichita, KS 67275
- 20. ANDERS L LEE & ROXIE A, 607 N. Kingman Street, Haviland, KS 67059
- 21. BULIS THOMAS O & CAROLINE R, 2730 N. Curtis Street, Wichita, KS 67205
- 22. ARMSTRONG SHANE R & HOLLY E, 2725 N. Curtis Street, Wichita, KS 67205

23. CAHOONE RICHARD B & NATALIE R, 2722 N. Curtis Street, Wichita, KS 67205

#### RECEIVED

MAY 1 0 2021