Kansas Department of Agriculture Division of Water Resources

CHANGE: PD PU UMW WORKSHEET

P/D ONLY

1. File Number: 50166	2. Status Change Date: 10/13/2021	3. Change Num:	4. Field Office: 02	5. GMD:				
6. Status: ⊠ Approved ☐ Den	ied by DWR/GMD	Dismiss by Request/Failure to Return 7. Filing Date of Change: 7/26/2021						
8a. Applicant(s) New to system KEVIN N & KIM C KOHLS 76 27TH AVE MOUNDRIDGE KS 6710		8c. Landown New to sy	• •	Person ID Add Seq#				
				65698				
8b. Landowner(s) New to system □	Person ID 51074 Add Seq#	8d. WUC New to sy	/stem □ 8A	Person ID 51074 Add Seq#				
9. Documents and Enclosure(s): ⊠ D\	VR Meter(s) Date to Comp			to Comply: 12/31/21				
☐ Anti-Reverse Meter ☐ Meter☐ Conservation Plan Date Requir☐	Seal			Driller Copy				
10. Use Made of Water From:		To:_						
			Date Prepared: 9/30 Date Entered: 10/	/2021 By: li /14/2021 loody				

File N	o. 5016	6	11. Coun	ty: MP	Ва	asin: L l	ITTLE	ARK	ANSAS RIV	ER	Strea	m:	NA						Fo	ormation	n Code: 113	Special Use:	
	oints of Div	ersion													Rate a	and (Quanti	ty					
MOD															Α	Autho	orized			Additio	nal		
DEL ENT	PDIV	Qualifier	S	Т	R	ID		'N	'W	Co	omment (A	KA L	.ine)		Rate gpm		Qua a	ntity f		ate pm	Quantity af	Overlap PD Files	
DEL	88287	NW SE N	W 34	21	1W	3	3	8834	3790	GE	О ВАТТ	ID 2	182		800		20	0	8	00	135.860	NONE	
DEL	88288	SE NW N	W 34	21	1W	4	3	3981	3980	ВА	TT WELL	_ 1-4	BAT	T ID	2182	2						NONE	
DEL	88289	NW SE N	W 34	21	1W	5	3	8881	3902	ВА	TT WELL	_ 1-4	BAT	T ID	2182	2						NONE	
DEL	88290	NW SE NW	34	21	1W	6	3	3774	3676	ВА	TT WELL	_ 1-4	BAT	T ID	2182	2						NONE	
DEL	88291	NW SE NW	34	21	1W	7	3	3700	3603	ВА	TT WELL	_ 1-4	BAT	T ID	2182	2						NONE	
ENT	89098	SE NW NW	34	21	1W		4	1098	4445	GE	O BATI	ΓID	2264	4								NONE	
ENT	89099	NW SE NW	34	21	1W		4	1000	4445	ВА	TT WELL	_ 1-4	BAT	T ID								NONE	
ENT 8	39100	NW SE NW	34	21	1W		4	1198	4445	ВА	TT WELL	_ 1-4	BAT	T ID								NONE	
ENT	89101	NW SE NW	34	21	1W		4	1098	4545	ВА	TT WELL	_ 1-4	BAT	T ID								NONE	
ENT	89102	NW SE NW	34 ALL IN	21 SE NI		\ /	4	1098	4345	ВА	TT WELL	_ 1-4	BAT	T ID								NONE	
WAI	VER INC	LUDED	ALL III	OL IV																			
13. St	orage: Rate	e		_ NF	Qu	antity _				ac/	ft Add	lition	al Rate)					NF A	dditiona	l Quantity _		ac/ft
14. Liı	mitation:	af/yr at	gp	om (cfs	s) whe	n comb	oined	with file nur	nber(s) 200 A	F/Y	R CC)/MC	N #s	13	560,	2988	9 & 3	2154	NO CH	ANGE	
Li	mitation:		af/	yr at				gpm	(_ cfs) whe	n co	mbined	d with	file nu	umbe	er(s) _						
15. 5\	∕R Allocatio	n: Allocation	n Type	8	Start Ye	ar		5 YF	R Amount		Amoui	nt Un	nit	_	Base .	Acre	s		Comme	nt			
16. P	lace of Use				N	E1⁄4			NW1/4			SW¹⁄	4			s	E1/4		Total	Owne	r Chg?	Overlap Files	
MOD DEL ENT	PUSE	STR	R ID	NE 1/4	NW 1/4	SW 1/4	SE 1/4	NE 1⁄4	NW SW 1/4	SE 1/4	NE NV	v :	SW S	SE 1/4	NE 1/4	NW 1⁄4	SW 1/4	SE 1/4					
NO C	HANGE																						
	Acres: nents:	Year:		Minim	um Rea	sonab	le Qua	ntity:			•	•	•	•	·	•							

Kansas Department of Agriculture Division of Water Resources WAIVER REQUEST & WAIVER RULE WORKSHEET

File Number: <u>50,166</u>	FO: <u>2</u>	GMD: _	0

WAIVER REQUEST:

UMW	Date Requested	Rule ID	Applies	Rule Type	Rule Subtype				
IRR	7/26/2021	3	Statewide	Well Spacing Change Apps	Well to Well Spacing				
Rule Number	Date Granted	Date Denied	Justification:	<u> </u>					
K.A.R. 5-4-4(c)(1)(C)	10/13/2021			with a quantity limited to the senior files with all of the 154 acres authorized under the same ownership.					

WAIVER RULE (complete only if a new rule needs to be created):

Rule ID	Applicability	Туре	Subtype	Rule Number	Date Active	Date Inactive
				K.A.R.		

Date Prepared	By LI	
Date Entered	10/14/2021	Ву
	LMoody	

KANSAS DEPARTMENT OF AGRICULTURE Division of Water Resources M E M O R A N D U M

TO: Files DATE: October 6, 2021

FROM: Leslie Ireland RE: Appropriation of

Water

File No. 50,166

Kevin and Kim Kolhs filed an application on July 26, 2021 for approval to change the point of diversion, for a recently approved battery of four wells authorized for irrigation use in the Little Arkansas River Basin.

After the recent permitting of the referenced file, additional test holes at the authorized location of the NW½ SE½ NW¼, approximately 3,834 feet North and 3,790 feet West from the Southeast corner of Section 34 Township 21, Range 1 West, McPherson County it has been decided that there may be better water approximately 706 feet to the West. All wells of the battery will be relocated, and the geo-center updated to authorize the new location of the SE½ NW¼ NW¼, approximately 4,098 feet North and 4,445 feet West of the Southeast corner of Section 34 Township 21, Range 1 West, McPherson County. After discussion with the owner and Cameron Conant, Assistant Water Commissioner of the Stafford Field Office the owner is aware that the wells comprising the battery must comply with the definition of a battery as detailed in K.A.R. 5-1-1(n). The wells comprising the battery should be updated to show 100 feet N-S and 100 E-W variances.

The proposed locations and the geographical center of the battery are:

One (1) Well SE¼ NW¼ NW¼ 4,000'N & 4,445'W Sec 34-21S-1W One (1) Well SE¼ NW¼ NW¼ 4,198'N & 4,445'W Sec 34-21S-1W One (1) Well SE¼ NW¼ NW¼ 4,098'N & 4,545'W Sec 34-21S-1W One (1) Well SE¼ NW¼ NW¼ 4,098'N & 4,345'W Sec 34-21S-1W Geocenter SE¼ NW¼ NW¼ 4,098'N & 4,445'W Sec 34-21S-1W

The authorized limited quantity of 200 acre-feet (AF) at a total rate of 800 gallons per minute supplying an additional 135.860 AF when combined with File Nos. 13,560; 29,889 & 32,154 will remain as authorized.

The applicant has indicated there are two irrigation wells and three domestic wells located within one-half ($\frac{1}{2}$) mile of the proposed geographic center. The irrigation wells are those limited with the referenced file and the closest domestic well is also owned by the applicant. The other domestic well owners approximately 1320 feet Northwest and Southwest of the proposed geocenter were notified by letter dated September 15, 2021 as required by K.S.A. 82a-1906. As of today, no comments of any kind were received.

The location at the original application did not meet spacing to the water rights that share the place of use and limitations with the referenced file. The proposed change will move the requested geographic center more than 300 feet and will not improve the well to well spacing. A waiver was granted for the original permit due to common ownership and unlikely the water rights will be split from one another in the future. Also based on the rate and quantity associated with the senior rights and that proposed impairment for the functionality of the pivot is unlikely. The proposed location will move closer to two domestic wells, but the proposed location meets spacing to the nearby domestic wells by a wide margin. The change will reduce the spacing to the nearby irrigation wells to approximately 550 feet. A waiver K.A.R. 5-4-4 (c)

(1) (C) Well Spacing to the nearby irrigation wells has been requested reasoning which allowed the original permitting of the referenced file.	based	on the	same

RE: File No. 50,166 Page 2

The local source of supply does not appear to change as it remains in the Equus Beds Formation (Code 113) based on available information. A well log(s) will be a condition of the approval. Additionally, the transmittal letter will advise the owner to plug any test holes from the previously authorized location. It will also remind him the field inspection fee is still required.

Jeff Lanterman, Water Commissioner of the Stockton Field Office reviewed the proposed change and new application. He recommended their approval per his e-mail dated xxxx x, 2021.

A waterflow meter(s) and a water level measurement tubes are required. A check valve is required if any chemical or foreign substance is injected into the water through the diversion works.

Based on the above discussion, that the waiver is approved, the change appears to be reasonable, that impairment to existing water rights may not occur, and that no change in the local source of supply will occur, it has been recommended that the referenced application be approved.

Leslie Ireland

Environmental Scientist Water Appropriation Program

Redie Ireland

From: Lanterman, Jeff [KDA]

Sent: Fri 10/8/2021 3:00 PM

To: Ireland, Leslie [KDA]

Cc: Conant, Cameron [KDA]

Subject: FW: Review and Recommendation , File No. 50,166 Kolhs

Attachments: 50166 MEMO PD_battery_approp_2_0.doc, 50166 map update.pdf, 50166_5-4-4 Well

Battery Spacing Waiver to owners files.wpd.docx

Leslie;

I think this one can be approved. I guess will let him try this since there really isn't anything around but his own wells, but I bet this will eventually go away because we don't think the water is available.

Go ahead and approve it.

Thank You

Jeff

From: Conant, Cameron [KDA] < Cameron. Conant@ks.gov>

Sent: Friday, October 8, 2021 1:57 PM

To: Lanterman, Jeff [KDA] < Jeff.Lanterman@ks.gov>

Subject: FW: Review and Recommendation, File No. 50,166 Kolhs

Jeff, can you make time to look this over or do you want to just discuss it? This was a new app approved not long ago, it was a little complicated as it was requesting a new battery of wells tucked in some permitted wells that had very small rate and quantity. The new owner/applicant is trying to squeeze a little bit of water out of the area to make a small scaled, low pressure system work for some irrigation. He is the only wells within a 2 mile circle. He does not meet spacing to his own domestic well and to his own, old permitted wells so a spacing waiver is needed (same as on the new app that was recently approved).

This is a change to move the geo center 700' to a spot that the drillers believe will be more productive than the original location. As said before, there are no permitted wells within the 2 mile circle and the nearest domestic not owned by the applicant is well over a ¼ mile away and has had no comments with either application. The owner understands this is a rough area, he isn't expecting much and I think the drillers are being honest with him too. There is a reason nothing else is developed here. That said, we approved the new app just a year ago, I see no reason why we don't move forward with approval of this change app to let him see if he can make a go of some limited irrigation here.

He has drillers lined up and ready to go, are you comfortable with recommending approval here and moving it on with the hopes that he can take advantage of the drillers sudden readiness to complete the job? If so, pass on to Leslie. Thanks,

Cameron

From: Ireland, Leslie [KDA] < Leslie.Ireland@ks.gov >

Sent: Wednesday, October 6, 2021 4:23 PM

To: Lanterman, Jeff [KDA] < <u>Jeff.Lanterman@ks.gov</u>>
Cc: Conant, Cameron [KDA] < <u>Cameron.Conant@ks.gov</u>>
Subject: Review and Recommendation , File No. 50,166 Kolhs

Jeff,

Please let me know if you could recommend this change in PD for this new appropriation that didn't work the first time. There is still a spacer waving to his files and he is moving closer to the domestics. The notification of the

nearbys did not result in any comments of any kind. Along with the summary memo, an updated map and the waiver have been attached for your review.

As always comments and concerns are welcome.

Thank you for yours and Cameron's review and comments.

Leslie Ireland Environmental Scientist Change Application Unit Division of Water Resources



Submit To: CHIEF ENGINEER
Division of Water Resources
Kansas Department of Agriculture
1320 Research Park Drive
Manhattan, Kansas 66502
http://agriculture.ks.gov/dwr

APPLICATION FOR APPROVAL TO CHANGE THE PLACE OF USE, THE POINT OF DIVERSION OR THE USE MADE OF THE WATER UNDER AN EXISTING WATER RIGHT



Filing Fee Must Accompany the Application (Please refer to Fee Schedule on signature page of application form.)

Paragraph Nos. 1, 2, 3, 4 & 8 must be completed. Complete all other applicable portions. A topographic map or detailed plat showing the authorized and proposed points(s) of diversion and /or place of use must accompany this application.

1.	Application is hereby ma	de for approval of the Chief Engineer to change the
		☐ Place of Use
	(Check one or more)	□ Point of Diversion
		☐ Use Made of Water
		File No. <u>50166</u>
2.	Name of applicant: Kevi	ı Kohls
	Address: 76 27th Avenue	
	City, State and Zip: Mou	ndridge, KS 67107-7467
	Phone Number: (316)68	0-2186 E-mail address: KohlsKevinN@outlook.com
	What is your relationship	to the water right; 🖂 owner 🔲 tenant 🔲 agent 🔲 other? If other, please explain
	Name of water use corre	spondent: Kevin N & Kim C Kohls
	Address: 76 27th Avenu	9
	City, State and Zip: Mou	ndridge, KS 67107-7467
	Phone Number: (316-68	0-2186) E-mail address: KohlsKevinN@outlook.com
3.	The change(s) proposed	herein are desired for the following reasons (please be specific): After the completion of additional
	test holes it has been de	cided that there may be better water at this new location, so all 4 battery wells will be relocated
	and the geo-center must	be moved accordingly.
	The change(s) (was) (wi	ll be) completed by <u>as soon as app is approved and we can get scheduled with the well drillers.</u> (Date)
F.C	or Office Use Only: O2 GMD Meets Ode CGT	K.A.R. 5-5-1 (YES / NO) Use IRR Source G S County MP By BMM Date TR# Receipt Date Theck # 104

Application complete: Reviewer:

10/11/2021 Lireland 7/26/2021 LMoody

																	o. <u>5016</u>		
1. The	prese	ntly au	thorize	ed plac	ce of u	ıse is:										JUL	26 2	2021	
	Owne	r of La	nd —	NAM	E: <u>Ke</u>	vin N	& Kim	C Kol	hls										
			AD	DRES	S: <u>76</u>	27th /	Avenu	e, Moi	undrid	ge, KS	6710	7-746	7		KS D	EPTO	FAGRI	CULTU	RE
				NE	1/4			NV	V1/4			SW	V1/4			SE	1/4	,	TOTAL
Sec.	Twp.	Range	NE1/4			SE1/4	NE1/4	NW1/4		SE1/4	NE1/4	NW1/4	SW1/4	SE1/4	NE1/4	ACRES			
24	210	110/	,				40	34	40	40									154
34	21S	1W					40	34	40	40									104
ist any	other	water r	ights t	hat co	ver th	is plac	e of u	se. <u>13</u>	560, 2	9889,	3215	4 (con	nplete	p/u ov	erlap	with a	II files)		
	Owne	er of La	nd —	NAM	E:														
-				NE					V1/4			S/V	V1/4			91	=1/4		TOTAL
Sec.	Twp.	Range	NE1/4	NW¼		SE1/4	NE1/4	NW1/4		SE1/4	NE1/4	NW1/4		SE1/4	NE1/4	NW1/4		SE1/4	ACRES
-												_							
ist any	other	water i	ights t	hat co	ver th	is plac	ce of u	se											
•	(If the	re are	more	than tv	vo lan	downe	ers, at	tach a	dditior	al she	ets as	nece	ssary.)					
5. It is	nrono	sed tha	at the	nlago	of uso	ho oh	angor	l to:											
J. 11 18								1 10.											
	Owne	er of La							-1										
			AD	DRES	SS: <u>NC</u>) CHA	NGE												
					E1/4				№ 4				V¼				E1/4		TOTAL ACRES
Sec.	Twp.	Range	NE1/4	NW1/4	SW1/4	SE1/4	NE1/4	NW¼	SW1/4	SE1/4	NE1/4	NW¼	SW1/4	SE1/4	NE1/4	NW1/4	SW1/4	SE1/4	
			<u> </u>																
List any	other	water	rights	that co	over th	is pla	ce of u	ıse. <u></u>											
	Owne	er of La	nd —	NAM	IE: <u></u>														
			AD	DRES	SS: <u></u>														
				NE	=1/4			N\	N1/4			SV	N ¹ / ₄			SI	E¼		TOTAL
Sec.	Twp.	Range	NE1/4	NW1/4	SW1/4	SE1/4	NE1/4	NW1/4	SW1/4	SE1/4	NE1/4	NW1/4	SW1/4	SE1/4	NE1/4	NW1/4	SW1/4	SE1/4	ACRES

List any other water rights that cover this place of use. --

File No. 50466021

	miorizea point(s	s) of diversion is 1 geo-c	enter comprised	l of 4 pumps, 4 wells, and (Provide description and শঞ্জিট	d 4 motors	ITUDE.
The proposed po	oint(s) of diversi	on is <u>1 geo-center comr</u>	orised of 4 pump	s, 4 wells, and 4 motors (Provide description and numb		LIUKE
List all presentl	y authorized p	oint(s) of diversion:		(rovido documption and name	or or points,	
Presently author	rized point of	diversion: (GEOCE	NTER)			
One in the	NW	Quarter of the	SE	Quarter of the	NW	Quarter
of Section	34	, Township	21	South, Range	11	(W),
in McPherson	Cou	unty, Kansas, <u>3834</u>	feet North	3790 feet West of S	outheast corner	of section.
Authorized Rate	200 acre-feet (I	limited) Authorized Qu	antity <u>800 GPM</u>			
(DWR use only:	Computer ID	No. 3 GI	PS	feet North	feet We	st)
☐ This point w	ill not be chan	ged 🛛 This point wi	ll be changed a	s follows:		1
Proposed point	of diversion:	Complete only if chan	ge is requeste	(GEOCENTER)		
One in the	SE	Quarter of the	NW	Quarter of the	NW	Quarter
				South, Range		
in McPherson	Coı	unty, Kansas, <u>4048</u>	feet North	4395 feet West of S	outheast corne	r of section.
Proposed Rate_	no change	Proposed Quantity	no change	4445' 8/9/2021		
This point is:	Additional Well	☐ Geo Center List	other water right	s that w <mark>ll use this po</mark> int <u>i</u>	none	
Per email of 8/	11/2021 Came	eron Conant the exact	wells of the b	attery will be drilled to	comply with 5	-1-1(n)
Presently author						
One in the		Quarter of the		Quarter of the		Quarter
of Section		, Township		South, Range		(E/W),
				feet West of S	outheast corne	r of section.
		Authorized Quantity				
(DWR use only:	Computer ID	No GI	PS	feet North is follows: I'd say you can they won't matter	feet We	st)
☐ This point w	ill not be chan	ged 🔲 This point wi	II be changed a	s follows: I'd say you can they won't matter	put one 100° N, 100° in the end.	S, 100° E, and 100°
Proposed point	of diversion:	(Complete only if chan	ge is requeste	Cameron 8/11/20	21 email	
One in the		Quarter of the		Quarte 10 th 10 1/202		Quarter
				South, Range		
in	Coi	unty, Kansas,	feet North	feet West of S	outheast corne	r of section.
Proposed Rate _		Proposed Quantity _			NONE	
This point is:						
	Additional Well	☐ Geo Center List	other water right	— ts that will use this point .	LI/DWR	
	Additional Well	I ☐ Geo Center List	other water righ		LI/DWR	·
Presently author	orized point of	diversion:		ts that will use this point		
Presently autho	orized point of	diversion:Quarter of the		ts that will use this point Quarter of the		
Presently autho	orized point of	diversion:Quarter of the		ts that will use this point		
Presently author One in the of Section	orized point of	diversion: Quarter of the , Township		ts that will use this point Quarter of the		(E/W),
Presently authoronome in Authorized Rate	prized point of	diversion: Quarter of the, Township unty, Kansas, Authorized Quantity	feet North	Quarter of theSouth, Rangefeet West of S	Southeast corne	r of section.
Presently authoronome in Authorized Rate	prized point of	diversion: Quarter of the, Township unty, Kansas, Authorized Quantity	feet North	Quarter of theSouth, Rangefeet West of S	Southeast corne	r of section.
Presently author One in the of Section in Authorized Rate (DWR use only:	Computer ID	diversion: Quarter of the, Township unty, Kansas, Authorized Quantity	feet North	Quarter of the South, Range feet North	Southeast corne	r of section.
Presently authoromatics One in the of Section in Authorized Rate (DWR use only: This point with	Computer ID	diversion: Quarter of the, Township unty, Kansas, Authorized Quantity No Gl ged	feet North PS _ II be changed a	Quarter of the South, Range feet West of S	Southeast corne	r of section.
Presently author One in the of Section in Authorized Rate (DWR use only: This point with	Computer ID ill not be change of diversion:	diversion: Quarter of the, Township unty, Kansas, Authorized Quantity No GI ged □ This point wi	feet North PS II be changed a	Quarter of the South, Range feet West of S feet North as follows:	Southeast corne	(E/W), r of section. st)
Presently authoronome in	Computer ID ill not be change of diversion:	diversion: Quarter of the, Township unty, Kansas, Authorized Quantity No GI ged	feet North PS II be changed a	Quarter of the South, Range feet West of S feet North is follows:	Southeast corne	r of section. st) Quarter
Presently author One in the of Section in Authorized Rate (DWR use only: This point with Proposed point One in the of Section	Computer ID ill not be change of diversion:	diversion: Quarter of the, Township unty, Kansas, Authorized Quantity No Gl ged	feet North PS _ II be changed a	Quarter of the South, Range feet West of S feet North as follows: d) Quarter of the South, Range	Southeast corne	(E/W), r of section. st) Quarter (E/W),
Presently author One in the of Section in Authorized Rate (DWR use only: This point with One in the of Section in	Computer ID ill not be change of diversion:	diversion: Quarter of the, Township unty, Kansas, Authorized Quantity No Gl ged	feet North PS II be changed a ge is requested	Quarter of the South, Range feet West of S feet North s follows: Quarter of the South, Range feet West of S	Southeast corne	(E/W), r of section. st) Quarter (E/W),
Presently author One in the of Section in Authorized Rate (DWR use only: ☐ This point with Proposed point One in the of Section in Proposed Rate	Computer ID ill not be change of diversion:	diversion: Quarter of the, Township unty, Kansas,Authorized Quantity NoGl ged	feet North PS III be changed a age is requested feet North	Quarter of the South, Range feet West of S feet North s follows: Quarter of the South, Range feet West of S	Southeast corne	(E/W), r of section. st) Quarter (E/W), r of section.

been any wells fully completed at the currently authorized location, so nothing needs done. Test holes will be plugged.

IF MORE SPACE IS NEEDED, ATTACH ADDITIONAL SHEETS AS NECESSARY

JUL 2 6 2021

File No. 50166
KS DEPT OF AGRICULTURE

12.	The	e pre	sently authorized use of water is for <u>Irrigation</u>	purposes.
	It is	s pro	posed that the use be changed to <u>No change</u>	purposes.
13.	If c	hang	ing the place of use and/or use made of water, describe how the consumpti	ve use will not be increased.
	N/A	\-The	e place of use and the use made of water will not change with this application	n.
	(Ple	ease s	show any calculations here.)	
14.	It is	s req	uested that the maximum annual quantity of water be reduced to n/a	(acre-feet or million gallons).
15.	It is	s req	uested that the maximum rate of diversion of water be reduced to n/a	gallons per minute (<u>n/a</u> c.f.s.).
16.	1:2 Kar Dis	4,00 nsas stanc	olication must include either a topographic map or detailed plat. A U.S. Geo, is available through the Kansas Geological Survey, 1930 Constant A 66047-3726 (www.usgs.gov). The map should show the location of the pes North and West of the Southeast corner of the section must be shown also be shown. Identify the center of the section, the section lines and the stownship, and range numbers on the map. In addition the following information.	venue, University of Kansas, Lawrence, presently authorized point(s) of diversion. The presently authorized place of use section corners and show the appropriate
	a.	If a	change in the location of the point(s) of diversion is proposed, show:	
		1)	The location of the proposed point(s) of diversion. Distances North and W must be shown. Please be certain that the information shown on the m Paragraph Nos. 9, 10 and 11 of the application.	est of the Southeast corner of the section ap agrees with the information shown in
		2)	If the source of supply is groundwater, please show the location of ex-domestic wells, within $\frac{1}{2}$ mile of the proposed well or wells. Identify each mailing address of the property owner or owners. If there are no wells with	well as to its use and furnish name and
		3)	If the source of supply is surface water, the names and mailing addresse and $\frac{1}{2}$ mile upstream from your property lines must be shown.	s of all landowner(s) ½ mile downstream
	b.	If a	change in the place of use is desired, show the proposed place of use batain that the information shown on the map agrees with the information shown	y crosshatching on the map. Please be vn in Paragraph No. 5 of the application.
17.	loc	al so Il log	documentation to show the change(s) proposed herein will not impair exist ource of supply as to which the water right relates. This information may in s, test hole logs, and other information as necessary information to show the low.	clude statements, plats, geology reports,
	The	e pro	posed change is moving the geo-center 642' NW, so this is considered same leads to the considered same	ocal source. Also, the new test holes show
	sha	ale at	~60-70 feet deep which is the same as the original log sent with the new app. S	See additional spacing comments on #18.
18.	ide req	ntify uest	roposed change(s) does not meet all applicable rules and regulations of the the rules and regulations for which you request a waiver. State the reas should be granted. Attach documentation showing that granting the reque prejudicially and unreasonably affect the public interest.	on why a waiver is needed and why the
	<u>K.A</u>	A.R.	5-4-4 (c) (1) (C) Well Spacing. The location at the original application did no	ot meet spacing to other water rights that
	sha	are th	nis same place of use. A waiver was granted as this is common ownership	and unlikely the water rights will be split
	froi	m or	e another in the future based on the low rate and quantity associated with	the senior rights. The proposed location
	is r	movi	ng closer to two domestic wells, but the proposed location meets spacing	to the nearby domestic wells by a wide
	ma	rain	We request a waiver of the above reg based on the same reasoning which	allowed approval of the original file.

JUL 2 6 2021

Megan Zielke NOTARY PUBLIC STATE OF KANSAS

My Appt. Exp.

File No. 50166 KS DEPT OF AGRICULT THE

Any use of water that is not as authorized by the water right or permit to authorize water <u>before</u> the chief engineer approves this application is a violation of the Kansas Water Appropriation Act for which criminal or civil penalties may be assessed. Such violation is a class C misdemeanor, punishable by a fine not to exceed \$500 and/or a term of confinement not to exceed one month in the county jail. K.S.A. 82a-728(b). Civil penalties shall be not less than \$100 nor more than \$1,000 per violation. In the case of a continuing violation, each day such violation continues may be deemed a separate violation. In addition to these penalties the water right may be modified or suspended. K.S.A. 82a-737, as amended.

The application must be signed by all owners of the place of use authorized under the water right and his or her spouse, if married. Please indicate if there is no spouse. If land is being purchased under contract, the seller must sign as landowner until such time as the contract is completed.

In the event that all applicants cannot appear before one notary public, they may as necessary sign separate copies of the application before any notary public conveniently available to them. All copies signed in this manner shall be considered to be valid parts of the application.

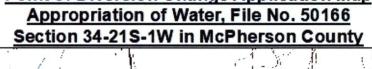
If the request is signed on behalf of any Owner by someone with legal authority to do so (for example, an agent, one who has power of attorney, or an executor, executrix, conservator), it will be necessary to attach proper documents showing such authority.

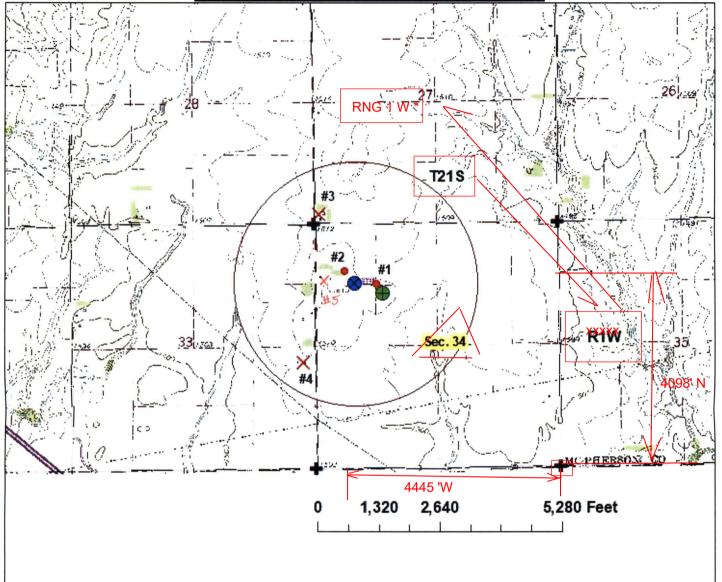
I declare that I am an owner of the currently authorized authorized to make this application on their behalf, and complete. By filing this application I authorize the chief	d declare furt	her that th	e statemen	ts contain	ed herein are true	e, correct, and
as specified in sections 14 and 15 of this application.	engineer to p	ermanentry	reduce the	quantity (or water and/or ra	te of diversion
Dated at New ton	_, Kansas, this	19	day of	July		2021
Levin N. Kohh				/		
(Owner)				(Spor	use)	
_ Kevin N. Kohls						
(Please Print)				(Please	Print)	
Tum Tohls						
(Owner)		1		(Spor	use)	
_Kim C Kohls						
(Please Print)				(Please	Print)	-
(Owner)				(Spot	ıse)	
	MANAGEMENT OF THE PARTY OF THE	Moga	n Zielke			
(Please Print)	Å	NOTAR	n Zielke Y PUBLI	C. (Please	Print)	
State of Kansas		STATE C	F KANS	AS:		
County of Harvey		Appt. Exp.		u		
I hereby certify that the foregoing application was significant	gned in my	presence a	and sworn	to before	me this 19	day of
			Ling	11 he	1110	
My Commission Expires 120 22.			rigo	Notary	ublic	
	FEE SCHED	ULE				
Each application to change the place of use, the point of diver application fee set forth in the schedule below:	rsion or the us	e made of th	ne water und	der this sect	ion shall be accom	panied by the
 (1) Application to change a point of diversion 300 fee (2) Application to change a point of diversion more the change of the place of use (4) Application to change the use made of the water 	han 300 feet.		********		• • • • • • • • • • • • • • •	<mark>\$200</mark> \$200
Make check payable to Kansas Department of Agriculture						

Point of Diversion Change Application Map

JUL 2 6 2021

KS DEPT OF AGRICULTURE





- current geo-center for 50166 (3834'N & 3790'W)
- proposed geo-center for 50166

4048'N & 4395'W)

Feet distances updated per BMM to 4098 'N & 4445'W li/DWR 9/15/2021

- permitted water rights
- section corners

X domestic wells

1/2 mile circle around proposed p/d

nearby wells w/in 1/2 mile of existing well:

- #1: Water Right, File No. 13560-owned by applicant
- #2: Water Right, File No. 29889 & 32154-owned by applicant
- #3: Domestic well Ron Schmitt 102 27th Avenue, Moundridge, KS 67107
- #4: Domestic well Leon Cockrum 45 27th Avenue, Moundridge, KS 67107

#5: Domestic Well Owned by applicant

By signing below I agree that all wells, inlcuding domestic, within 1/2 mile of the point of diversion have been shown on the map.

1 inch = 2.000 feet

Kerin N. Kohb

19-JUL-2021 date

map created on 7/12/21 scale 1:24,000

Notification complete

10/11/2021 LI/DWR

JUL 2 6 2021

Appropriation of Water, File No. 50166

Section 34-21S-1W in McPherson County KS DEPT OF AGRICULTURE T21S #1 R₁W Sec. 34 1.320 2640

- current geo-center for 50166 (3834'N & 3790'W)
- proposed geo-center for 50166 (4048'N & 4395'W)
 - X domestic wells
 - permitted water rights
- ♣ section corners

1/2 mile circle around proposed p/d

nearby wells w/in 1/2 mile of existing well:

- #1: Water Right, File No. 13560-owned by applicant
- #2: Water Right, File No. 29889 & 32154-owned by applicant
- #3: Domestic well Ron Schmitt 102 27th Avenue, Moundridge, KS 67107
- #4: Domestic well Leon Cockrum 45 27th Avenue, Moundridge, KS 67107

#5: Domestic well owned by applicant



By signing below I agree that all wells, inlouding domestic, within ½ mile of the point of diversion have been shown on the map.

Kevin N. Kohb

19-JUL-2021

date

1 inch = 1,167 feet

map created on 7/12/21 scale 1:14,000

1320 Research Park Drive Manhattan, KS 66502 785-564-6700 www. agriculture.ks.gov



900 SW Jackson, Room 456 Topeka, KS 66612 785-296-3556

Mike Beam, Secretary

Laura Kelly, Governor

July 29, 2021

KEVIN KOHLS 76 27TH AVENUE MOUNDRIDGE KS 67107

RE:

File No(s). 50166

Dear Sir or Madam:

The Division of Water Resources (Division) has received your application(s) to change the place of use, point of diversion or use made of water for the file number(s) referenced above. Please be aware that the Division may have a large number of pending applications on hand at times and makes every attempt to process them in the order in which they are received. You will be contacted if additional information is required.

Please note, this letter only acknowledges receipt of your application(s) and does not guarantee approval. In accordance with the provisions of the Kansas Water Appropriation(s) Act, the use of water as proposed prior to approval of the application(s) is unlawful.

Additional information about the process may be found on our website at <u>agriculture.ks.gov/divisions-programs/dwr</u>. If you have any other questions, please contact our office at 785-564-6640 or your local Stafford Field Office at 620-234-5311. If you call, please reference the file number so we can help you more efficiently.

Sincerely,

Kristen Baum

New Applications and Changes Supervisor

Water Appropriation Program

Krister a Baum



KANSAS DEPARTMENT OF AGRICULTURE Mike Beam, Secretary of Agriculture

DIVISION OF WATER RESOURCESEarl D. Lewis Jr., Chief Engineer

APPROVAL OF APPLICATION FOR CHANGE IN POINT OF DIVERSION APPROPRIATION OF WATER FILE NO. 50,166

The Chief Engineer, Division of Water Resources, Kansas Department of Agriculture, after due consideration of the written application of Kevin N. & Kim C. Kohls, 76 27th Avenue, Moundridge Kansas 67107, received in this office on July 26, 2021, for approval of a change in the location of the point of diversion under Approval of Application, File No. 50,166, for permit to appropriate water for beneficial use, finds that the change is reasonable and will not impair existing rights, that the change relates to the same local source of supply and that the application should be and is hereby approved.

The effective date of the change shall be the date this order is executed by the Chief Engineer, after which the authorized location of the point of diversion shall be:

a battery of four (4) wells with a geographic center located in the Southeast Quarter of the Northwest Quarter (SE½ NW½ NW½) of Section 34, more particularly described as being near a point 4,098 feet North and 4,445 feet West of the Southeast corner of said section, in Township 21 South, Range 1 West, McPherson County, Kansas,

located substantially as shown on the map accompanying the application to change the point of diversion.

The point of diversion described herein as a battery of four (4) wells is further limited such that the wells shall be located within a three hundred (300) foot radius circle, in the same local source of supply.

Installation of the works for diversion of water shall be completed on or before December 31, 2021, or within any authorized extension of time. The applicant shall notify the Chief Engineer of the Division of Water Resources, Kansas Department of Agriculture, when construction of the works for diversion has been completed.

All wells with a diversion rate of 100 gallons per minute or more drilled under the authority of this order shall have a tube or other device installed in a manner acceptable to, and in accordance with specifications adopted by, the Chief Engineer. This tube or device shall be suitable for making water level measurements and shall be maintained in a condition satisfactory to the Chief Engineer.


All diversion works into which any type of chemical or other foreign substance will be injected into the water pumped from the diversion works shall be equipped with an in-line, automatic, quick-closing check valve capable of preventing pollution of the source of the water supply. The type of valve installed shall meet specifications adopted by the Chief Engineer and shall be maintained in an operating condition satisfactory to the Chief Engineer.

RE: File No. 50,166 Page 2

The appropriation right owner shall properly install an acceptable water meter on the diversion works authorized under this water right, prior to the use of water, in strict accordance with the Kansas Administrative Regulations 5-1-4 through 5-1-12 adopted by the Chief Engineer. The water right owner shall notify the Chief Engineer when installation of the water meter has been completed. The water right owner shall maintain the water meter in an operating condition satisfactory to the Chief Engineer, at all times during diversion of water and shall maintain records from which the total quantity of water diverted may be determined. The water right owner shall also report the reading of said water meter and the total quantity of water diverted annually to the Chief Engineer. Such records shall be furnished to the Chief Engineer by March 1 following the end of each calendar year.

In all other respects, the Approval of Application, File No. 50,166 for permit to appropriate water for beneficial use, is as stated and set forth in the approval dated November 15, 2018.

Ordered this 13 day of October, 2021, in Manhattan, Riley County, Kansas.



Earl D. Lewis Jr, P.E.

Chief Engineer

Division of Water Resources Kansas Department of Agriculture

State of Kansas

County of Riley

The foregoing instrument was acknowledged before me this 3 day of Earl D. Lewis Jr., P.E., Chief Engineer, Division of Water Resources, Kansas Department of Agriculture.

MELINDA JENNINGS My Appointment Expires April 7, 2025

RE: File No. 50,166 Page 3

RIGHT TO A HEARING AND TO ADMINISTRATIVE REVIEW

If you are aggrieved by this Order, then pursuant to K.S.A. 82a-1901, you may request an evidentiary hearing before the Chief Engineer or request administrative review by the Secretary of Agriculture. Failure to request an evidentiary hearing before the Chief Engineer does not preclude your right to administrative review by the Secretary.

To obtain an evidentiary hearing before the Chief Engineer, a written request for hearing must be filed within 15 days after service of this Order as provided in K.S.A. 77-531 (i.e., within a total of 18 days after this Order was mailed to you), with: Kansas Department of Agriculture, Attn: Legal Division, 1320 Research Park Drive, Manhattan, Kansas 66502, FAX 785-564-6777.

If you do not file a request for an evidentiary hearing before the Chief Engineer, you may petition for administrative review of the Order by the Secretary of Agriculture. A petition for review shall be in writing and state the basis for requesting administrative review. The request for review may be denied if the request fails to clearly establish factual or legal issues for review. See K.S.A. 77-527. The petition must be filed within 30 days after service of this Order as provided in K.S.A. 77-531 (i.e., within a total of 33 days after this Order was mailed to you), and be filed with: Secretary of Agriculture, Attn: Legal Division, Kansas Department of Agriculture, 1320 Research Park Drive, Manhattan, Kansas 66502, FAX 785-564-6777.

If neither a request for an evidentiary hearing nor a petition for administrative review is filed as set forth above, then this Order shall be effective and become a final agency action as defined in K.S.A. 77-607(b). Failure to timely request either an evidentiary hearing or administrative review may preclude further judicial review under the Kansas Judicial Review Act.

CERTIFICATE OF SERVICE

	On this	day of	,	,	2021, I hereby	certify	that t	he	foregoing	Approval	of
Applica	ation for Cha	nge in Point of Diversion,	, File No. 5	50),166, dated					was maile	b
postage prepaid, first class, US mail to the following:											
76 271	I N & KIM C I TH AVE IDRIDGE KS										
With p	hotocopies to	o :									
Staffor	d Field Office	Э									

Division of Water Resources



KANSAS DEPARTMENT OF AGRICULTURE

Mike Beam, Secretary of Agriculture

DIVISION OF WATER RESOURCESEarl D. Lewis Jr., Chief Engineer

WAIVER OF REGULATION K.A.R. 5-4-4(c)(1)(C)

Date: October 13, 2021

Re: File No. 50,166

- 1. That K.A.R. 5-4-4(c)(1)(C) states in part an application to change the point of diversion shall meet the spacing requirements established by K.A.R. 5-4-4 or not decrease the distance to other wells by more than 300 feet, and that well spacing shall be sufficient to prevent direct impairment in this case 1,320 feet to non-domestic wells in the Equus Beds aquifer.
- 2. The owner has requested a waiver of the stated 1,320 feet of well to well spacing due to File No. 50,166 requesting to move approximately 706 feet to a more productive location placing the battery of four wells closer to senior files that serve the same place of use with a quantity limited to the senior files with all of the 154 acres authorized under the same ownership.
- 3. That a waiver of K.A.R. 5-4-4(c)(1)(C) will not prejudicially or unreasonably affect the public interest and should not impair any existing water rights.

ARL D. LEWIS, JR., P.E.

CHIEF ENGINEER

Comments:

Earl D. Lewis Jr. P.E. Chief Engineer

Division of Water Resources
Kansas Department of Agriculture

1320 Research Park Drive Manhattan, KS 66502 785-564-6700 www. agriculture.ks.gov



900 SW Jackson, Room 456 Topeka, KS 66612 785-296-3556

Mike Beam, Secretary

Laura Kelly, Governor

October 18, 2021

KEVIN N & KIM C KOHLS 76 27TH AVE MOUNDRIDGE KS 67107

RE: Appropriation of Water, File No. 50,166

Dear Mr. and Mrs. Kohls:

Enclosed is the order executed by the Chief Engineer, Division of Water Resources, Kansas Department of Agriculture, approving the application for change under the above referenced file.

Your attention is directed to the enclosures and to the terms, conditions, limitations, and requirements specified in this approval. Please note that all wells drilled under the authority of this approval must have a tube or other device installed in a manner acceptable to, and in accordance with specifications adopted by, the Chief Engineer. An acceptable water flowmeter must be installed on the diversion works authorized by this approval prior to using water.

Please return the required and enclosed form *Notification of Completion of the Diversion Works and/or Installation of the Required Meters* as soon as these actions are completed. This form will need to be accompanied with the statutory completion fee, currently \$400.00, once the diversion works have been completed. Failure to complete the diversion works within the time allowed, currently December 31, 2021, or within any authorized extension of time thereof, will result in dismissal of the permit. If you need an extension of time, you must request it before the deadline for completion set forth in the permit. Any request for an extension of time must be accompanied by the statutorily required fee, which is currently \$100.00.

Any abandoned water wells must be plugged in accordance with the requirements of Article 30 of the Rules and Regulations as adopted by the Kansas Department of Health and Environment (KDHE).

If you have any questions or need assistance with any of these requirements, please contact our office at 785-564-6640 or your local Stafford Field Office at 620-234-5311. If you call, please reference the file number so we can help you more efficiently.

Sincerely,

Kristen A. Baum

New Applications and Changes Supervisor

Division of Water Resources

Krister a Baum

KAB:LI: Enclosure(s)

pc: Stafford Field Office

RIGHT TO A HEARING AND TO ADMINISTRATIVE REVIEW

If you are aggrieved by this Order, then pursuant to K.S.A. 82a-1901, you may request an evidentiary hearing before the Chief Engineer or request administrative review by the Secretary of Agriculture. Failure to request an evidentiary hearing before the Chief Engineer does not preclude your right to administrative review by the Secretary.

To obtain an evidentiary hearing before the Chief Engineer, a written request for hearing must be filed within 15 days after service of this Order as provided in K.S.A. 77-531 (i.e., within a total of 18 days after this Order was mailed to you), with: Kansas Department of Agriculture, Attn: Legal Division, 1320 Research Park Drive, Manhattan, Kansas 66502, FAX 785-564-6777.

If you do not file a request for an evidentiary hearing before the Chief Engineer, you may petition for administrative review of the Order by the Secretary of Agriculture. A petition for review shall be in writing and state the basis for requesting administrative review. The request for review may be denied if the request fails to clearly establish factual or legal issues for review. See K.S.A. 77-527. The petition must be filed within 30 days after service of this Order as provided in K.S.A. 77-531 (i.e., within a total of 33 days after this Order was mailed to you), and be filed with: Secretary of Agriculture, Attn: Legal Division, Kansas Department of Agriculture, 1320 Research Park Drive, Manhattan, Kansas 66502, FAX 785-564-6777.

If neither a request for an evidentiary hearing nor a petition for administrative review is filed as set forth above, then this Order shall be effective and become a final agency action as defined in K.S.A. 77-607(b). Failure to timely request either an evidentiary hearing or administrative review may preclude further judicial review under the Kansas Judicial Review Act.

CERTIFICATE OF SERVICE

On this B day of Ottobur, 2021, I hereby certify that the foregoing Approval of Application for Change in Point of Diversion, File No. 50,166, dated 3 Dottobur 2021 was mailed postage prepaid, first class, US mail to the following:

KEVIN N & KIM C KOHLS 76 27TH AVE MOUNDRIDGE KS 67107

With photocopies to:

Stafford Field Office

Division of Water Resources