Kansas Department of Agriculture / Division of Water Resources <u>Stockton</u> Field Office

TO: HEADQUARTERS	
RE 🗌 Vested Right; 🗌 Water Right; 🗌 App	ropriation of Water; 🗌 Application
File No(s). PLIL, PLIT.D2, 219, 1970, 3130 4304 (R2), 7947, 3203, 26865, 27754 Enclosed are the following checked items:	, 4005 County , 30902(RR), 31484, 35648
	tial Inspection Return to Field Office Unit Meter Order: GMD#4 Lower Smoky Other Other Cument attached
 An application and judgment sheet with recommendated A memorandum dated A request for an extension of time to perfect or compliance A verified report. A closure request. A field investigation report. Notice of Non Compliance 	
Notice of Non-Compliance	Date
 An ownership change (name(s) and address(es) A water use report for A letter dated 	·
A copy of an <u>Approval</u> to Change the Uplace of Filing Fee attached. Fee Sen= 10-27-16	use and/or Point of diversion,
An Advanced <u>copy</u> of a change application and office.	d the filing fee, to be processed at the field
An original field office change <u>application</u> and review and further processing.	I the filing fee needing headquarters office
Other:	
1.1 101.	
Assistant Water Commissioner	 Date
	2410

ę

CHECK SHEET Short Change

		F	File No. <u>4,00</u>	5	Fi	eld Office	No. <u>3</u>		GM	ID No	
2.	Is Landov	wner correc	t obtained fo	ly shown	in WRIS	S? Ye					Change? NC
3.	Is Water	Use Corres	e of Use Ove pondent co C	rrect as cu	irrently	shown in	WRIS?	Yes 🛛 N	• 🗆	Address	Change? NC
4.	a. Point	of diversio	on computer nces from th	ID No(s).	n	/a	for poin	nt(s) being c	hanged.		
	Action	PDIV ID	Geo Ctr?	Sec	Twp	Rng	'N	W	Count	ty	Qualifiers
			s of diversio Authorized I	Rate gpm/cfs	Addi	tional Rate	e m/cfs _	Authorized (Quantity af/mgy	Addition	al Quantity af/mgy af/mgy
		e of <u>Drainac</u>	ge Basin	gpm/cfs		gpr	m/cfs Is t	his correctl	af/mgy		af/mgy
5.	Distance		previous/ori					S		<u>''\</u>	V
	<u>10/27/201</u> 11/22/201	6	ION TRAIL (JOMMENT	Chang Chang Notice	e Approve and Proo	ed f by	eived (date a	_		
7.	METER A		AIL COMME	NTS				/	Ū		
8.	Base Acre	es		Yea	r)	nimum Reaso Date Created Date Entered	d 11/21/16	by BILL	

CHECK SHEET ATTACHMENT

9. Changes to the place of use will be:

File Number 4,005

100	0	Discollar						NE	=1/4			NV	N1/4			SV	V1/4			SE	=1/4		TOTAL
Action	Owner Person ID	Place Use ID #	Sec.	Twp.	Range		NE ¹ / ₄	NW1/4	SW1/4	SE1/4	NE ¹ / ₄	NW1/4	SW1/4	SE1/4	NE1/4	NW1/4	SW1/4	SE1/4	NE1/4	NW1/4	SW1/4	SE¼	TOTAL ACRES
NO CHG	12683	50942	28	010	20W	Acres Authorized															1	13	14
NOCHG	12003	59813	20	01S	2000	New Acres	-																
	10000	00070	22	040	2014/	Acres Authorized	28	38	40	40	33	31	31	40					40	34	28	34	417
NO CHG	12683	23378	33	01S	20W	New Acres																	-
MOD	40000	40005	24	040	2014/	Acres Authorized							39	7	19	18	17	28	1	17.5	22.5		168
MOD	12683	10065	34	01S	20W	New Acres																	
NO CHG	62512	59814	04	025	20W	Acres Authorized							LOT 1 22	LOT 1 5									27
	OLUTE	00014		020	2.511	New Acres																	

Names and Address:

P	
X 560	
ON, KS 67654-0560	

1. Give to Applicant:

a. Original application/approval

- b. Original receipt (one for each application)
- c. Information packet containing:
- Notice and Proof form
- Water Meter Specifications
- Acceptable Meter list
- Water level measurement tube specifications
- Check Valve specifications
- Pink Sheet K.S.A. 82a-728 letter
- Form stating to record in Register of Deeds Office (OPTIONAL AS NEEDED)

GENERAL INSTRUCTIONS

- 2. Send to headquarters:
- a. Good, <u>microfilmable</u> copy of application and/or approval and this check sheet
- b. Original check and copy of receipt
- c. Test hole log
- d. GMD recommendation, if any
- e. Map or aerial photograph, if any
- 3. Send to KDHE: Letter (KDHE.LT) advising of location of abandoned well.

CONDITIONS

- 1. Insert notice and proof date.
- 2. Type or print applicant's/owner's name on line.

- 3. Complete notary statement.
- 4. Date stamp received and approved.
- 5. Complete ownership and WUC change information.

ADDITIONAL PHOTOCOPIES

CHECK SHEET SUPPLEMENTAL PAGE

9. Changes to the place of use will be:

File Number 4,005

								N	56	1.1		NV	V14	100	1.00	SV	VVA	1.14		SI	54	-	TOTAL	
Action	Owner Person ID	Place Use	Sec.	Twp.	Range		NE%	NW%	SWA	SEM	NEW	NW	SW%	SE%	NEV:	NW32	SWV4	SE%	NE%	NW%	SWX	SE%	ACRES	
	00507	50454	33	010	2014/	Acres Authorized		1				100			31	26	7	3	1.011	1.00			67	
NO CHG	28567	50451	33	015	20W	New Acres	1								111				11			_		
	00507	12111		020	20W	Acres Authorized					LOT 2 19	LOT 2 34	LOTI	LOT 1 6					100				69	
NO CHG	28567	13444	04	02S	2000	New Acres		1.25			1				1		1							
	10000	50045		000	0014/	Acres Authorized	0.00	1	1			1	1.1	T = 1	1.1	3	-	1	127		1.	1111	3	
NO CHG	12683	59815	04	02S	20W	New Acres	111				11.1		· · · · · ·						1.1	17.1		·		
	1					Acres Authorized	1.0	1			1111		1.0						1.00	1		1.000	1	
	1 - 1					New Acres			-		12-1					1		1.1	1.00	1			1.1	1
					-	Acres Authorized	1			1.1		1.7			1	1.00	1.1	II. I	1.000	-		-		
-						New Acres		1.1		1	1		12.1				11							
						Acres Authorized					1110		10.1		(j. 1	11	1	-				1	1.000	
	-	1.000				New Acres	1				1	-		1.00	(i	it i	1		1	-			1	
		1	1.			Acres Authorized	1	1.22	1					1.1	-		<u>с</u> . п	1.1				1 =	1	
1	1.1.1					New Acres	-				1.07	Y^{*+1}		1				i E	124	100	1.1	1		
	-				-	Acres Authorized	í	100		1		i-i	land.	1.1	1.10					1.1		11.21		
	-					New Acres		11		1.11		1-15		1.00	1	1			101			1		
	-	11 - 11				Acres Authorized	1	1.1		1		105	4	1.		1.1		1	111	1	1.1			
	1		1.1.1			New Acres	1 ==	1			1	1.1	1	11 11		100		1	1.00	-	1		-	

Names and Address:

1. Person ID # <u>28567</u>	2. Person ID # <u>12683</u>	3. Person ID #
TERRY NELSON	NELSON FARMS INC	
BOX 38	BOX 38	
LONG ISLAND, KS 67647	LONG ISLAND KS 67647	



Phone: (785) 425-6787 Fax: (785) 425-6842 www.agriculture.ks.gov Sam Brownback. Governor

Stockton Field Office 820 S. Walnut Stockton, Kansas 67669-0192 Jackie McClaskey, Secretary David W. Barfield, Chief Engineer Kelly Stewart, Water Commissioner

November 22, 2016

NELSON FARMS INC BOX 38 LONG ISLAND KS 67647

Re: Vested Water Right and Water Rights, File Nos. PL-16; 219; & 3,130

Dear Mr. Nelson:

Enclosed are three (3) orders executed by David W. Barfield, Chief Engineer, Division of Water Resources, Kansas Department of Agriculture, approving the applications for change under the above referenced file numbers.

Your attention is directed to the terms, conditions, and limitations specified in these approvals for change. Also, the approval of the orders does require the installation of a water flow meter(s) on the point(s) of diversion authorized under the above file numbers by **December** <u>31, 2017</u>. Please complete and return the enclosed Notice(s) of Completion of Diversion Works when a water flow meter has been installed. A copy of the Chief Engineer's specifications for the water flow meters is found in K.A.R. 5-1-4 through K.A.R. 5-1-12, along with a partial list of those flow meters found to be acceptable for installation in Kansas can be found on our website at the following web address: <u>http://agriculture.ks.gov/meters</u>

Please note that all meters must be installed and maintained in accordance with the specifications for water flow meters referenced above.

The abandoned water well must be plugged in accordance with the requirements of Article 30 of the Rules and Regulations as adopted by the Kansas Department of Health and Environment (KDHE). If the well is to be retained by the landowner for other purposes, a copy of the legal transfer of responsibility for maintenance of the well must be forwarded to KDHE Geology Section, 1000 SW Jackson, Suite 420, Topeka, Kansas 66612, telephone number (785) 296-5524. More information is available online at: <u>http://kdheks.gov/waterwell</u>

Since these orders modify the original certificates, they should be recorded with the Register of Deeds just as other legal documents affecting real estate. Such records are maintained at the Register of Deeds Office in the county wherein the place of use is located.

These documents are summary orders by this agency regarding this matter. These orders shall become final if a request for a hearing is not filed with the Chief Engineer within 15 days of the date of service of this order.

If you have any questions, please feel free to contact this office at (785)425-6787. If you wish to refer to a specific file, please reference it when you contact us.

Sinceret

Mark Billinger Assistant Water Commissioner

MB:rfh Enclosures

CERTIFICATE OF SERVICE

On this 22nd day of November, 2016, I hereby certify that the attached <u>SUMMARY ORDERS</u> <u>APPROVING APPLICATIONS FOR CHANGE in POINT OF DIVERSION</u> for vested water right and water rights, File Nos. PL-16; 219; & 3,130, dated on the 22nd day of November, 2016, were mailed postage prepaid, first class, U.S. mail, to the following:

NELSON FARMS INC BOX 38 LONG ISLAND KS 67647

Rebecca Hogeman

Stockton Field Office 820 S. Walnut Stockton, Kansas 67669-0192 Jackie McClaskey, Secretary David W. Barfield, Chief Engineer Kelly Stewart, Water Commissioner Kansas Department of Agriculture Division of Water Resources

Phone: (785) 425-6787 Fax: (785) 425-6842 www.agriculture.ks.gov Sani Brownback, Governor

November 22, 2016

NELSON FARMS INC BOX 38 LONG ISLAND KS 67647

Re: Vested Right & Water Righs, File Nos. PL-17.D2; 1,970; 4,005; 4,304 (IRR); 7,947; 8,203; 26,865; 27,754; 30,902 (IRR) 31,484; & 35,648

Dear Mr. Nelson:

Enclosed are eleven (11) orders executed by David W. Barfield, Chief Engineer, Division of Water Resources, Kansas Department of Agriculture, approving the applications for change under the above referenced file numbers.

Your attention is directed to the terms, conditions, and limitations specified in these approvals for change.

Since these orders modify the original certificates, they should be recorded with the Register of Deeds as other instruments affecting real estate.

These documents are summary orders by this agency regarding these matters. These orders shall become final if requests for hearings are not filed with the Chief Engineer within 15 days of the date of service of these orders.

If you have any questions, please feel free to contact this office. If you wish to refer to a specific file, please reference it when you contact us.

Sincereb

Mafk Billinger Assistant Water Commissioner

MB:rh Enclosures

CERTIFICATE OF SERVICE

On this 22nd day of November, 2016, I hereby certify that the attached <u>SUMMARY ORDERS</u> <u>APPROVING APPLICATIONS FOR CHANGE in PLACE OF USE</u> for vested right and water rights, File Nos. PL-17.D2; 1,970; 4,005; 4,304 (IRR); 7,947; 8,203; 26,865; 27,754; 30,902 (IRR) 31,484; & 35,648, dated on the 22nd day of November, 2016, were mailed postage prepaid, first class, U.S. mail, to the following:

NELSON FARMS INC BOX 38 LONG ISLAND KS 67647

becca Hogeman Staff

Submit completed application to: Kansas Department of Agriculture Division of Water Resources Field Office for your area. *Call for address:*

> Topeka -- (785) 296-5733 Stafford -- (620) 234-5311 Stockton -- (785) 425-6787 Garden City -- (620) 276-2901 http://agriculture.ks.gov/dwr

DWR FIELD OFFICE APPLICATION FOR APPROVAL TO CHANGE THE PLACE OF USE AND/OR THE POINT OF DIVERSION



STATE OF KANSAS

Reviewer -8

APPLICATION COMPLETE

Filing Fee Must Accompany the Application, K.S.A. 82a-708b(b), as amended. Fee Schedule is on the third page of this application form.

Paragraph Nos. 1, 2, 3 & 5 must be completed. Complete all other applicable portions. If change in point of diversion is greater than 100 feet, or if place of use will be changed, include a topographic map or detailed plat showing the authorized and proposed point(s) of diversion and/or place of use.

																	F	RECE	EIVED
						1	File No	. <u>4,00</u>	5								ſ	ост 2	7 2016
	Applicati						lace o	fUse			Point	of Dive	ersion				Sto Divisio	ckton F	7 2016 S.a.M. Field Office Inter Resource
٦	he sou	ce of s	upply i	s:			Ground	water			Surfa	ce wat	er						
<u>F</u> F F 3. 1	lame ar <u>PO Box</u> Phone N lame ar <u>PO Box</u> Phone N The press Dwner o	38 Lon umber: ad addre 38 Lon umber: sently a f Land	g Islar (785) ess of g Islar (785) uthoriz N/ ADDR	nd, KS 1854-70 Water nd, KS 1854-70 red pla AME: ESS:	6764 611 Use C 6764 611 ce of u Nelso PO Bo	7 Corresp 7 use is: n Farm bx 38	bonden	nt: <u>Nel</u>	son Fa Email KS 67	arms Ir addre	ss: <u>te</u>								
(f there is	more tr	an one			tach sl	ippieme			s neces	sary.)			-	1			1	
Sec.	Twp.	Range	NE¼	NW1/4	E¼ SW¼	SE1/4	NE ¹ / ₄	NW1/4	N1/4 SW1/4	SE1/4	NE ¹ /4	1	N1/4 SW1/4	SE1/4	NE ¹ / ₄	NW1/4	1/4 SW1/4	SE1/4	TOTAL
28	15	20W															1	13	14
33	15	20W	28	38	40	40	33	31	31	40					40	34	28	34	417
34	1S	20W							39	7	19	18	17	27					127
(f this ap Owner o	f Land -	ADDR	AME: ESS:	Nelso PO Bo	n Farm	Long Is	sland,	KS 67	647		ace of	use be	e chan	ged to	:			

				NE	1/4		NW1/4			SW1/4			SE¼			TOTAL			
Sec.	Twp.	Range	NE1/4	NW1/4	SW1/4	SE1/4	NE1/4	NW1/4	SW1/4	SE1/4	NE1/4	NW1/4	SW1/4	SE1/4	NE1/4	NW1/4	SW1/4	SE¼	ACRES
28	1S	20W														-	1	13	14
33	1S	20W	28	38	40	40	33	31	31	40					40	34	28	34	417
34	1S	20W							39	7	19	18	17	28		17.5	22.5		168

For Office Use Only: Code

Fee \$_____

Receipt Date

Check #__

TR #

One in the	NC	Quarter of the	S2	Quarter of th	e <u>NW</u>	Quarte
					e 20	
					est of Southeast corner	
					n/a (feet	
					feet We	-
This point will n						
Proposed point of	-		-			
					e	Quarte
					e	
					est of Southeast corner	
					depth (feet)	
					point	
15 MERCEN						
Presently authorize	ed point of dive	ersion:				
One in the		Quarter of the		Quarter of the	e	Quarte
of Section		_, Township		South, Range	e	WEST
					est of Southeast corner	
					(feet	
					feet We	
		This point will				
	diversion: (Con	mplete only if chang	ge is requeste	ed)		
		Quarter of the		Quarter of the	e	Quarte
Proposed point of						
Proposed point of o				oouri, rang	6	
Proposed point of of One in the of Section		_, Township				
Proposed point of of One in the of Section in	County	, Township , Kansas,	feet North	feet We	est of Southeast corner depth (feet)	of section.

No No

recommendation

Why do you need a new point of diversion? _____

If a well, is the test hole log attached? Yes

(a) What are you going to do with the old well?

Management

No No

When do you propose to complete the new point of

District

8.

9.

diversion?

n/a

11. Groundwater

attached?

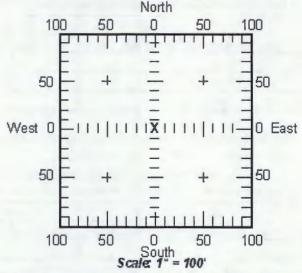
12. Assisted by DLM-STKFO

10. If the point of diversion is a well:

(b) When will this be done? n/a

Yes

3a. If the proposed point of diversion will be relocated within 100 feet of the existing point of diversion, indicate its location on the diagram below in relation to the existing point of diversion. (PLEASE NOTE: The "X" in center of diagram below represents presently authorized point of diversion.)



13b. If the proposed point of diversion will be relocated more than 100 feet but within 1320 feet from the existing point of diversion, attach a topographic map or aerial photograph. For groundwater sources, show all wells (including domestic) within one-half mile of the proposed point of diversion and the names and mailing addresses of the owners. For surface water sources, show the names and addresses of the landowner(s) one-half mile downstream and one-half mile upstream from your property lines.

- 14. If the proposed groundwater point of diversion is 300 or fewer feet from existing point of diversion, complete the following:
 - (a) Does the undersigned represent all owners of the currently authorized place(s) of use identified in this application? X Yes No No (If no, all owners must sign this application.)
 - (b) Will the ownership interest of any owner of the currently authorized place(s) of use identified in this application be adversely affected if this application is approved as requested? X No ☐ Yes
 - (If yes, all owners must sign this application.)
 - (c) If this application is not approved expeditiously, will there be substantial damage to property, public health or safety? Yes No No (If no, all owners must sign this application.)

If the application proposes a surface water change in point of diversion, a groundwater change in point of diversion greater than 300 feet, or a change in place of use, the application must be signed by all owners of the currently authorized place of use, or their duly authorized agent (attach notarized statement authorizing representation).

I hereby verify, being first duly sworn upon my oath or affirmation and under penalty of perjury, that I am of lawful age and the owner, the spouse of the owner, or a duly authorized agent of the owner(s) to make this application on their behalf, in regard to the water right(s) to which this application pertains. I further verify that the statements contained in this application are true, correct and complete. A 1-

Dated at Long Island, Kansas	, this 24 pay of Octoher 1, 20/6.
Albon Pano her	1. Jerre Allas
Nelson Farms Inc	(Spousé)
(Please Print)	(Please Print)
(Owner)	(Spouse)
(Please Print)	(Please Print)
(Owner)	(Spouse)
(Please Print)	(Please Print)
State of Kansas County of <u>Puillips</u> SS	the second se
I hereby certify that the foregoing application was signed	in my presence and sworn to before me this 24 th day of KAY L LEE State of Kansas 10 th
My Commission Expires 4-5-18	My Appl. exp. 9-5-18 Notary Public
	ete, all of the applicable portions of the application form must be completed with the appropriate owners' must be affixed to the application and notarized; and

the appropriate fee must be paid.

FEE SCHEDULE

Each application to change the place of use or the point of diversion under this section shall be accompanied by the application fee set forth in the schedule below: Make checks payable to: Kansas Department of Agriculture

(1)	Application to change a point of diversion 300 feet or less	\$100
(2)	Application to change a point of diversion more than 300 feet	\$200
(3)	Application to change the place of use	\$200

RECEIVED

OCT 27 2016

We dep into the Exerce

Page 3

Stockton Field Office Division of Water Resources

SUMMARY ORDER APPROVING APPLICATION FOR CHANGE AND IMPOSING CONDITIONS

This Summary Order is issued under authority of K.S.A. 82a-708b, as amended, and K.A.R. 5-14-3 and other applicable provisions of the *Kansas Water Appropriation Law, K.S.A. 82a-701 et. seq.*, and rules and regulations promulgated thereunder, K.A.R. 5-1-1 *et. seq.* With the exception of those conditions expressly contained herein, this Summary Order does not change the terms, conditions and limitations of File No. <u>4005</u>.

- 1. A change application was received on _______ requesting that the place of use and / or point of diversion authorized under the above-referenced file number be changed as described in the application.
- 2. On and after the effective date of this summary order, the authorized place(s) of use shall be located substantially as shown on the topographic map accompanying the application to change the place of use.
- 3. The change in point of diversion shall not impair existing rights and shall be limited to the same source or sources of water as previously authorized. The point of diversion authorized by this summary order shall be located within a ______ foot radius of the authorized point(s) of diversion. Applicable
- 4. The point(s) of diversion authorized herein shall not actually be located more than ______ feet from the previously authorized point(s) of diversion.
- 5. As required by K.A.R. 5-3-5d, if the works for diversion is a well with a diversion rate of 100 gallons per minute or more, a tube or other device suitable for making water level measurements shall be installed, operated and maintained in accordance with K.A.R. 5-6-13.
 Applicable
 Not Applicable
- 6. The owner of the authorized place(s) of use shall properly install an acceptable water flow meter on or before December 31, 20_____, or before the first use of water, whichever occurs first. The water flow meter shall be installed, operated and maintained in accordance with K.A.R. 5-1-4 through 5-1-12. As required by K.S.A. 82a-732, as amended, and K.A.R. 5-3-5e, the owner shall maintain records and report the reading of the water flow meter and the total quantity of water diverted annually to the chief Engineer by March 1 following the end of each calendar year.
- 7. Installation of the works for diversion of water shall be completed on or before December 31, 20_____, or within any authorized extension of time. By March 1, 20_____ the applicant shall notify the Chief Engineer that construction of the works for diversion has been completed, on the form provided by the Chief Engineer, as required by K.A.R. 5-8-4e.
 Applicable
- 8. The completed well log shall be submitted with the required notice.
 Applicable
 Not Applicable
- All diversion works into which any type of chemical or other foreign substance will be injected into the water shall be equipped with an in-line, automatic, quick-closing check valve capable of preventing pollution of the source of the water supply. The check valve(s) shall be installed, operated and maintained in accordance with K.A.R. 5-3-5c. Applicable Not Applicable
- 10. Additional Conditions are attached.
 Ves Vo
- 11. In accordance with K.S.A. 82a-708a, as amended, and K.A.R. 5-5-14, all of the owners of the authorized place(s) of use of water appropriated under the above-referenced file number are responsible for compliance with its terms, conditions and limitations, as amended and/or supplemented by this Summary Order, and with applicable provisions of the Kansas Water Appropriation Law and the Rules and Regulations promulgated thereunder. Failure to comply with these provisions may result in civil penalties pursuant to K.S.A. 82a-737, as amended, and/or the suspension or revocation and dismissal of the water or appropriation right or any other enforcement actions authorized by law.

Administrative Appeal and Effective Date of Order

You have the right to a hearing in accordance with K.A.R. 5-14-3 before this Summary Order becomes final action of the Kansas Department of Agriculture. Any request for a hearing must be filed with the Chief Engineer, Division of Water Resources, Kansas Department of Agriculture, 1320 Research Park Drive, Manhattan, Kansas 66502, within 15 days after the date shown on the Certificate of Service attached hereto. If a hearing is not requested in accordance with K.A.R. 5-14-3, this Summary Order will become effective on the 15th day after the date shown on the Certificate of Service.

For Use by Register of Deeds

FOR OFFICE USE ONLY
APPLICATION APPROVED AND
SUMMARY ORDER ISSUED
By: <u>Mark Billy</u> Duly Authorized Designee of the Chief Engineer
(Print Name): <u>MARK Burnet</u> Division of Water Resources - Kansas Department of Agriculture
Date of Issuance: 11-22-46
State of Kansas)
County of Rooks
Acknowledged before me on 11-22-16
by Mark Billinger
Signature: Rallina Hayerran
Notary Public
My commission expires:
(-29-19 (Notary Seal)

APPLICATION FOR APPROVAL TO CHANGE THE PLACE OF USE AND/OR POINT OF DIVERSION SUPPLEMENTAL SHEET FILE NO. 4005 MAKE ADDITIONAL COPIES AS NECESSARY

RECEIVED

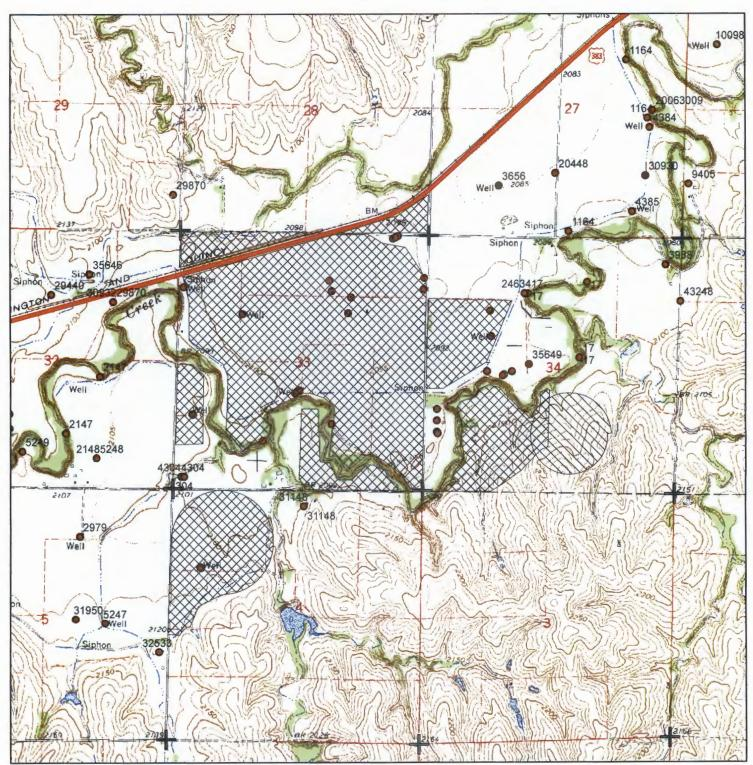
OCT 27 2016

Stockton Field Office **Division** of Water Resources

3. Continued: The presently authorized place of use is: Owner of Land ---- NAME: <u>NTN, LLP.</u> ADDRESS: 1304 W Fox Rd Long Island, KS 67647

		Range	NE1/4				NW1/4				SW1/4				SE1/4				TOTAL
Sec.	Twp.		NE1/4	NW1/4	SW1/4	SE1/4	NE1/4	NW1/4	SW1/4	SE1/4	NE1/4	NW1/4	SW1/4	SE1/4	NE1/4	NW1/4	SW1/4	SE¼	ACRE
	25	20W							Lot 1										07
4	25	2000							22	5	-								27
0		fland			N Tor														
0	whero	f Land -			PO Bo			sland,	KS 67	647									
	Twp.	Range	NE¼				NW1/4				SW1/4				SE1/4				TOTA
Sec.			NE ¹ /4	NW1/4	SW1/4	SE1/4	NE ¹ / ₄	NW1/4	SW1/4	SE1/4	NE ¹ /4	NW1/4	SW1/4	SE1/4	NE ¹ / ₄	NW1/4	SW1/4	SE1/4	ACRES
33	15	20W									31	26	7	3					67
4	25	20W					Lot 2 19	Lot 2 34	Lot 1 10	Lot 1 6									69
0	wner o	f Land -	N/	ME:	Nelsor	n Farm	s Inc.												
					PO Bo			sland,	KS 67	647									
				NE	1/4	-		NV	V1/4			SV	V1/4			SE	1/4		тот
Sec.	Twp.	Range	NE1/4	NW1/4	SW1/4	SE1/4	NE1/4	NW1/4	SW1/4	SE1/4	NE ¹ / ₄	NW1/4	SW1/4	SE1/4	NE1/4	NW1/4	SW1/4	SE1/4	ACRES
ec.	Twp.	Range	111-74																
	Twp. 2S	Range 20W										3							3
												3							3
Sec. 4												3							3
4	2S	20W		icotion	in for					it in a						shan			3
4 C	2S ontinue	20W	is appl				nge in	place	of use,	it is pr	ropose		the pla	ace of	use be	chang	ged to:		3
4 C	2S ontinue	20W ed: If th f Land -	is appl	ME:		LP.	-						the pla	ace of	use be	chang	ged to:		3
4 C	2S ontinue	20W ed: If th f Land -	is appl	AME: ESS:	NTN, L	LP.	-	ong Isla	and, K			d that		ace of	use be				
4 0	2S ontinue	20W ed: If th f Land -	is appl	AME: ESS:	NTN, L 1304 V	LP.	-	ong Isla NV				ed that	V%		use be	SE	=1/4		тоти
4 Ci O'	2S ontinue wner o Twp.	20W ed: If th f Land -	is appl	AME: ESS:	NTN, L 1304 V	LP. V Fox	Rd Lo	ong Isla NV	and, K v% SW% Lot 1	S 676 SE¼ Lot 1	47	ed that	V%			SE	=1/4		TOTA
4 Ci O'	2S ontinue wner o	20W ed: If th f Land -	is appl	ME: ESS:	NTN, L 1304 V	LP. V Fox	Rd Lo	ong Isla NV	and, Ka v¼ SW¼	S 676	47	ed that	V%			SE	=1/4		ТОТА
4 Ci O'	2S ontinue wner o Twp.	20W ed: If th f Land -	is appl	ME: ESS:	NTN, L 1304 V	LP. V Fox	Rd Lo	ong Isla NV	and, K v% SW% Lot 1	S 676 SE¼ Lot 1	47	ed that	V%			SE	=1/4		TOTA
4 07 Sec. 4	2S ontinue wner o Twp. 2S	20W ed: If th f Land - Range 20W	is appl NA ADDR	NW1%	NTN, L 1304 V 5%	LP. N Fox	Rd Lc	ong Isla NV	and, K v% SW% Lot 1	S 676 SE¼ Lot 1	47	ed that	V%			SE	=1/4		TOTA
4 C(0) ec. 4	2S ontinue wner o Twp. 2S	20W ed: If th f Land - 20W	is appl NA ADDR NE ^{1/2}	ME: ESS: NW1/4	NTN, L 1304 V 5%	LP. V Fox SE ¹ /	Rd Lc	NW 1/2	sw% Lot 1 22	S 676	47	ed that	V%			SE	=1/4		TOT/ ACRE
4 07	2S ontinue wner o Twp. 2S	20W ed: If th f Land - 20W	is appl NA ADDR NE ^{1/2}	AME: ESS: NW% AME: ESS:	NTN, L 1304 V 5% SW% <u>Tern</u>	LP. V Fox SE ¹ /	Rd Lc	NW 1/2 NW	sw% Lot 1 22	S 676	47	ed that	V% SW%			SE NW%	=1/4		TOTA ACRE 27
4 Cd O ec. 4	2S ontinue wner o Twp. 2S	20W ed: If th f Land - 20W f Land -	is appl NA ADDR NE ^{1/2}	AME: ESS: NW%	NTN, L 1304 V 5% 5W% 5W% 5W% 5W% 500 500 500 500 500 500 500 500 500 50	LP. V Fox SE ¹ /	Rd Lc	NW %	xy xy Lot 1 22 KS 67	S 676	47	ed that	V% SW%	SE¼		SE NW%	5W1/4		TOTA ACRE 27 TOTA
4 0 ec. ec.	2S ontinue wner o Twp. 2S wner o	20W ed: If th f Land - 20W f Land -	is appl ADDR NE%	AME: ESS: NW%	NTN, L 1304 V 5% 5% 5% 5% 7% 7%	LP. W Fox SE ¹ /4	Rd Lo	NW 1512 NW 1/4 NW 1/4 Sland, NV	xy xy SWY Lot 1 22 KS 67 yy SWY	S 676 SE¼ Lot 1 5 647 SE¼	47 NE¼	ed that sv NW%	V% SW%	SE¼	NE¼	SE NW%	5W1/4	SE%	TOTA ACRE 27 TOTA ACRE
4 07 Sec. 4	2S ontinue wner o Twp. 2S wner o Twp.	20W ed: If th f Land - 20W f Land -	is appl ADDR NE%	AME: ESS: NW%	NTN, L 1304 V 5% 5% 5% 5% 7% 7%	LP. W Fox SE ¹ /4	Rd Lo	NW %	xy xy SWY Lot 1 22 KS 67 yy SWY	S 676 SE¼ Lot 1 5 647 SE¼	47 NE¼	ed that SV NW%	V% SW% V% SW%	SE¼	NE¼	SE NW%	5W1/4	SE%	TOTA

SE¼	TOTAL ACRES
NE1/4 NW1/4 SW1/4 SE1/4	
	3
\vdash	



Application to Change the Place of Use For Water Right File No. 4005



Authorized Place of Use

Proposed Place of Use

The names and addresses of the landowners 1/2 mile downstream and upstream from my property lines are shown.

RECEIVED

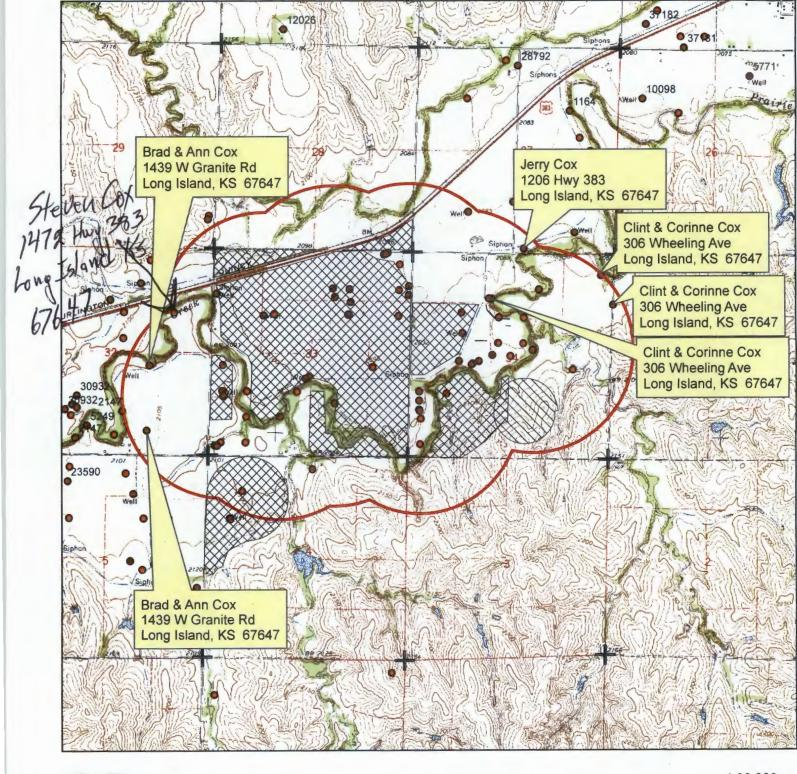


1:24,000

OCT 27 2016

Stockton Field Office Division of Water Resources

Application to Change the Place of Use For Water Right File Nos. PL16, PL17.D2, 219, 1970, 3130, 4005, 4304, 7947, 8203, 26865, 27754, 30902, 31484, 35648



Authorized Place of Use Rroposed Place of Use Completed wells (Domestic or other) Correct Authorized Place of Use Completed wells (Domestic or other)

The names and addresses of the well owners 1/2 mile within the water rights proposed to be changed are shown

1:30,000



OCT 27 2016

Stockton Field Office Division of Water Resources