Kansas Department of Agriculture / Division of Water Resources <u>Stockton</u> Field Office

TO: HEADQUARTERS
RE Vested Right; Water Right; Appropriation of Water; Application File No(s). <u>PL-1/a: PL-7-D2;219;1970;3,130;</u> County <u>PL</u> Enclosed are the following checked items: <u>30;902;31,404;3564</u>
Enclosed are the following checked items: 203;26,865;27754;
Proposed Certificate to deliver to Certificate Unit
Meter Order: GMD#4 Lower Smoky A Compliance Check Inspection on Other Meter Install New App Chg App Other In Compliance Not in Compliance, why Modify Point of Diversion No Yes, document attached Indicate all overlapping p/d files
 An application and judgment sheet with recommendation. A memorandum dated A request for an extension of time to perfect or complete.
A verified report. A closure request. A field investigation report- Notice of Non-Compliance
Violation Date An ownership change (name(s) and address(es) below). A water use report for A letter dated
A copy of an <u>Approval</u> to Change the place of use and/or point of diversion, Filing Fee attached.
An Advanced copy of a change application and the filing fee, to be processed at the field office. #.023311 \$3,400.00
An original field office change <u>application</u> and the filing fee needing headquarters office review and further processing.
Other:
Kelly h Sterred 10.27-16
Water, Commissioner Date

Stockton Field Office 820 S. Walnut Stockton, Kansas 67669-0192 Jackie McClaskey, Secretary David W. Barfield, Chief Engineer Kelly Stewart, Water Commissioner Kansas Department of Agriculture Division of Water Resources

Phone: (785) 425-6787 Fax: (785) 425-6842 www.agriculture.ks.gov Snm Brownback. Governor

October 28, 2016

Steven Cox 1472 Hwy 383 Long Island, KS 67647

Re: Vested Right, File Nos. PL-16 & PL-17.D2, and Water Right File Nos. 219; 1,970; 3,130; 4,005; 4,304; 7,947; 8,203; 26,865; 27,754; 30,902; 31,484; & 35,648

Dear Mr. Cox:

This is to advise you that Terry Nelson has filed applications for approval of the Chief Engineer, Division of Water Resources, Kansas Department of Agriculture, to change the place of use under the above referenced file numbers. For file numbers PL016, 219 and 3,130, the point(s) of diversion are also proposed to be moved.

You are notified of these proposed changes so that you may furnish this office with any comments or other information you may want to submit. Such comments or other information must be received in this office within 15 days from the date of this letter.

You can find the complete applications posted by water right file number as referenced above at <u>www.agriculture.ks.gov/divisions-programs/dwr/water-appropriation/notices</u> Should you have any questions, please feel free to call this office. If you would prefer, an appointment could be arranged for additional assistance. Please refer to the file number when you contact us if you wish to discuss a specific file.

Sincerely,

Kelly C. Stewart Water Commissioner

KCS:rfh pc: Jerry Cox Clint & Corinne Cox Brad & Ann Cox Stockton Field Office 820 S. Walnut Stockton, Kansas 67669-0192

Jackie McClaskey, Secretary David W. Barfield, Chief Engineer Kelly Stewart, Water Commissioner



Phone: (785) 425-6787 Fax: (785) 425-6842 www.agriculture.ks.gov Sam Brownback. Governor

October 28, 2016

Jerry Cox 1206 Hwy 383 Long Island, KS 67647

Re: Vested Right, File Nos. PL-16 & PL-17.D2, and Water Right File Nos. 219; 1,970; 3,130; 4,005; 4,304; 7,947; 8,203; 26,865; 27,754; 30,902; 31,484; & 35,648

Dear Mr. Cox:

This is to advise you that Terry Nelson has filed applications for approval of the Chief Engineer, Division of Water Resources, Kansas Department of Agriculture, to change the place of use under the above referenced file numbers. For file numbers PL016, 219 and 3,130, the point(s) of diversion are also proposed to be moved.

You are notified of these proposed changes so that you may furnish this office with any comments or other information you may want to submit. Such comments or other information must be received in this office within 15 days from the date of this letter.

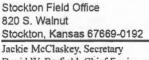
You can find the complete applications posted by water right file number as referenced above at <u>www.agriculture.ks.gov/divisions-programs/dwr/water-appropriation/notices</u> Should you have any questions, please feel free to call this office. If you would prefer, an appointment could be arranged for additional assistance. Please refer to the file number when you contact us if you wish to discuss a specific file.

Sincerely,

acter

Kelly C. Stewart Water Commissioner

KCS:rfh pc: Steven Cox Clint & Corinne Cox Brad & Ann Cox



Jackie McClaskey, Secretary David W. Barfield, Chief Engineer Kelly Stewart, Water Commissioner



Phone: (785) 425-6787 Fax: (785) 425-6842 www.agriculture.ks.gov Sam Brownback, Governor

October 28, 2016

Clint & Corinne Cox 306 Wheeling Ave. Long Island, KS 67647

Re: Vested Right, File Nos. PL-16 & PL-17.D2, and Water Right File Nos. 219; 1,970; 3,130; 4,005; 4,304; 7,947; 8,203; 26,865; 27,754; 30,902; 31,484; & 35,648

Dear Mr. & Mrs. Cox:

This is to advise you that Terry Nelson has filed applications for approval of the Chief Engineer, Division of Water Resources, Kansas Department of Agriculture, to change the place of use under the above referenced file numbers. For file numbers PL016, 219 and 3,130, the point(s) of diversion are also proposed to be moved.

You are notified of these proposed changes so that you may furnish this office with any comments or other information you may want to submit. Such comments or other information must be received in this office within 15 days from the date of this letter.

You can find the complete applications posted by water right file number as referenced above at <u>www.agriculture.ks.gov/divisions-programs/dwr/water-appropriation/notices</u> Should you have any questions, please feel free to call this office. If you would prefer, an appointment could be arranged for additional assistance. Please refer to the file number when you contact us if you wish to discuss a specific file.

Sincerely,

Kelly C. Stewart Water Commissioner

KCS:rfh pc: Steven Cox Jerry Cox Brad & Ann Cox Stockton Field Office 820 S. Walnut Stockton, Kansas 67669-0192

Jackie McClaskey, Secretary David W. Barfield, Chief Engineer Kelly Stewart, Water Commissioner Kansas Department of Agriculture Division of Water Resources

Phone: (785) 425-6787 Fax: (785) 425-6842 www.agriculture.ks.gov Sam Brownback, Governor

October 28, 2016

Brad & Ann Cox 1439 W. Granite Rd. Long Island, KS 67647

Re: Vested Right, File Nos. PL-16 & PL-17.D2, and Water Right File Nos. 219; 1,970; 3,130; 4,005; 4,304; 7,947; 8,203; 26,865; 27,754; 30,902; 31,484; & 35,648

Dear Mr. & Mrs. Cox:

This is to advise you that Terry Nelson has filed applications for approval of the Chief Engineer, Division of Water Resources, Kansas Department of Agriculture, to change the place of use under the above referenced file numbers. For file numbers PL016, 219 and 3,130, the point(s) of diversion are also proposed to be moved.

You are notified of these proposed changes so that you may furnish this office with any comments or other information you may want to submit. Such comments or other information must be received in this office within 15 days from the date of this letter.

You can find the complete applications posted by water right file number as referenced above at <u>www.agriculture.ks.gov/divisions-programs/dwr/water-appropriation/notices</u> Should you have any questions, please feel free to call this office. If you would prefer, an appointment could be arranged for additional assistance. Please refer to the file number when you contact us if you wish to discuss a specific file.

Sincerely,

Un a Stein

Kelly C. Stewart Water Commissioner

KCS:rfh pc: Steven Cox Clint & Corinne Cox Jerry Cox Submit completed application to: Kansas Department of Agriculture Division of Water Resources Field Office for your area. *Call for address:*

Topeka -- (785) 296-5733 Stafford -- (620) 234-5311 Stockton -- (785) 425-6787 Garden City -- (620) 276-2901 http://agriculture.ks.gov/dwr

DWR FIELD OFFICE APPLICATION FOR APPROVAL TO CHANGE THE PLACE OF USE AND/OR THE POINT OF DIVERSION



STATE OF KANSAS

Filing Fee Must Accompany the Application, K.S.A. 82a-708b(b), as amended. Fee Schedule is on the third page of this application form.

Paragraph Nos. 1, 2, 3 & 5 must be completed. Complete all other applicable portions. If change in point of diversion is greater than 100 feet, or if place of use will be changed, include a topographic map or detailed plat showing the authorized and proposed point(s) of diversion and/or place of use. RECEIVED

						F	ile No	. <u>8,203</u>	3									OCT 2	2016
A	pplicati	on is he	reby n	nade fe	or appr	oval o	f the C	hief E	nginee	er to ch	ange	the (ch	eck or	e or b	oth):		01	10:	35am Field Office
						-	lace of		0	_	Point								ater Resour
	nder the	e water	right w	hich is	s the s	-			ation i	_				dition	s desc	ribed b		on or w	
					5 110 50		round		adon i		Surfac			landori	5 4000	nbou b	0.011.		
	ne sour	ce of su		5.			rouna	water		-	Sunad	e wat	er.						
N	lame ar	nd addre	ess of	Applica	ant: No	elson l	Farms	Inc.											
		38 Lon		•••															
F	hone N	umber:	(785)	854-76	611				Email	addres	ss: ter	rynels	on@ru	raltel.r	net				
	lame ar	nd addre	ess of	Water	Use C	orresp	onden	t: Nels	son Fa	irms In	IC.								
			- 1-1	d KO	67647	,													
F	O Box :	38 LON	g Islan	a, KS	0/04/														
_		umber:	-						Email	addres	ss: <u>ter</u>	rynels	on@ru	raltel.r	net				
F	hone N		(785)	854-76	511				Email	addre	ss: <u>ter</u>	rynels	on@ru	raltel.r	net				
F	hone N	umber:	(785) uthoriz	854-76 ed pla	611 ce of u	se is:	s Inc.		Email	addres	ss: <u>ter</u>	rynels	on@ru	raltel.r	net				
F	hone N	umber: ently au f Land -	(785) uthoriz	854-76 ed pla ME:	611 ce of u	se is: Farm					ss: <u>ter</u>	rynels	on@ru	raltel.r	net				
F	hone N he pres wner o	umber: ently au f Land -	(785) uthoriz NA	854-76 ed pla ME: ESS:	611 ce of u Nelson PO Bo	se is: I Farm x 38 L	ong la	sland, l	KS 67	647		rynels	on@ru	raltel.r	net				
F	hone N he pres wner o	umber: ently au f Land -	(785) uthoriz NA	854-76 ed plac AME: ESS: landov	611 ce of u Nelson PO Bo	se is: I Farm x 38 L	ong la	sland, l ental sh	KS 67	647			on@ru	raltel.r	net	SE	:1/4		TOTAL
F T C	hone N he pres wner o	umber: ently au f Land - / more th	(785) uthoriz NA ADDRI an one	854-76 ed plac AME: ESS: landov	611 ce of u <u>Nelson</u> PO Bo vner, at	se is: I Farm x 38 L	ong la	sland, l ental sh	KS 67 eets as	647 neces		SV	V1/4	raltel.r	NE%	SE NW1/4	1	SE1/4	TOTAL ACRES
F T C (Phone N The pres	umber: ently au f Land -	(785) uthoriz NA ADDRI an one	854-76 ed plac AME: ESS: landov	611 ce of u <u>Nelson</u> PO Bo vner, at	se is: Farm x 38 L tach su	ong Is	sland, l ental sh	KS 67 eets as	647 neces	sary.)	SV	V1/4				1	SE% 13	
F	Twp.	umber: ently au f Land - / more th Range	(785) uthoriz NA ADDRI an one	854-76 ed plac AME: ESS: landov	611 ce of u <u>Nelson</u> PO Bo vner, at	se is: Farm x 38 L tach su	ong Is	sland, l ental sh	KS 67 eets as	647 neces	sary.)	SV	V1/4				SW1/4		ACRES

Owner of Land ---- NAME: Nelson Farms Inc.

ADDRESS: PO Box 38 Long Island, KS 67647

(If there is more than one landowner, attach supplemental sheets as necessary.)

				NE	E1/4			NV	V1/4			SV	V1/4			SE	1/4		TOTAL
Sec.	Twp.	Range	NE1/4	NW1/4	SW1/4	SE1/4	ACRES												
28	1S	20W															1	13	14
33	1S	20W	28	38	40	40	33	31	31	40					40	34	28	34	417
34	1S	20W							39	7	19	18	17	28		17.5	22.5		168

For Office Use Only: Code Fee \$	TR # R	eceipt Date C	check #
----------------------------------	--------	---------------	---------

Presently authorized	point of diversion:						
One in the	Quarter of the		Quarter of the				
of Section	, Township		South, Range				
	County, Kansas,						
Authorized Rate	Authorized Quantity		Depth of well	(feet)			
(DWR use only: Com	puter ID No GI	PS	feet North	feet West)			
This point will not	be changed 🗌 This point wi	Il be changed a	s follows:				
Proposed point of div	version: (Complete only if chan	ge is requested	<u>1)</u>				
One in the	Quarter of the		Quarter of the	Quarter			
of Section	, Township		South, Range	WEST,			
	County, Kansas,						
Proposed Rate	Proposed Quantity		Proposed well depth (feet)				
This point is: Additi	onal Well Geo Center List	other water right	s that will use this point				
CRUESSES.							
Presently authorized	point of diversion:						
One in the	Quarter of the		Quarter of the	Quarter			
	, Township						
in	County, Kansas,	feet North	feet West of South	neast corner of section.			
Authorized Rate	Authorized Quantity		Depth of well	(feet)			

This point will not	t be changed 🗌 This point wi	II be changed a	s follows:	
Proposed point of di	version: (Complete only if chan	ge is requested	D.	
One in the	Quarter of the		Quarter of the	Quarter
of Section	, Township		South, Range	WEST,
in	County, Kansas,	feet North	feet West of Southeas	t corner of section.
Proposed Rate	Proposed Quantity		Proposed well depth (feet)	•
This point is: Addit	tional Well Geo Center List	other water right	s that will use this point	

GPS

No No

recommendation

Why do you need a new point of diverse	version?
--	----------

8.

9.

diversion?

n/a

11. Groundwater

attached?

If a well, is the test hole log attached? Yes

(a) What are you going to do with the old well?

Management

Yes No

District

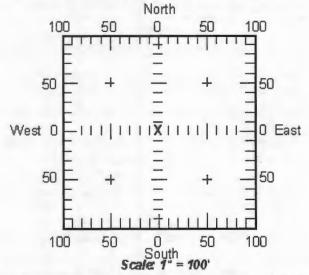
When do you propose to complete the new point of

(DWR use only: Computer ID No.

13a. If the proposed point of diversion will be relocated within 100 feet of the existing point of diversion, indicate its location on the diagram below in relation to the existing point of diversion. (PLEASE NOTE: The "X" in center of diagram below represents presently authorized point of diversion.)

feet West)

feet North



13b. If the proposed point of diversion will be relocated more than 100 feet but within 1320 feet from the existing point of diversion, attach a topographic map or aerial photograph. For groundwater sources, show all wells (including domestic) within one-half mile of the proposed point of diversion and the names and mailing addresses of the owners. For surface water sources, show the names and addresses of the landowner(s) one-half mile downstream and one-half mile upstream from your property lines.

12. Assisted by DLM-STKFO

DWR 1-121 (Revised 06/16/2014)

(b) When will this be done? n/a

10. If the point of diversion is a well:

- 14. If the proposed groundwater point of diversion is 300 or fewer feet from existing point of diversion, complete the following:
 - (a) Does the undersigned represent all owners of the currently authorized place(s) of use identified in this application?
 - (b) Will the ownership interest of any owner of the currently authorized place(s) of use identified in this application be adversely affected if this application is approved as requested?
 - Yes No (If yes, all owners must sign this application.)
 - (c) If this application is not approved expeditiously, will there be substantial damage to property, public health or safety?

If the application proposes a surface water change in point of diversion, a groundwater change in point of diversion greater than 300 feet, or a change in place of use, the application must be signed by all owners of the currently authorized place of use, or their duly authorized agent (attach notarized statement authorizing representation).

I hereby verify, being first duly sworn upon my oath or affirmation and under penalty of perjury, that I am of lawful age and the owner, the spouse of the owner, or a duly authorized agent of the owner(s) to make this application on their behalf, in regard to the water right(s) to which this application pertains. I further verify that the statements contained in this application are true, correct and complete.

Dated at ON F5/GN Kansas, this_ ADON Record And And And And And And And And And An	24 day of October, 20/6. M. Dorry Allac (Spouse) (Please Print)
(Owner)	(Spouse)
(Please Print)	(Please Print)
(Owner)	(Spouse)
(Please Print)	(Please Print)
State of Kansas County of Phillips SS	th
I hereby certify that the foregoing application was signed in my	
My Commission Expires 4-5-18	KAY L LEE State of Kansas Appl: 149. 1-5-19 Notary Public

ONLY COMPLETE APPLICATIONS WILL BE PROCESSED. To be complete, all of the applicable portions of the application form must be completed with accurate information; maps, if necessary, must be included; signatures of all the appropriate owners' must be affixed to the application and notarized; and the appropriate fee must be paid.

FEE SCHEDULE

Each application to change the place of use or the point of diversion under this section shall be accompanied by the application fee set forth in the schedule below: Make checks payable to: Kansas Department of Agriculture

(1)	Application to change a point of diversion 300 feet or less	\$100
(2)	Application to change a point of diversion more than 300 feet	\$200
	Application to change the place of use	

RECEIVED

OCT 27 2016

DWR 1-121 (Revised 06/16/2014)

Stockton Field Office

SUMMARY ORDER APPROVING APPLICATION FOR CHANGE AND IMPOSING CONDITIONS

This Summary Order is issued under authority of K.S.A. 82a-708b, as amended, and K.A.R. 5-14-3 and other applicable provisions of the Kansas Water Appropriation Law, K.S.A. 82a-701 et. seq., and rules and regulations promulgated thereunder, K.A.R. 5-1-1 et.seq. With the exception of those conditions expressly contained herein, this Summary Order does not change the terms, conditions and limitations of File No. 8203

- A change application was received on ______ requesting that the place of use and / or point of diversion authorized under the above-referenced file number be changed as described in the application.
- 2. On and after the effective date of this summary order, the authorized place(s) of use shall be located substantially as shown on the topographic map accompanying the application to change the place of use. Applicable Not Applicable
- 3. The change in point of diversion shall not impair existing rights and shall be limited to the same source or sources of water as previously authorized. The point of diversion authorized by this summary order shall be located within a ______ foot radius of the authorized point(s) of diversion. ____ Applicable ____ Not Applicable
- 4. The point(s) of diversion authorized herein shall not actually be located more than ______ feet from the previously authorized point(s) of diversion.
- 5. As required by K.A.R. 5-3-5d, if the works for diversion is a well with a diversion rate of 100 gallons per minute or more, a tube or other device suitable for making water level measurements shall be installed, operated and maintained in accordance with K.A.R. 5-6-13.
 Applicable
 Not Applicable
- 6. The owner of the authorized place(s) of use shall properly install an acceptable water flow meter on or before December 31, 20_____, or before the first use of water, whichever occurs first. The water flow meter shall be installed, operated and maintained in accordance with K.A.R. 5-1-4 through 5-1-12. As required by K.S.A. 82a-732, as amended, and K.A.R. 5-3-5e, the owner shall maintain records and report the reading of the water flow meter and the total quantity of water diverted annually to the Chief Engineer by March 1 following the end of each calendar year.
- 7. Installation of the works for diversion of water shall be completed on or before December 31, 20_____, or within any authorized extension of time. By March 1, 20_____ the applicant shall notify the Chief Engineer that construction of the works for diversion has been completed, on the form provided by the Chief Engineer, as required by K.A.R. 5-8-4e.
 Applicable
- 8. The completed well log shall be submitted with the required notice.
- All diversion works into which any type of chemical or other foreign substance will be injected into the water shall be equipped with an in-line, automatic, quick-closing check valve capable of preventing pollution of the source of the water supply. The check valve(s) shall be installed, operated and maintained in accordance with K.A.R. 5-3-5c. Applicable Not Applicable
- 10. Additional Conditions are attached.
 Yes No
- 11. In accordance with K.S.A. 82a-708a, as amended, and K.A.R. 5-5-14, all of the owners of the authorized place(s) of use of water appropriated under the above-referenced file number are responsible for compliance with its terms, conditions and limitations, as amended and/or supplemented by this Summary Order, and with applicable provisions of the Kansas Water Appropriation Law and the Rules and Regulations promulgated thereunder. Failure to comply with these provisions may result in civil penalties pursuant to K.S.A. 82a-737, as amended, and/or the suspension or revocation and dismissal of the water or appropriation right or any other enforcement actions authorized by law.

Administrative Appeal and Effective Date of Order

You have the right to a hearing in accordance with K.A.R. 5-14-3 before this Summary Order becomes final action of the Kansas Department of Agriculture. Any request for a hearing must be filed with the Chief Engineer, Division of Water Resources, Kansas Department of Agriculture, 1320 Research Park Drive, Manhattan, Kansas 66502, within 15 days after the date shown on the Certificate of Service attached hereto. If a hearing is not requested in accordance with K.A.R. 5-14-3, this Summary Order will become effective on the 15th day after the date shown on the Certificate of Service.

For Use by Register of Deeds

By: Duly Authorized Desig	gnee of the Chief Engineer
	Kansas Department of Agriculture
Date of Issuance:	
State of Kansas)) SS
County of)
Acknowledged before me on _	
by	
Signature:	
· · · · · · · · · · · · · · · · · · ·	Notary Public

FOR OFFICE USE ONLY

APPLICATION APPROVED AND

SUMMARY ORDER ISSUED

My commission expires: _

(Notary Seal)

File No. 8203

RECEIVED

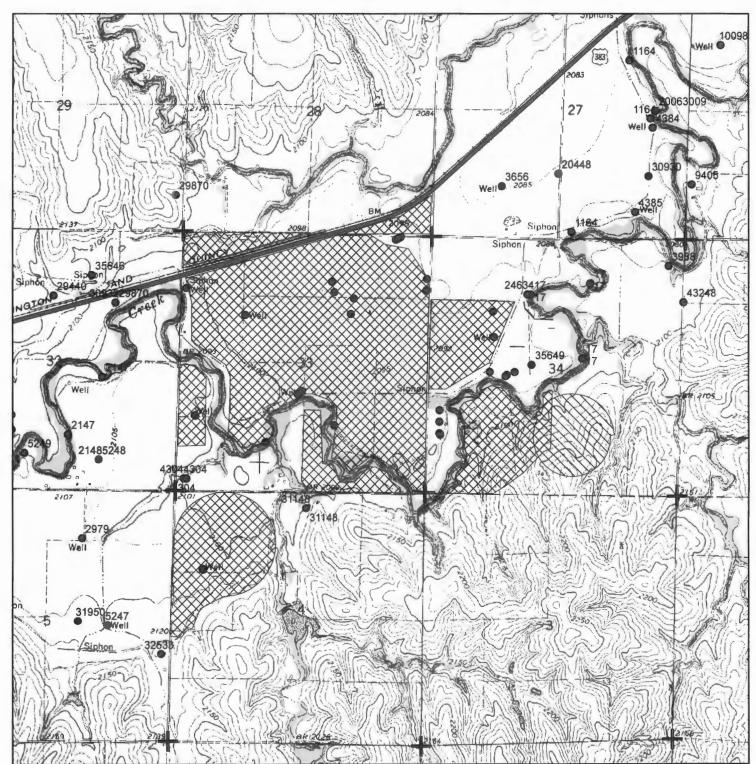
APPLICATION FOR APPROVAL TO CHANGE THE PLACE OF USE AND/OR POINT OF DIVERSION SUPPLEMENTAL SHEET FILE NO. 8203 MAKE ADDITIONAL COPIES AS NECESSARY

OCT 27 2016

Stockton Field Office Division of Water Resources

3. Continued: The presently authorized place of use is: Owner of Land ---- NAME: <u>NTN, LLP.</u> ADDRESS: <u>1304 W Fox Rd Long Island, KS 67647</u>

				NE	=1/4			N\	N1/4	_		SI	N1/4			SI	1/4		TOTAL
ec.	Twp.	Range	NE1/4	NW1/4	SW1/4	SE1/4	NE1/4	NW1/4		SE1/4	NE1/4	NW1/4	SW1/4	SE1/4	NE1/4	NW1/4	SW1/4	SE1/4	ACRE
	25	20W							Lot 1										27
	20	2000					-		22	5							-		27
-										-									
			L						-							-			
0	wner o	f Land -		ME: ESS:				sland,	KS 67	647									
	u-11.			NE	Ξ¼			N	N1/4			SI	N1/4			SE	1/4		тота
ec.	Twp.	Range	NE ¹ / ₄	NW1/4	SW1/4	SE1/4	NE ¹ /4	[SW1/4	SE1/4	NE ¹ /4	NW1/4		SE1/4	NE ¹ /4	NW1/4	SW1/4	SE1/4	ACRE
3	15	20W	146/4	1444/4	011/4	UL/4	141.74	1444/4	000/4	OL/4	31	26	7	3	146/4	1404/4	00074	UL/4	67
55	10	2000					Lot 2	Lot 2	Lot 1	Lot 1	- 31	20	1	3					07
4	2S	20W					19	34	10	6									69
							-												
0	wner o	f Land -		AME: ESS:				sland,	KS 67	7647									
				NE	=1/4			NV	N1/4			SV	N1/4			SE	1/4		TOTA
ec.	Twp.	Range	NE1/4	NW1/4	SW1/4	SE1/4	NE ¹ /4			SE1/4	NE ¹ /4	NW1/4	SW1/4	SE1/4	NE ¹ /4	NW1/4	SW1/4	SE1/4	ACRE
			INL/4	1444/4	500/4	OL/4	INE/4	1999/4	544/4	JE/4	INL/4	3	544/4	SE/4	INL/4	1444/4	50074	JE/4	2
4	25	20W			-							3					-		3
																			_
		ed: If th f Land -	NA	AME:	NTN, I	LP.						d that	the pla	ice of	use be	chang	ged to:		
		f Land -	NA	AME: ESS:	NTN, I 1304 V	LP.		ong Isl	and, K	, it is pr S 676				ice of	use be				
		f Land -		ME: ESS:	NTN, I 1304 V E¼	LP. V Fox	Rd Lo	ong Isla NV	and, K	<u>S 676</u>	47	SV	V1/4			SE	=1/4		
0		f Land -	NA	AME: ESS:	NTN, I 1304 V E¼	LP.		ong Isla NV	and, K N¼ SW¼	S 676		SV		se%	use be		=1/4	SE¼	TOTA
0	wner o Twp.	f Land -		ME: ESS:	NTN, I 1304 V E¼	LP. V Fox	Rd Lo	ong Isla NV	and, K N ¹ / ₄ SW ¹ / ₄ Lot 1	S 676	47	SV	V1/4			SE	=1/4		ACRE
0	wner o	f Land -		ME: ESS:	NTN, I 1304 V E¼	LP. V Fox	Rd Lo	ong Isla NV	and, K N¼ SW¼	S 676	47	SV	V1/4			SE	=1/4		
0	wner o Twp.	f Land -		ME: ESS:	NTN, I 1304 V E¼	LP. V Fox	Rd Lo	ong Isla NV	and, K N ¹ / ₄ SW ¹ / ₄ Lot 1	S 676	47	SV	V1/4			SE	=1/4		ACRE
0	wner o Twp.	f Land -		ME: ESS:	NTN, I 1304 V E¼	LP. V Fox	Rd Lo	ong Isla NV	and, K N ¹ / ₄ SW ¹ / ₄ Lot 1	S 676	47	SV	V1/4			SE	=1/4		ACRE
01 ec. 4	Twp.	f Land - , Range 20W	NE%	AME: ESS: NW1/4	NTN, I 1304 V 5W% SW%	LP. V Fox SE%	Rd Lo	NW1/4	and, K N ¹ / ₄ SW ¹ / ₄ Lot 1 22	S 676	47	SV	V1/4			SE	=1/4		ACRE
01 ec. 4	Twp.	f Land - , Range 20W	NE%	AME: ESS: NW1/4	NTN, I 1304 V 5W% SW%	LP. V Fox SE%	Rd Lo	NW1/4	and, K N ¹ / ₄ SW ¹ / ₄ Lot 1 22	S 676	47	SV	V1/4			SE	=1/4		ACRE
0 ec. 4	Twp.	f Land - , Range 20W	NE%	AME: ESS: NW1/4 NW1/4	NTN, I 1304 V 5% SW% N. Ter PO Bo	LP. V Fox SE%	Rd Lo	NW 151	and, K N ¹ /4 SW ¹ /4 Lot 1 22 KS 67	S 676	47	SV NW%	V% SW%			SE NW%	5% SW%		27
01 6ec. 4	Twp. 2S wner o	f Land -		AME: ESS: NW% AME: ESS:	NTN, I 1304 V 5% SW% N. Ter PO Bo	LP. V Fox SE ¹ / ₄	Rd Lo	NW %	and, K %% SW% Lot 1 22 KS 67 %%	S 676	47 NE¼	SV NW%	V% SW%	SE¼	NE¼	SE NW% SE	5W%	SE%	ACRE 27 TOTA
0 ¹ eec. ec.	Twp. 2S wner o Twp.	f Land - / Range 20W f Land - /	NE%	AME: ESS: NW1/4 NW1/4	NTN, I 1304 V 5% SW% N. Ter PO Bo	LP. V Fox SE%	Rd Lo	NW %	and, K %% SW% Lot 1 22 KS 67 %%	S 676	47 NE¼	SV NW%	V% SW% V% SW%	SE¼		SE NW%	5% SW%		ACRE 27 TOTA ACRE
0 ¹ eec. ec.	Twp. 2S wner o	f Land -		AME: ESS: NW% AME: ESS:	NTN, I 1304 V 5% SW% N. Ter PO Bo	LP. V Fox SE ¹ / ₄	Rd Lo	NW%	and, K % SW% Lot 1 22 KS 67 % SW%	S 676	47 NE¼	SV NW%	V% SW%	SE¼	NE¼	SE NW% SE	5W%	SE%	ACRE 27 TOTA
0 ec. 4 ec. 33	wner o Twp. 2S wner o Twp. 1S	f Land - / Range 20W f Land - /		AME: ESS: NW% AME: ESS:	NTN, I 1304 V 5% SW% N. Ter PO Bo	LP. V Fox SE ¹ / ₄	Rd Lo	NW1/4	and, K % SW% Lot 1 22 KS 67 % SW%	S 676	47 NE¼	SV NW%	V% SW% V% SW%	SE¼	NE¼	SE NW% SE	5W%	SE%	ACRE 27 TOTA ACRE
0 ¹ ec. 4 0 ¹ ec. 33	Twp. 2S wner o Twp.	f Land - / Range 20W f Land - / Range 20W		AME: ESS: NW% AME: ESS:	NTN, I 1304 V 5% SW% N. Ter PO Bo	LP. V Fox SE ¹ / ₄	Rd Lo	NW1/4 NW1/4 Sland, NV1/4 Lot 2	and, K % SW% Lot 1 22 KS 67 % SW% Lot 1 Lot 1	S 676	47 NE¼	SV NW%	V% SW% V% SW%	SE¼	NE¼	SE NW% SE	5W%	SE%	ACRE 27 TOTA ACRE 67
01 6ec. 33 4	wner o Twp. 2S wner o Twp. 1S 2S	f Land - / 20W f Land - / Range 20W 20W	NE%	AME: ESS: NW1/4 AME: ESS: NW1/4	NTN, I 1304 V 5% SW% N. Ter PO Bo	LP. V Fox SE¼	Rd Lo NE%	NW1/4 NW1/4 Sland, NV1/4 Lot 2	and, K % SW% Lot 1 22 KS 67 % SW% Lot 1 Lot 1	S 676	47 NE¼	SV NW%	V% SW% V% SW%	SE¼	NE¼	SE NW% SE	5W%	SE%	ACRE 27 TOTA ACRE 67
01 6ec. 33 4	wner o Twp. 2S wner o Twp. 1S 2S	f Land - / 20W f Land - / 20W 20W 20W	NA ADDRI	AME: ESS: NW1/4 AME: ESS: NW1/4	NTN, I 1304 V 5% SW% N. Ter PO Bo 5% SW% SW%	LP. V Fox SE ¹ / ₄	Rd Lo NE ¹ / ₄ Son ong Is Lot 2 19 s Inc.	NW1/4 NW1/4 sland, NW1/4 Lot 2 34	and, K % SW% Lot 1 22 KS 67 % Lot 1 10 Lot 1 10	S 676	47 NE¼ NE¼ 31	SV NW1/4 SV NW1/4 26	V% SW% V% SW%	SE¼	NE¼	SE NW% SE	5W%	SE%	ACRE 27 TOTA ACRE 67
01 6ec. 33 4	wner o Twp. 2S wner o Twp. 1S 2S	f Land - / 20W f Land - / 20W 20W 20W	NA ADDRI	AME: ESS: NW1/4 AME: ESS: NW1/4	NTN, I 1304 V 5% SW% N. Ter PO Bo 5% SW% SW%	LP. V Fox SE ¹ / ₄	Rd Lo NE ¹ / ₄ Son ong Is Lot 2 19 s Inc.	NW1/4 NW1/4 sland, NW1/4 Lot 2 34	and, K % SW% Lot 1 22 KS 67 % Lot 1 10 Lot 1 10	S 676	47 NE¼ NE¼ 31	SV NW1/4 SV NW1/4 26	V% SW% V% SW%	SE¼	NE¼	SE NW% SE	5W%	SE%	ACRE 27 TOTA ACRE 67
01 ec. 4 01 ec. 333 4	wner o Twp. 2S wner o Twp. 1S 2S	f Land - / 20W f Land - / 20W 20W 20W	NA ADDRI	AME: ESS: NW1/4 AME: ESS: NW1/4 AME: ESS:	NTN, I 1304 V 5% SW% N. Ter PO Bo 5% SW% SW% SW% Nelsor 1361 V	LP. V Fox SE ¹ / ₄	Rd Lo NE ¹ / ₄ Son ong Is Lot 2 19 s Inc.	sland, NW1/4 sland, NW1/4 Lot 2 34	and, K % SW% Lot 1 22 KS 67 % Lot 1 10 Lot 1 10 IIIIand	S 676	47 NE¼ NE¼ 31	SV NW%	V% SW% V% SW% 7	SE¼	NE¼	SE NW¼	5% SW% 5% 5%	SE%	ACRE 27 TOTA ACRE 67 69
0 eec. 4 0 eec. 333 4 0	wner o Twp. 2S wner o Twp. 1S 2S wner o	f Land -		AME: ESS: NW% AME: ESS: NE NW%	NTN, I 1304 V 5% SW% N. Ter PO Bo 5% SW% SW% SW% SW%	LP. V Fox SE ¹ /4	Rd Lo NE ¹ /4	NW1/4 NW1/4 Sland, NVV/4 Lot 2 34 Lot 2 34	and, K % SW% Lot 1 22 KS 67 % Lot 1 10 Lot 1 10 IIIIIIIIIIIIIIIIIIIIIIIIIIIIIIIIII	S 676	47 NE¼ NE¼ 31 67647	SV NW1/4 SV NW1/4 26	V% SW% SW% 7 7	SE¼	NE¼	SE NW¼	5% SW1/4 SW1/4 SW1/4	SE%	ACRE 27 TOTA ACRE 67
0 <u>Sec.</u> <u>33</u> <u>4</u>	wner o Twp. 2S wner o Twp. 1S 2S	f Land - / 20W f Land - / 20W 20W 20W		AME: ESS: NW1/4 AME: ESS: NW1/4 AME: ESS:	NTN, I 1304 V 5% SW% N. Ter PO Bo 5% SW% SW% SW% SW%	LP. V Fox SE ¹ / ₄	Rd Lo NE ¹ / ₄ Son ong Is Lot 2 19 s Inc.	NW1/4 NW1/4 Sland, NVV/4 Lot 2 34 Lot 2 34	and, K % SW% Lot 1 22 KS 67 % Lot 1 10 Lot 1 10 IIIIIIIIIIIIIIIIIIIIIIIIIIIIIIIIII	S 676	47 NE¼ NE¼ 31	SV NW1/4 SV NW1/4 26	V% SW% SW% 7 SW% 7	SE¼	NE¼	SE NW¼	5% SW1/4 SW1/4 SW1/4 SW1/4	SE%	ACRE 27 TOTA ACRE 67 69 TOTA



Application to Change the Place of Use For Water Right File No. 8203

Authorized Place of Use

Proposed Place of Use

The names and addresses of the landowners 1/2 mile downstream and upstream from my property lines are shown

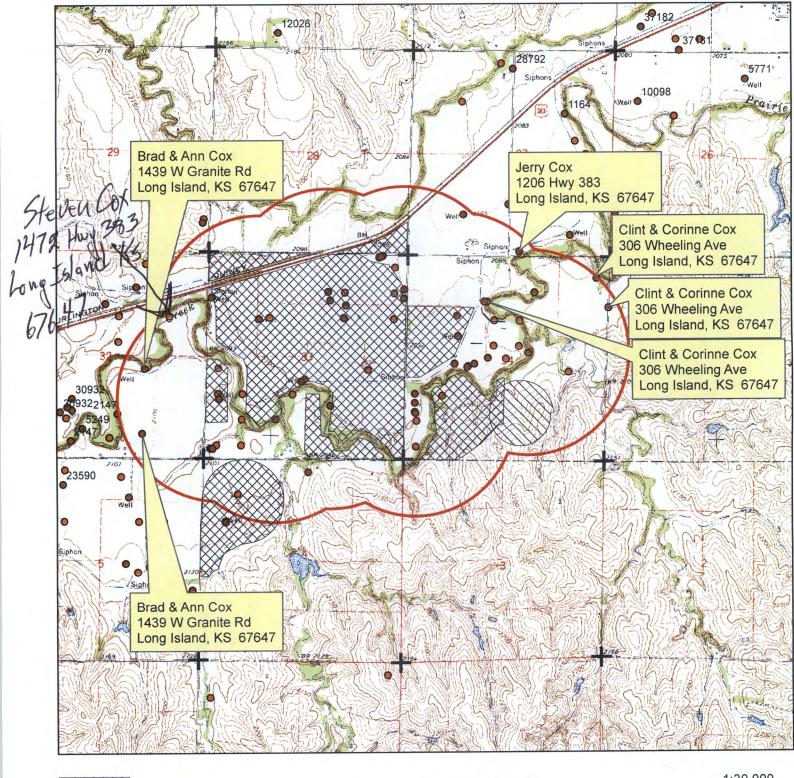
RECEIVED

W E

OCT 27 2016

Stockton Field Office Division of Water Resources 1:24,000

Application to Change the Place of Use For Water Right File Nos. PL16, PL17.D2, 219, 1970, 3130, 4005, 4304, 7947, 8203, 26865, 27754, 30902, 31484, 35648



Authorized Place of Use	Permitted Wells
Authonized Flace of Ose	Completed wells (Domestic or otherwise)
Broposed Place OUse	10-24-2016

The names and addresses of the well owners 1/2 mile within the water rights proposed to be changed are shown.

1:30,000



OCT 27 2016

Stockton Field Office Division of Water Resources